Bolton Zoning Board of Appeals Regular Meeting Minutes March 12, 2024 7:00 p.m. Bolton Town Hall, 222 Bolton Center Road In-Person Meeting and Virtual Utilizing Zoom

Members Present: Chairman Morris Silverstein, William Pike, Jonathan Treat and Alternates Tom Lyon (seated for Josh Machnik) and Mary Terhune (seated for Anne Decker)

Regular Meeting

- 1. Call to Order: Chairman Morris Silverstein called the meeting to order at 7:03 p.m.
- **2. Public Comment:** No public comment

3. Public Hearing

#ZBA-24-1: Alex O'Neil - 366 West St. - 15 ft. side yard variance to allow for an addition to the existing garage

Alex O'Neil spoke on his behalf. Caitlin O'Neil attended the meeting via Zoom. The O'Neil's are proposing a garage addition to be built onto the south side of the existing garage. They are seeking a 15 ft. side yard variance due to the topography of the lot, lot configuration, location of the well and septic system and the location of existing structures on the lot. Landmark Surveys produced a site plan. The abutting neighbors have not indicated a problem with the building of the new structure.

W. Pike asked that based on the hardship, if the new garage could be put behind the pool area. Mr. O'Neil noted that that area is very wet and would not be esthetic to abutting neighbors. Running electricity to that area would be problematic and it would not allow for a new leach field if that ever became necessary.

Carol Drown, a neighbor to the south side expressed her concerns. She felt that she would be losing the footage that she would need to develop her property and to put in a road for access. She believes that there is currently an easement between the two properties. Discussion ensued and Ms. Drown indicated that she would double check the usual variance requirements with the Town Engineer. The Board members reassured her that there would be no impact to her property.

W. Pike noted that more investigation should be done based on the concerns of the Ms. Drown.

Mr. O'Neil read his hardship statement based on a request by J. Treat.

M. Terhune had questions about the survey which W. Pike was able to explain to her. She also asked where the garage doors would be. It will be one 14-ft. door for access. Mr. O'Neil is planning to store an RV in the proposed structure. She asked if they considered having the

structure freestanding as opposed to having it attached to the existing structure. Mr. O'Neil felt that having it attached to the current structure would have the least impact to the neighbors and the view from the existing structure.

- T. Lyon asked about the height of the new structure. Mr. O'Neil stated that the new garage will be about 10 ft. higher than the existing structure.
- J. Treat asked about removing part of the existing structure and rebuilding. Mr. O'Neil stated that it would be difficult due to the structural nature of the existing building. J. Treat asked M. Silverstein if part of the responsibility of the Board is to not expand variances to conformity. M. Silverstein noted that discretion is also part of the responsibility of the Board.

Mr. O'Neil noted that he understands the rules but he feels that there is room for latitude to be given if there is no direct impact to the abutting neighbors.

Joseph Jazwicz, 7 Lucks Way, stated that he has no objection to the proposed variance.

J. Treat read from Page 60 in the Zoning Board of Appeals manual. He feels that there is something about that its particularly judicious. Mr. O'Neil stated that he did not create an additional hardship.

Robert Cindric, 2 Deer Run, spoke about the hardship. The hardships are preexisting and were inherited. He feels that the O'Neil's are trying to build on to the house in the best and most equitable way possible. J. Treat responded that the setback exists to protect the neighbor. The minute that is infringed upon, that neighbor would be losing the benefit of the setback latitude.

Joe Sandberg, 370 West Street, stated that he has no objection to the proposed variance.

Carol Drown would like to have more time to review the documents.

- T. Lyon asked if Ms. Drown can provide proof of the easement between the two properties.
- J. Treat read from a letter that Mr. O'Neil sent out in February to abutting neighbors to explain his project. J. Treat feels that was an invitation for anyone to get more information.
- M. Silverstein closed the Public Hearing.
- J. Treat asked M. Silverstein what his feeling was. M. Silverstein asked the members to look at pages 689 and 690 in the CT General Statutes. He asked the Board members how they feel about the points noted on those pages.
- T. Lyon feels that it is called a variance for a reason.
- M. Terhune felt that if the abutting neighbor feels that she doesn't have enough information that is a concern and should be a consideration.

- W. Pike noted that whenever a neighbor has a question or a concern, historically a decision is not made until they are informed. He would like to table the decision without any prejudice.
- J. Treat asked –facing the house from the street, could an emergency vehicle gain access to the left of the house. Mr. O'Neil noted that there is access.
- M. Silverstein noted that it would be incumbent on the neighbor to provide her documentation for the next meeting.
- M. Terhune feels that it is necessary to give the neighbor time to gather information before the next meeting.

Joe Sandberg asked if a special meeting could be called. M. Silverstein stated that it wouldn't be practical.

- M. Silverstein stated that the decision will be postponed until the April meeting.
- J. Treat believes that it would be prudent to have the utility company write a letter of blessing for the safety of the community, maintenance reasons, etc. based on the electrical pole being so close to the proposed new structure.

4. Approval of Minutes:

December 12, 2023

M. Terhune made a motion to accept the minutes as presented. T. Lyon seconded. The motion passed unanimously 5:0:0.

5. Other: None

6. Adjournment

J. Treat made a motion to adjourn at 8:12 p.m. M. Terhune seconded. The motion passed unanimously 5:0:0.

Respectfully submitted,

Leslie J. Brand

Leslie J. Brand

Please see minutes of subsequent meetings for corrections to these minutes and any corrections hereto.

RE: 366 west st > Inbox ×



← aleroy@eastcenterlaw.com

to me 🕶

Good Morning Alex:

The title search came in this morning. Atty Blackwell has reviewed the title search and there is no easement on this property.

Please bring in a check payable to Titlespan, LLC in the amount of \$238.00 so that we can pay the title searcher.

Thank you.

Arlene B. LeRoy□□ Paralegal Blackwell & Spadaccini, LLC 158 East Center Street Manchester, CT 06040 Phone (860) 432-0676 Fax (860) 432-2926

https://vpc3uploadedfiles.blob.core.windows.net/vpc3-files/boltonct/attorney_correspondence_Thu_Apr_4_2024_15-53-06.PNG?sp=r&sv=2017-11-09... 1/1

Titlespan, LLC 289 Geraldine Drive Coventry, CT 06238 860.543.1331 titlespan@sbcglobal.net

March 21, 2024

David H. Blackwell, Esquire Blackwell & Spadaccini, LLC 158 East Center Street Manchester, CT 06040

Re: 370 West Street, Bolton

2024-157

Fee:

\$ 175.00

Costs:

\$ 63.00

TOTAL DUE

\$ 238.00

TITLESPAN, LLC

TITLE SEARCH SUMMARY

Property Location:

370 West Street, Bolton, Connecticut

Owner:

Carol A. Dove and Betty J. Dove

Searched From:

October 7, 1961

Searched To:

March 19, 2024

NOTICE: This search was performed within the dates reflected above. Searcher makes no representations to any defects, liens, encumbrances, adverse claims or other matters created, existing or arising prior to October 7, 1961.

Encumbrances:

- 1. Life use reserved to Oscar S. Anderson in a Quit Claim Deed dated August 10, 1978 and recorded August 11, 1978 in Book/Volume 51 at Page 105.
- 2. Special Permit dated May 21, 1996 and recorded June 14, 1996 in Book/Volume 87 at Page 1115.
- 3. Certificate of Merger dated August 23, 1996 and recorded September 6, 1996 in Book/Volume 88 at Page 697.
- 4. Assessor's Certificate recorded February 11, 1997 in Book/Volume 89 at Page 703.
- 5. Mortgage Deed in the original principal amount of \$93,000.00 from Carol A. Drown to Washington Mutual Bank, FA dated August 12, 2003 and recorded August 18, 2003 in Book/Volume 118 at Page 78; assigned to Wells Fargo Bank, NA by Assignment dated February 27, 2007 and recorded March 8, 2007 in Book/Volume 135 at Page 1190; assigned to Nationstar Mortgage LLC by Assignment dated December 26, 2023 and recorded December 27, 2023 in Book/Volume 193 at Page 924.
- 6. Judgment Lien dated June 4, 2009 and recorded June 8, 2009 in Book/Volume 143 at Page 1170.

General Information:

Tax Information: See attached tax bill. 1.

THIS TITLE REPORT, INCLUDING ANY NOTES ATTACHED HERETO, IS INTENDED FOR THE EXCLUSIVE USE OF: David H. Blackwell, Esquire AND CANNOT BE USED OR RELIED UPON BY ANY OTHER PARTY WITHOUT THE EXPRESS WRITTEN CONSENT OF TITLESPAN, LLC.

		GRANTORS OSCAN L. ANDLESON
VOL 35 P	' ^{AGE} 412	
NATURE	DATE 1017161	GRANTEES
000	WIT.&ACK. // V	Oscars. P. Anderson
Sign .		Oscar L. Anderson
(3)	REC. 10/1/61	Came 2.5 " cancer
DESCRIPTION	75 ACH-	
	west by h	inhumu
	was by in	J'many

SUBJECT TO

REMARKS

4141 AID

	,	31713171				
VOL/PAGE	GRANTEE	INSTRUMENT DATE	DATE RECORDED	INTSTRUMENT TYPE	DATE OF RELEASE	VOL/PAGE OF RELEASE
531685	Alkancase	8/3/19	8/10/19	NO	d. 12/31/80 r. 1/30/81 d. 8/16/82	54/265
59/685 55/430	Alrancaoa T	813179.	8/10/19	7	r. 8/16/82	55/641
					d. r.	,
					d. r.	
			,		d. r.	The state of the s
	ATTACAN BY BANKS TO AND THE STATE OF THE STA				d. r.	
					d. r.	
					d. r.	Annual Live Are San Ed organize Annual - organize - organize - organize - organize - organize - organize -
					d. r.	
					d. r.	
					d.	
					r.	
			1 1 1 1 1 1 1 1 1 1 1 1 1 1 1 1 1 1 1 1		r.	
					r. d.	
					r. d.	
					r. d.	
					r.	

,					GRANTORS Estate of Oscar L. Anderson
VOLUME	3 8	PAGE	530		
NATURE			DATED	815/65	GRANTEES
Probad	Celt		WIT. & A	1CK. — 816/65	Oscar S. P. Anderson
DESCRIPTIO	N		000	199/66/	

Ne: 35/412

SUBJECT TO:

		GRANTORS OSCAR S. Anderson
VOL. 51 P.	AGE 103	
NATURE	DATE 8/10/78	GRANTEES
00	WIT.&ACK. ///	Betty G. Dove
	REC. 811178	
DESCRIPTION	600×384,20×3 Anderson Acres	585.67 x366 3, 2/10/69 Rw.6/6/75
SUBJECT TO		

........

REMARKS

VOL/PAGE	GRANTEE	INSTRUMENT DATE	DATE RECORDED	INTSTRUMENT TYPE	DATE OF RELEASE	VOL/PAGE OF RELEASE
76/694	PB	3/9/92	3/11/90	Juen	d.12 7 .04 r. 2 22 .95 d.	84/682
,0,00	10					
					r. d.	
					r.	
					d.	
	varieties and the second				r.	
				<u> </u>	d.	
	•				r.	
					d.	
					r.	
					d.	
					r.	
					d. r.	
					d.	
					r.	
				The last of the la	d,	
					r.	
	and the state of t				d.	
					r.	
		and the second of the second o	was how you have to do not have the	and the second s	d.	
					Γ.	
	ommaninar monamani kaninal fil na rina amma mamma na m		3	The second of th	d.	
					r.	
					d. r.	
					d.	
					0. T.	425
					d.	
					Г.	

To all People to Moon these Presents shall done. Greeting

HITETH Me, That I, OSCAR S. ANDERSON, of the Town of Bolton,

County of Tolland and State of Connecticut

herein designated as the Releasor,

for the consideration of ONE DOLLAR (\$1.00) and other valuable considerations less than \$100.00; received to Releasor's full satisfaction from BETTY J. DOVE, of the Town of Bolton, County

of Tolland and State of Connecticut, also sometimes known as Betty Hills

herein designated as the Releases,

does by these presents remise, release and forever Quit-Claim unto the said Releasee and to the Releasee's heirs, successors and assigns forever, all the right, title, interest, claim and demand whatsoever as the said Releasor has or ought to have in or to a cortain piece or parcel of land situated in the Town of Bolton, County of Tolland and State of Connecticut known as 370 West

NORTHERLY

by land now or formerly of Wesley E. Vancour, Six

Hundred Feet (600');

Street, and being bounded and described as follows; to wit:

EASTERLY

by land of the grantor herein, Three Hundred Eighty-four

and Twenty One-Hundredths Foet (384,20');

SOUTHERLY

by land now or formerly of the grantor herein, Five Hundred Eighty-five and Sixty-seven One-Hundredths Feet (585.67)/

and

WESTERLY

by Connecticut Route 85, also known as said West Street,

Three Hundred Sixty-six Feet (366').

Said premises are more particularly shown on a map entitled: "Anderson Acres Property Mapped For Oscar Anderson Conn. Route 85 - Bolton, Conn. Scale 1" - 200' Feb. 17, 1969 Griswold Engineering, Inc. Rev. 6/6/75" and containing 5.2 acres as shown on said map.

NO CONVEYANCE TAX COLLEGES

TOWN CLEAN OF BOLTON

Go Have and to Hold the premises hereby remised, released and quit-claimed with all the appurtenances unto the said Releasee and to the Releasee's heirs, successors and assigns forever, so that neither the Releasor nor the Releasor's heirs, successors or assigns nor any other person claiming under or through the Releasor shall hereafter have any claim, right or title in or to the premises or any part thereof, but therefrom the Releasor and they are by these presents, forever barred and excluded,

In Militures Milierest, the Releasor has signed and sealed this instrument, or if a corporation, it has caused these presents to be signed by its corporate officers and its corporate seal to be hereto affixed this 10 2 day of Sydnex August 10 78

Bigneb, Bealeb and Delivered in the presence of or Allested bp

State of Connecticut County of TOLIAND

August 10 Bolton, Empe

The foregoing instrument was acknowledged before me this

day of xxxxxxxx August

78 , by Oscar S. Anderson

Commissioner of the Superior Court

			GRANTORS
			Betty J. Dove
VOLUME	51	page /05	
NATURE		DATED SICINS	GRANTEES
	000	WIT. & ACK.	Oscar S. Anderson
		REC. SIMIN &	life use only
DESCRIPT	ION	600 x 384.20 x	<i>f</i> ()
		Anduson Acre	s, 2/17/62 Rev. 6/6/75

SUBJECT TO:

VOLUME

51

105

To all People to Moon these Presents shall Come. Greeting

of the Town of Bolton, County of Tolland and State of herein designated as the Releasor, for the consideration of ONE DOLLAR (\$1.00) and other valuable considerations less than \$100.00; received to Releasor's full satisfaction from OSCAR S. ANDERSON, of the Town of Bolton,

County of Tolland and State of Connecticut

for 11to only does by these presents remise, release and forever Quit-Claim unto the said Releases and to the Releases's heirs, successors and assigns forever, all the right, title, interest, claim and demand whatsoever as the said Releasor has or ought to have in or to a certain place or parcel of land situated in the

Town of Bolton, County of Tolland and State of Connecticut known as 370 West Street, and being bounded and described as follows, to wit:

NORTHERLY

by land now or formerly of Wesley E. Vancour, Six

Hundred Feet (600');

CASTERLY

by land now or formerly of Oscar S. Anderson, Three Hundred Eighty-four and Twenty One-Hundredths Fest

(384.20');

SOUTHERLY

by land now or formerly of Oscar S. Anderson, Five Hundred Eighty-five and Sixty-seven One-Hundredths

feet (585.67'); and

WESTERLY

by Connecticut Route 85, also known as said West Street, Three Hundred Sixty-six Feet (366').

Said premises are more particularly shown on a map entitled: "Anderson Acres Property Mapped for Oscar Anderson Conn. Route 85 - Bolton, Conn. Scale 1" = 200' Feb. 17, 1969 Griswold Engineering, Inc. Rev. 6/6/75" and containing 5.2 acres as shown on said map.

In consideration of the above the Releasee herein assumes and agrees to pay all real property taxes which are charged or assessed against said property.

Jetherine J. deiner

Дать Яфинистичную пользорий профессору на профессору на жизарим жироспред прогласного располистем жизоросского постолого по проглам жизоросского по проглам жизоросско

In all references here in to any parties, persons, entities or corporations the use of any particular gender or the plurat or singular number is intended to include the appropriate gender or number as the test of the within instrument may require.

In Militacsa Milerrof, the Releasor has signed and realed this instrument, or if a corporation, it has caused these presents to be signed by its corporate officers and its corporate seal to be hereto affixed this 10th day of August

Bigned, Bealed and Delivered in the presence of or Attenteb up

Mattlew D. Allen Amario	Bully J. Dove, a/k/a Betty Hills
มหางทางการกำรงการการการการการการการการการการการการการก	Сипропольного положения при

State of Connecticut County of POLLAND

Bolton, August 10,

The foregoing instrument was acknowledged before me this

day of August

19 78 , 69 Betty J. Dove, a/k/a Betty Hills

AUG 11 1978

CATHERINE IL LEINER

Commissioner of the Superior Court

^{VOL.} 53	PAGE 742	OSCAR 5. Anduson ala OSCAR 5. P. Anderson
NATURE	DATE 6/30/80	GRANTEES
OCO	WIT.&ACK.	Bety J. Dove
	rec. 7/3/80	

DESCRIPTION 1450x 925 x 410x 925 x 1210 x 1265.78 x 453,57 x 62 x 585,67 x 584,20

SUBTECT TO

REMARKS remaining portioned 35/412

	•		U	•		
VOL/PAGE	GRANTEE	INSTRUMENT DATE	DATE RECORDED	INTSTRUMENT TYPE	DATE OF RELEASE	VOL/PAGE OF RELEASE
54/266	RAM Invest COYD	1/29/81	1/30/81	MD	1.7/9/83 1.7/9/83	55/507
55/508	rinvestcorp.	6129182	018182	MO	d.unreleased T. marketabl	but Ltile
15/185	T	6/20/91	6/88/91	兀	d. 6/2/92	77/212
75/186	7	6/27/91	6/28/91	7	d. 6/30/92 r. 6/30/92	111449
11/464	7	6/20/02	6/30/92	7	r. 6/3/94	83/181
80/169	Ť	6/00/93	422193	7.	d. 69194	83/182
84169	T	6100193	6100193	71_	d. 1/10/95	841451
83/272	T	6/10/94	6113194	T.	^{d.} 6/27/95	85/280
83213	7	6110194	6113194	R	r. 1/10/95	841450
90/7.95	7	spopen	6/25/97	R	d. 4/30/98	93/296
					d. r.	
			. , ,		d. r.	
			:		d. r.	
		-			d. r.	
					d. r.	
			,		d. r.	

VOLUME 53

QUIT-CLAIM DEED

D136



Circustand Logal Blank Bernton, inn. Elizettere, Laupertical

Know All Men by These Presents

THAT, I, OSCAR S. ANDERSON also known as OSCAR S. P. ANDERSON, presently of the Town of Bolton, County of Tolland and State of Connecticut,

for divers good causes and considerations thereunto moving, especially for ONE (\$1.00) DOLLAR and other valuable considerations less than \$100.00,

received to my full satisfaction of BETTY J. DOVE, presently of the Town of Bolton, County of Tolland and State of Connecticut,

have remised, released, and forever quit-claimed, and do by these presents, for myself and heirs, justly and absolutely remise, release, and forever

QUIT-CLAIM unto the said BETTY J. DOVE, her

heirs and assigns forever, all such right and title as 1, the said OSCAR S. ANDERSON also known as OSCAR S. P. ANDERSON.

bave or ought to have in or to a certain place or parcel of land situated in the Town of Bolton, County of Tolland and State of Connecticut, bounded and described as follows:

NORTHERLY by land now or formerly of Fred Luck, Fourteen Hundred Fifty (1450) feet, more or less;

EASTERLY by land now or formerly of one Chase, Nine Hundred Twenty-

five (925) feet, more or less;

SOUTHERLY by other land now or formerly of said Chase, Four Hundred

Ten (410) feet, more or less; again

EASTERLY by land now or formerly of said Chase, Nine Hundred Twenty-

five (925) feet, more or less; again

SOUTHERLY by the Bolton/Hebron Town Line, being land now or formerly

known as "Forest Hill Development", Twelve Hundred Ten

(1210) feet, more or less;

WESTERLY by land now or formerly of Gay City State Park and land now or formerly of Robert Peterson, in part by each, in all,

Twelve Hundred Sixty-five and 78/100 (1265,78) feet, more

or less; again

SOUTHERLY by land now or formerly of said Peterson, Four Hundred Fifty-

three and 57/100 (453.57) feet; again

WESTERLY by Connecticut Highway Route 85, Sixty-two (62) feet, more

or less; again

NORTHERLY by land now or formerly of Oscar S. Anderson, Five Hundred

Eighty-five and 67/100 (585,67) feet; again

WESTERLY by land of said Anderson and land now or formerly of one

Vancour, in part by each, in all, Five Hundred Eighty-four

and 20/100 (584.20) feet.

Said premises consist of all of the remaining portion of the same land described in a Quit-Claim Deed dated 10/7/61, and recorded in the Bolton Land Records in Volume 35, at Page 412.

IND CONVEYANCE THE COLLECTES

		anit	TOWN CLERK	W. One	The s			
To Have a	ind to Ho	d, the pres	nises unto	her,		the sak	g Bett	ry J.
•	and to	her	heirs and	assigna, to	the only u	ise and beh	oof of the	bias c
heirs and assign					t	he said OS	DAR 8'. 1	indersoi
nor any persor or demand any them shall by t	right or	title to th	te premises	or any p	art thereof	hall or will but they	hereafte and ever	r claim yone of
in witness	WHERE	OF, 1,			•			
have hercunto Signed and Deliver			d this 3	<mark>ለ</mark> ጎ	day of	JUKE,	19 80.	
Charles E.	Lalls		***************************************	ÖäÖ	ar B. And	erson	Cas	老老
Paul R. Ma	rte			*****	musuujusia	***************************************	************	,
	************		***********			******************************		***********
STATE OF COUNTY OF	ONNECT TOLIANI	cur, }	ss. Vernon		Ju	4E 30,	1980	
Personally	Appeared	, OSCAI	RS, ANDE	ale KOB	o known a	s OSCAR'S	. P. AN	DERSON,
Signer(s) of the free act and dec	foregoing	Instrume						
					www.xxxxx кимхих R. Marte	ires / Commissi	oner of Super	ior Cauel
STATE OF COUNTY OF	ONNECT	icur.	68.				19	
Personally	Appeared		as aforts	eald Sian	er of the	foregoing 1	'oshtessens.	han de
acknowledged t			act and de	free act	and deed	as such		•
Grantees' Addre.						Peace / Committel		
370 Wie				•	·*···· * *****************************	Tanender		
Boritan	, 12. year 1. 1. 1.	# 34.,,,,,,,,,,,,,,,,,,,,,,,,,,,,,,,,,,,,		•				
-						JUL 3 1 THERIVE K. JEH JOWN GLERK	980 Ax //9 er	IIP.M.

		GRANTORS
		Bety J. Due
		9
VOLUME 87 PAGE	1115	
NATURE	DATED, SALL YA	GRANTEES
·	Spride	
Special	WIT. & ACK. —	
Pernut	REC. 614196	10111
DESCRIPTION		

"Dove, 02/26 Rev. 5/2/26" (map not-found)

SUBJECT TO:

VOLUME 87

BOLTON PLANNING AND ZONING COMMISSION

SPECIAL PERMIT FOR THE COMMERCIAL STABLING OF HORSES **370 WEST STREET**

The Bolton Planning and Zoning Commission at its May 15, 1996 meeting granted a Special Permit to, Norman J, Dove, Jr. for the commercial stabling of horses at 370 West Street which is owned by Betty J. Dove in accordance with Section 6A 10 of the Zoning Regulations, subject to the following conditions:

- 1. The site shall comply with the "Site Development Plan, Prepared for Norman J. Dove, Country Crossing Stables, West Street Conn. Rte 85, Bolton Connecticut" dated 02/96, last revised 05/09/96 and prepared by Messier & Associates, Inc.
- 2. The property at 370 West Street and the adjacent property owned by Betty J. Dove shall be combined into one parcel so that the proposed building location complies with the Zoning Regulations. The appropriate legal document combining the properties shall be recorded in the land records at the Town Clerk's office. This Special Permit will not be endorsed by the Planning and Zoning Commission Chairman nor shall it be filed in the Land Records until the two parcels are combined.
- 3. The fencing along the front of the property shall be a rail or board fence at least 5 feet high sufficient for containing horses on the property.
- Four to six foot high pine, spruce or other suitable evergreen trees as approved by the Zoning Enforcement Officer, shall be planted at ten foot spacings along the west side of the proposed barn and along the Vancour and Pelerson property lines beginning at the front fence and proceeding easterly to their back property borners.
- 5. A concrete storage structure shall be constructed and used to contain all animal waste so that there is no contamination of the ground water, no flies from the waste and no odor from the waste detectable at the property line.
- 6. The existing damaged barns shall be completely removed or repaired in accordance with the building
- 7. One new barn shall be constructed for no more than 14 horses with no more than 14 parking spaces.
- No building permit shall be issued for the barn until conditions 2 through 6 of this Special Permit are completed.
- No horses except the applicant's horse that is now on the site may be stabled on the site until a Certificate of Occupancy is issued for the barn by the Building Official.

Bolton Planning & Zoning Commission

Expires 5-21-2001

Name and 1974 to 1980.				GRANTORS
				Betty J. Dove
VOLUME	පි පි	PAGE	697	V
NATURE	C		DATED SIBLIS	GRANTEES
Cert.	OF-		WIT. & ACK VVV	Betty J. Dove
me	nger		REC. 96196	0019.000
DESCRIPTIO	N	'n	10000 511102 d5	3/747

nunger 51/103 \$53/742

SUBJECT TO:

697

CERTIFICATE OF MERGER

I, BETTY J. DOVE, of the Town of Bolton, County of Tolland and State of Connecticut am the owner of two certain pieces or parcels of land located easterly of West Street in the Town of Bolton as more particularly described on Schedule A attached hereto and incorporated herein by reference.

WHEREAS, the Planning and Zoning Commission of the Town of Bolton by its permit dated the 21st day of May, 1996 approved an application for a special use permit for the commercial stabling of horses pursuant to Section 6a.10 of the zoning regulations of the Town of Bolton; and

WHEREAS, as condition number two of said approval, the Planning and Zoning Commission of the Town of Bolton required that the two parcels of land referenced on Schedule A attached hereto, presently in the name of BETTY J. DOVE, be merged for zoning and subdivision purposes; and

NOW THEREFORE, in consideration of the approval by the Bolton Planning and Zoning Commission of the above referenced special permit for the commercial stabling of horses, I, BETTY J. DOVE, as owner of the two certain pieces or parcels of land, referenced as the first and second pieces on Schedule A attached hereto do hereby declare said parcels to be merged into one parcel for all building and building line, zoning and subdivision regulations of the Town of Bolton so that, in the future, said two parcels shall hereinafter be considered one parcel of record.

Dated at South Windsor, Connecticut this 23 day of August, 1996.

Alajold/R dummings

HARTFORD COUNTY

Dated at South Windsor August 23, 1996.

August 23, 1996

Personally appeared before me, the undersigned officer, Betty J. Dove who acknowledged the same to be her free act and deed

Majold R. Cummings

Commissioner of the Superior Court

VOLUME 88

SCHEDULE A

FIRST PIECE:

Town of Bolton, County of Tolland and Shate of Connecticut known as 370 W at Street, and being bour ad and described as follows; to wit:

NORTHERLY

h land now or formerly of Wosley E. Vancour, B. X. 1987 (1977).
Hundred Feet (600');

EASTERLY

by land of the grantor herein, Three Hundred Eighty-four and Twenty One-He ideaths Foot (384,20');

SOUTHERLY

by land now or formerly of the grantor herein, Five Hundred Eighty-five and Sixty-seven One-Hundredths Feet (585.67');

bnd

WESTERLY

by Connecticut Route 85, elso known as said West Street,
Three Hundred Sixty-six Feet (366').

SECOND PIECE:

to a certain piece or parcel of land situated in the Town of Bolton, County of Tolland and State of Connecticut, bounded and described as follows:

NORTHERLY

by land now or formerly of Fred Luck, Fourteen Hundred Fifty (1450) feet, more or less;

EASTERLY

by land now or formerly of one Chase, Nine Hundred Twenty-five (925) feet, more or less;

SOUTHERLY

by other land now or formerly of said Chase, Four Hundred

Ten (410) feet, more or loss; agoin

Easterly

by land now or formerly of said Chase, Nine Hundred Twentyfive (925) feet, more or less; again

SOUTHERLY

by the Bolton/Hebron Town Line, being land now or formerly known as "Forest Hill Development", Twelve Hundred Ten (1210) feet, more c less;

WESTERLY

by land now or formerly of Gay City State Park and land now or formerly of Robert Peterson, in part by each, in all, Twelve Hundred Sixty-five and 78/100 (1265.70) feet, more or less; agein

SOUTHERLY

by land now or formerly of said Peterson, Four Hundred F y-three and 57/100 (453.57) feet; again

WESTERLY

by Connecticut Highway Route 85, Sixty-two (62) feet more or less; again

1 ORTHERLY

by land now or formerly of Oscar B. Anderson, Five Hundred Elighty-five and 67/100 (585.67) feet; again

Westerly

by land of raid A terson and land now or formerly of one Vancour, in part by each, in all, Five Hundred Eighty-four and 20/100 (564.20) feet.

SEP 06 1996

Sugar m. De Pole

iolad

				GRANTORS
				Betty J. Dore
VOLUME 89	PAGE	703		· ·
NATURE		DATED		GRANTEES
Assessor's	<u> </u>	WIT. & A	ACK. —	
CER		REC.	0/11/0	10rin
DESCRIPTION		.00	-1 d	description of the second standard control of the second s

35,00 AC

SUBJECT TO:

Page 1 of 2

January 31, 1997 ASSESSOR'S CERTIFICATE FARM BOLTON, CT 06043

Owner of Record & Address	Property Location	Acquisition or Classification	Explixition D	Acreage	
Anderson , William H. 340 Burnham Street Manchester, CT. 06040	French Road	4/13/95 (A)	4/13/2005	13-32-P32	35.00
Coleman, George & Kathleen 56 Brandy Sireet Bolion, CT. 06043	56 Brandy Street	6/26/74 (A)	6/26/1984	21-3-116	7.00
Cyr, Brent (akn Dodge City, Inc. 284 West Street Bolton, CT. 06043	284 West Street	9/3/93 (A)	9/3/2003	12+20-6-6 12+20-6-4d 12+20-6-40	35.92 25.83 8,73
Dove, Betty J. 370 West Street Bolton, CT. 06043	370 West Street	7/3/80 (A) 10/26/92 (C)	7/3/90 10/26/2002	11-6-2	35.00
Kriedel, James F. 28 Charter Road Weihersfield, CT.	222 Wert Street	5/11/93 (A)	5/11/2003	12+2 0.6-5 c	9.06
Luck, Frederick G, & Karen 344 West Street Bolton, CT. 06043	344 West Street	4/26/89 (A) 3/2/92 (C)	4/26/99 3/2/2002	11-6-3	25.00
McAllister, Carl E. 316 Hartford Road Manchester, CT. 06040	Hebron Road	12/27/77 (A) 1/13/95 (C)	12/27/87 1/13/2005	11- 61 8+18b	78.0 6
Morris, John P. & Olga B. 112 Brandy Street Bolton, CT. 06043	108 Brandy Street	5/11/92(A)	5/11/2002	21-4-18a	1.39

See Certificate of Declassification for KRIEDEL, Vol. 94 Pg. 263 See Certificate of Declassification for (CYR, BRENT) Vol. 100 Pg. 1086 ODGE CITY DODGE CITY 704

VOLUME 89

•				Page 2 of 2		
Payna, William & Natalia 65 Shoddy Mill Road Bolton, CT, 06043	68 Shoddy Mill Road	5/18/87 (A) 10/31/95 (C)	5/18/97 10/31/2005	19-1-51	30,00	
Tedford, Donald F. II, et al P.O.Box 9515 Bolton, CT, 66043	West Street	9/24/92 (C)	9/24/2002	12-35-14a	36.47	
Vitaliano, Rocco & Mary S. & Fusco, Guglielmo & Maria 243 West Street Bolton, CT. 06043	West Street & Lyman Road	9/2/83 (A) 12/14/89 (C)	9/2/93 12/14/99	12-35-31 12-35-48	27,20 .59	

Charles P Damo J

FEB 1 1 1997 A 6: 25 Pm Sum In Soft

VOL. JO PAG	BE 469	GRANTORS BEHY J. DOVE
NATURE SCO	DATE 1/23/98 WIT.&ACK. VV V REC. 2/2/98	GRANTEES Canol A. Orown Betty J. Dove, life use
DESCRIPTION	5/A 51/103 f	53/742

SUBJECT TO

REMARKS

VOL/PAGE	GRANTEE	INSTRUMENT DATE	DATE RECORDED	INTSTRUMENT TYPE	DATE OF RELEASE	VOL/PAGE OF RELEASE
93/11	Guar. Fool. Fin. Corp.	4/6/98	4/13/98	0EM	d. 10/9/63 r. 11/3/03	120/124
23/19	FIN. COPP. FIRSTBANKUS MOITSELY. PUCMOITCOIP. OFAMERICA	416198	4/13/98	A5NIT	r.	
34/1228	Pucmortorp OfAmerica	4/6/98	10/26/98	ASAT	d.	
	'				d. r.	
		1170			d. r.	
					d. r.	
					d. r.	
					d. r.	
					d. r.	
					d. r.	
					d, r.	
					d. r.	
					d. r.	and the same of th
					d. r.	
					d. r.	
					d. r.	

OUIT CLAIM DEED

TO ALL PEOPLE TO WHOM THESE PRESENTS SHALL COME, GREETING:

KNOW YE, THAT, I, BETTY J. DOVE of the Town of Hebron, County of Tolland and State of Connecticut (hereinafter referred to as the "Releasor")

for the consideration of ONE (\$1.00) DOLLAR AND OTHER VALUABLE CONSIDERATION BUT LESS THAN ONE HUNDRED (\$100.00) DOLLARS

received to her full satisfaction of CAROL A. DROWN, of the Town of Bolton, County of Tolland and State of Connecticut (hereinafter referred to as "Releasee")

do remise, release, and forever QUIT-CLAIM unto the said CAROL A. DROWN, her heirs and assigns forever, all the right, title, interest, claim and demand whatsoever as I the said Releasor have or ought to have in or to two certain pieces or parcels of land, with the buildings thereon, located easterly of West Street in the Town of Bolton, known as 370 West Street and acreage to the rear of said 370 West Street as more particularly described in Schedule A attached hereto.

THE RELEASOR HEREIN, BETTY J. DOVE, HEREBY RESERVES A LIFE USE WITH RESPECT TO SAID PREMISES.

TO HAVE AND TO HOLD the premises, with all the appurtenances, unto the said Releasee, her heirs and assigns forever, so that neither I the Releasor nor my heirs nor any other person under me or them shall hereafter have any claim, right or title in or to the premises, or any part thereof, but therefrom I and they are by these presents forever barred and excluded.

IN WITNESS WHEREOF, I have hereunto set my hand and seal this 23rd day of January, 1998.

Signed, Sealed and Delivered

in the Presence of:

STATE OF CONNECTICUT

ss. South Windsor

January 23, 1998

COUNTY OF HARTFORD)

On this the 23rd day of January, 1998, before me, Harold R. Cummings, the undersigned officer, personally appeared BETTY J. DOVE known to me to be the person whose name is subscribed to the within instrument and acknowledged that she executed the same for the purposes therein contained.

IN WITNESS WHEREOF, I have hereunto set my hand.

Ad R. Cummings

Commissioner of the Superior Court

Grantee's Address

370 West Street Bolton, CT 06043

VOL. 92 PAGE 470 SCREDULE A

FIRST PIECE:

Town of Bolton; County of Tolland and State of Collecticut known as 370 Street, and being bounded and described as follows; to wit:

NORTHERLY

by land now or formerly of Wesley E. Vancour, Six

Hundred Feet (600');

EASTERLY .

by land of the grantor herein. Three Hundred Eighty-four

and Twenty One-Hundredths Feet (384,20');

SOUTHERLY

by land now or formerly of the grantor herein, Five Hundred Eighty-five and Sixty-seven One-Hundredths Feet (585.67');

and

WESTERLY

by Connecticut Route 85, also known as said West Street,

Three Hundred Sixty-six Feet (366').

Said premises are more particularly shown on a map entitled: "Anderson Acres Property Mapped For Oscar Anderson Conn. Route 85 - Bolton, Conn. Scale 1" = 200' Feb. 17, 1969 Griswold Engineering, Inc. Rev. 6/6/75" and containing 5.2 acres more or less.

SECOND PIECT:

, a certain piece or parcel of land situated in the Town of Bolton, County of Tolland and State of Connecticut, bounded and described as follows:

NORTHERLY

by land now or formerly of Fred Luck, Fourteen Hundred

Fifty (1450) feet, more or less;

EASTERLY

by land now or formerly of one Chase, Nine Hundred Twenty-

five (925) feet, more or less;

SOUTHERLY

by other land now or formerly of said Chase, Four Hundred

Ten (410) feet, more or less; again

EASTERLY

by land now or formerly of said Chase, Nine Hundred Twenty

five (925) feet, more or less; again

SOUTHERLY

by the Bolton/Hebron Town Line, being land now or formerly known as "Forest Hill Development", Twelve Hundred Ten

(1210) feet, more or less;

WESTERLY

by land now or formerly of Gay City State Park and land now or formerly of Robert Peterson, in part by each, in all, Twelve Hundred Sixty-five and 78/100 (1265.78) feet, more

or less; again

SOUTHERLY

by land now or formerly of said Peterson, Four Hundred Fifty-

WESTERLY

three and 57/100 (453.57) feet; again by Connecticut Highway Route 85, Sixty-two (62) feet, more

or less; again

NORTHERLY

by land now or formerly of Oscar S. Anderson, Five Hundred

Eighty-five and 67/100 (585.67) feet; again

WESTERLY

by land of said Anderson and land now or formerly of one Vancour, in part by each, in all, Five Hundred Eighty-four and 20/100 (584,20) feet.

Said premises contains 60.8 acres more or less.

1:00PM

		GRANTORS
VOLUME 9,3 PAGE	69	Betty J. Dove
NATURE	DATED 4/2/98	GRANTEES
OCO	•	Canol A. Drown
DESCRIPTION	releases life	2 use = 92/469 1-169
	SIA 15+00 92	1469

SUBJECT TO:

QUIT CLAIM DEED

TO ALL PEOPLE TO WHOM THESE PRESENTS SHALL COME, GREETING:

KNOW YE, THAT, I, BETTY J. DOVE of the Town of Hebron, County of Tolland and State of Connecticut (hereinafter referred to as the "Releasor")

for the consideration of ONE (\$1,00) DOLLAR AND OTHER VALUABLE CONSIDERATION BUT LESS THAN ONE HUNDRED (\$100.00) DOLLARS

received to her full satisfaction of CAROL A. DROWN, of the Town of Bolton, County of Tolland and State of Connecticut (hereinafter referred to as "Releasee")

do remise, release, and forever QUIT-CLAIM unto the said CAROL A. DROWN, her heirs and assigns forever, all the right, title, interest, claim and demand whatsoever as I the said Releasor have or ought to have in or to a certain piece or parcel of land, with the building thereon, located at 370 West Street as more particularly described in Schedule A attached hereto.

The intent of this deed is to release the life use as to the first piece referenced in a certain quit claim deed from Betty J. Dove to Carol A. Down dated January 23, 1998 and recorded at Volume 92 at Page 469 of the Bolton Land Records. Said life use remains in full force and legal effect as to the

TO HAVE AND TO HOLD the premises, with all the appurtenances, unto the said Releasee, her heirs and assigns forever, so that neither I the Releasor nor my heirs nor any other person under me or them shall hereafter have any claim, right or title in or to the premises, or any part thereof, but therefrom I and they are by these presents forever barred and excluded.

IN WITNESS WHEREOF, I have hereunto set my hand and seal this 1998. day of April,

Signed, Sealed and Delivered

Meussym. Freita STATE OF CONNECTICUT

COUNTY OF HARTFORD

ss. South Windsor

On this the Aday of April, 1998, before me, Harold R. Cummings, the undersigned officer, personally appeared BETTY J. DOVE known to me to be the person whose name is subscribed to the within instrument and acknowledged that she executed the same for the purposes

IN WITNESS WHEREOF, I have hereunto set my hand.

arold R. Cummings

Commissioner of the Superior Court

Grantce's Address

370 West Street Bolton, CT 06043 VOL. 93 PAGE 70

SCHEDULE A

370 WEST STREET BOLTON, CT 06043

A certain piece or parcel of land situated in the Town of Bolton, County of Tolland and State of Connecticut, known as 370 WEST STREET, and being bounded and described as follows, to wit:

NORTHERLY:

by land now or formerly of Wesley E. Vancour, Six Hundred Feet

(600');

EASTERLY:

by land now or formerly of Oscar S. Anderson, Three Hundred

Eighty-four and Twenty One-Hundredths (384,20');

SOUTHERLY:

by land now or formerly of Oscar S. Anderson, Five Hundred

Eighty-five and Sixty-seven One-Hundredths Feet (585.67') feet;

and

WESTERLY:

by Connecticut Route 85, also known as said West Street, Three

Hundred Sixty-six Feet (366).

Said premises are more particularly shown on a map entitled: "Anderson Acres Property Mapped For Oscar Anderson Conn. Route 85 - Bolton, Conn. Scale 1" = 200' Feb. 17, 1969 Griswold Engineering, Inc. Rev. 6/6/75" and conmining 5.2 acres as shown on said map.

And being the same premises designated as "FIRST PIECE" conveyed to Carol A. Drown by Quit Claim Deed of Berty J. Dove dated January 23, 1998, and recorded in Volume 92 at Page 469 of the Bolton Land Records.

CONVEYANCE TAX RECEIVED

Sight \$ _____ Local \$ ____ No ____

APR 1 3 1998

710500

charac

	***************************************	4.00		GRANTORS
÷				Canal A. Drown
VOLUME	26	PAGE	282	
NATURE			DATED 416198	GRANTEES
	$\Theta c0$		WIT. & ACK.	Betty J. Dove
			REC. 3/10/99	0919
DESCRIPTI	ON		1/2 interest	
			2 pcs 5/A 51/1	03:53/742

SUBJECT TO:

VOL. 96 PAGE 282

QUIT CLAIM DEED

TO ALL PEOPLE TO WHOM THESE PRESENTS SHALL: COME, GREETING:

KNOW YE, THAT, I. CAROL A. DROWN of the Town of Bolton, County of Tolland and State of Connecticut (hereinafter referred to as the "Releasor")

for the consideration of ONE (\$1.00) DOLLAR AND OTHER VALUABLE CONSIDERATION BUT LESS THAN ONE HUNDRED (\$100.00) DOLLARS

received to her full satisfaction of BETTY J. DOVE, of the Town of Hebron, County of Tolland and State of Connecticut (hereinafter referred to as "Releasee")

do remise, release, and forever QUFT-CLAIM unto the said BETTY J. DOVE, her heirs and assigns forever, A ONE-HALF INTEREST IN AND TO all the right, title, interest, claim and demand whatsoever as I the said Releasor have or ought to have in or to two (2) certain pieces or parcels of land, with the building thereon, located at 370 West Street as more particularly described in Schedule A attached hereto.

TO HAVE AND TO HOLD the premises, with all the appurtenances, unto the said Releasee, her heirs and assigns forever, so that neither I the Releasor nor my heirs nor any other person under me or them shall hereafter have any claim, right or title in or to the premises, or any part thereof, but therefrom I and they are by these presents forever barred and excluded.

IN WITNESS WHEREOF, I have hereunto set my hand and seal this 6 day of April,

Signed, Sealed and Delivered in the Presence of:

State of Connecticut	Carol A. Drown
State of Connecticut	State of Connecticut
County of Hartford	State of County of Hartford
County of Hartford	State of County of Hartford
County of Hartford	State of County of Hartford
County of Hartford	State of County of Hartford
County of Hartford	State of County of Hartford
County of Hartford	State of County of Hartford
County of Hartford	State of County of Hartford
County of Hartford	State of County of Hartford
County of Hartford	State of County of Hartford
County of Hartford	State of County of Hartford
County of Hartford	State of County of Hartford
County of Hartford	State of County of Hartford
County of Hartford	State of County of Hartford
County of Hartford	State of County of Hartford
County of Hartford	State of County of Hartford
County of Hartford	State of County of Hartford
County of Hartford	State of County of Hartford
County of Hartford	State of County of Hartford
County	

On this the day of April, 1998, before me, Harold R. Cummings, the undersigned officer, personally appeared CAROL A. DROWN known to me to be the person whose name is subscribed to the within instrument and acknowledged that she executed the same for the purposes therein contained.

IN WITNESS WHEREOF, I have hereunto set my hand.

Harold R. Cummings

Commissioner of the Superior Court

Grantee's Address 162 Wall Street, Apt A-1 Hebron, CT 06248

CONVEYANCE TAX RECEIVED

STATES 0 - LOCALS -0

TOWN CLERK OF BOLTON

SCHEDULE

FIRST PIECE:

Town of Bolton, County of Tolland and State of Connecticut known as 370 West Street, and being bounded and described as follows; to wit:

NORTHERLY

by land now or formerly of Wesley E. Vancour, Six

Hundred Feet (600');

EASTERLY

now or formerly by land/of oscar s. ANDERSON, Three Hundred Eighty-four

and Twenty One-Hundredths Feet (384.20');

SOUTHERLY

by land now or formerly of oscar s. ANDERSON, Pive Hundred Eighty-five and Sixty-seven One-Hundredths Feet (585, 67);

WESTERLY

by Connecticut Route 85, also known as said West Street,, Three Hundred Stxty-six Feet (366'). .

Said premises are more particularly shown on a map entitled: "Anderson Acres Property Mapped For Oscar Anderson Conn. Route 85 - Bolton, Conn. Scale 1" = 200" Feb. 17, 1969 Griswold Engineering, Inc. Rev. 6/6/75" and containing 5.2 acres

SECOND PIECE:

, a certain piece or percel of land situated in the Town of Bolton, County of Tolland and State of Connecticut, bounded and described as follows:

NORTHERLY

by land now or formerly of Fred Luck. Fourteen Hundred Fifty (1450) feet, more or less;

EASTERLY

by land now or formerly of one Chase, Nine Hundred Twentyfive (925) feet, more or less;

SOUTHERLY

by other land now or formerly of said Chase, Four Hundred Ten (410) feet, more or less; again

EASTERLY

by land now or formerly of said Chase, Nine Hundred Twenty-

SOUTHERLY

five (925) feet, more or less; again by the Bolton/Hebron Town Line, being land now or formerly

known as "Forest Hill Development", Twelve Hundred Ten (1210) feet, more or less;

WESTERLY

by land now or formerly of Gay City State Park and land now or formerly of Robert Peterson, in part by each, in all, Twelve Hundred Sixty-five and 78/100 (1265.78) feet, more

SOUTHERLY

by land now or formerly of said Peterson, Four Hundred Flitythree and 57/100 (453.57) feet; again

WESTERLY

by Connecticut Highway Route 85, Sixty-two (62) feet, more

NORTHERLY

by land now or formerly of Oscar S. Anderson, Five Hundred Eighty-five and 67/100 (585.67) feet; again

WESTERLY

by land of said Anderson and land now or formerly of one Vancour, in part by each, in all, Five Hundred Eighty-four and 20/100 (584.20) feet.

Said premises contains 60.8 acres more or less.

Received for record MAR 10 1999 at 1:30 Pm

		GRANTORS
VOL. //8 PA	^{AGE} 75	Betty J. Dove.
NATURE	DATE 8/8/03	GRANTEES
OCO	WIT.&ACK	Canol A. Drown
	REC. 8/18/03	
DESCRIPTION	2 pc5 (SIA 51)(03)	53/742
SUBJECT TO		

REMARKS

VOL/PAGE	GRANTEE	INSTRUMENT DATE	DATE RECORDED	INTSTRUMENT TYPE	DATE OF RELEASE	VOL/PAGE OF RELEASE
				**************************************	d.	
And the second s	· ·				r.	
					d.	
					f.	
	A PARAMA ANTONO ANTONO MARKAMANA NA PARAMANA NA PARAMANANA NA PARAMANANANA NA PARAMANANA NA PARAMANANANA NA PARAMANANANANA NA PARAMANANANA NA PARAMANANANANA NA PARAMANANANANA NA PARAMANANANANANANANA NA PARAMANANANANANANANANANANANANANANANANANAN				d.	
	ļ				r.	
					d.	
					· r.	
					d.	
					r.	
					d.	
					r.	A CONTRACTOR OF THE CONTRACTOR
					d.	
					r.	
					d,	
					r,	
					d.	
					r.	
					d.	
					Γ.	
					d.	
					Г.	
				TOTAL	d.	**
					r.	
					d. r.	
					1	
					d. r.	
					i	
					'd. r.	
					d.	
					r.	
					1	<u> </u>

VOL 118 PAGE 75

QUIT CLAIM DEED

TO ALL PEOPLE TO WHOM THESE PRESENTS SHALL COME, GREETING:

KNOW YE, THAT I, BETTY J. DOVE, of the Town of Colchester, County of New London and State of Connecticut (hereinafter referred to as the "Releasor")

for the consideration of ONE DOLLAR (\$1.00) AND OTHER VALUABLE CONSIDERATION BUT LESS THAN ONE HUNDRED DOLLARS (100.00)

received to my full satisfaction of CAROL A. DROWN, of the Town of Bolton, County of Tolland and State of Connecticut (hereinafter referred to as the "Releasee")

do remise, release, and forever QUIT CLAIM unto the said CAROL A. DROWN unto her heirs and assigns forever, all such right, title, interest, claim and demand whatsoever as I, the said Releasor, have or ought to have in or to a certain piece or parcel of land, with the buildings and improvements thereon, situated in the Town of Bolton, County of Tolland and State of Connecticut, known as 370 WEST STREET, and being more particularly bounded and described on SCHEDULE A attached hereto and made a part hereof.

Said premises are conveyed subject to any and all encumbrances as of record appears.

TO HAVE AND TO HOLD the premises, with the appurtenances thereof, unto her, the said Releasee, and unto her heirs and assigns forever, to them persons in my name and behalf, shall or will hereafter claim or demand any right or title to the premises or any part thereof, but they and everyone of them shall by these presents be excluded and forever barred.

IN WITNESS WHEREOF, I have hereunto set my hand and seal this of August 2003.

Signed, Sealed and Delivered in the Presence of:

DETENT DOVE

VOL. 118 PAGE 76

STATE OF CONNECTICUT) ss: South Windsor COUNTY OF HARTFORD)

On this Harold R. Cummings, the undersigned officer, personally appeared Betty J. Dove, known to me to be the person whose name is subscribed to the within instrument and acknowledged that she executed the same for the purposed therein contained, as her free act and deed.

IN WITNESS WHEREOF, I hereunto set my hand and official seal.

Harold R. Cummings

Commissioner of Superior Court

Releasee Address

370 West Street Bolton, Connecticut 06043

Schedule A

A certain piece or parcel of land, situated in the Town of Bolton, County of Tolland and State of Connecticut, known as 370 West Street, and being more particularly bounded and described as follows: First Piece:

Northerly: by land now or formerly of Wesley E. Vancour, 600 feet:

Easterly: by land now or formerly of Oscar S. Anderson, 384.20 feet;

Southerly: by land formerly of Oscar S. Anderson, being the Second Piece herein described, 585.67 feet; and

Westerly: by Connecticut Route 85, also known as West Street,

Second Piece:

Northerly: by land now or formerly of Fred Luck, 1,450 feet, more or less;

Easterly: by land now or formerly of one Chase, 925 feet, more or less;

Southerly: by other land now or formerly of said Chase, 410 feet, more or less; again

Easterly: by land now or formerly of said Chase, 925 feet, more or less; again

Southerly: by the Bolton/Hebron Town Line, being land now or formerly known as "Forest Hill Development", 1,210 feet, more or less;

Westerly: by land now or formerly of Gay City State Park and land now or formerly of Robert Peterson, in part by each, in all, Twelve Hundred Sixty-five and 78/100 (1,265.78) feet, more or less; again

Southerly: by land now or formerly of said Peterson, 453.57) feet;

Westerly: by Connecticut Highway Route 85, Sixty-two (62) feet, more or less; again

Northerly: by land formerly of Oscar S. Anderson, being the First Piece herein described, 585.67 feet; again

Westerly: by land of said Anderson and land now or formerly of one Vancour, in part by each, in all, 584.20 feet.

Said Second Piece contains 60.8 acres more or less.

AUG 18 2003 9:0 SAM

		CONDIA. DOWN
VOLUME //8	PAGE 78	GRANTEES
DEMO	WIT. & ACK. WV REC. 8/18/03	Washington Mutual Bank, A
DESCRIPTION	\$93,000°	
	•	

Vol. 135 Pg. 1190 .Assignment d. 2/27/07 to: Wells Fargo Bank, NA r. 3/8/07

Vol. 193 Pg. 924 Assignment d. 12/26/23 to: Nationstar Mortgage LLC r. 12/20/23

SUBJECT TO:

[Space A	bave This Line For Recording	Datal			
	Lawyer	rs	Title	Ins	Co 1
	OPEN	-EN	D MORT	GAGE	DEED
	ı	oan	Number	0081	304339
DEFINITIONS					
Words used in multiple sections of th Sections 3, 11, 13, 18, 20 and 21, C are also provided in Section 16.	is document are defined belo ertain rules regarding the usa	w and ge of	d other wo words used	rds are o	lefined in locument
(A) "Security Instrument" means th together with all Riders to this docum (B) "Borrower" is Carol A Droi	ent.	AUG	OST 12,	2003	,
Borrower is the mortgegor under this (C) "Lender" is Washington Mullender is a BANK	tual Bank, FA, a fed		l assoc		
UNITED STATES OF AMERICA 400 East Main Street, Sto			. Le		ldress is:
Lender is the mortgages under this Se (D) "Note" means the promissory no The Note states that Borrower owes Let	curity instrument.	ated	AUGUST	12, 2 00/10	003 .
Dollars (U.S. § 93, 000, 00 in regular Periodic Payments and to pe (E) "Property" means the property the Property." (F) "Loan" means the debt evidence charges due under the Note, and all su	ist is described below under t d by the Note, plus interest, :	n ha he	SEPTEMB:	ER 1, nsfer of f	2033 . Rights in
CCNHECTICUT 3311: 132-01;	Pagé 1 of 14		Docktagic e	Afonus to www.doso	

Sec. Assignment mer. 8, 2007 dol. 1354, 1190

Book: 118 Page: 78 Page: 14 of 15

VOL. 118 PAGE 91

				0081304339
_		(\$p	ace Below This Line For Ack	knowledgement)
ŞT	TATE OF CO	ONNECTICUT,	Tolland	
Co	ounty ss:	Coventry		
	The love	olna loszumont w	ree nature uladaed between the	10th day of houses 2000
bγ		A. Drown.	as sckuowiealect officité we.	this 12th day of August, 2003 (date)
		(Official Seal)	(person acknowledgin	Commissioner of the Superior Court XionacyChulux Richard J. Cromie

My Commission expires:

702#723#402

DocMegic@ferring 100.149.1352 WWW.docmigio.com

A certain piece or parcel of land, situated in the Town of Bolton, County of Tolland and State of Connecticut, known as 370 West Street, and being more particularly bounded and described as follows:

Northerly: by land now or formerly of Wesley E. Vancour,

600 feet;

by land now or formerly of Oscar S. Anderson, Easterly:

384.20 feet;

Southerly: by land formerly of Oscar S. Anderson, being the Second

Plece herein described, 585.67 feet; and

by Connecticut Route 85, also known as West Street, Westerly:

366 feet.

Second Piece:

Northerly: by land now or formerly of Fred Luck, 1,450 feet, more or

by land now or formerly of one Chase, 925 feet, more or Easterly:

less;

Southerly: by other land now or formerly of said Chase, 410 feet,

more or less; again

by land now or formerly of said Chase, 925 feet, Easterly:

more or less; again

by the Bolton/Hebron Town Line, being land now or Southerly:

formerly known as "Forest Hill Development", 1,210 feet,

more or less;

by land now or formerly of Gay City State Park and land Westerly:

now or formerly of Robert Peterson, in part by each, in all, Twelve Hundred Sixty-five and 78/100 (1,265.78) feet, more

or less; again

Southerly: by land now or formerly of said Peterson, 453.57) feet;

again

Westerly: by Connecticut Highway Route 85, Sixty-two (62) feet,

more or less; again

Northerly: by land formerly of Oscar S. Anderson, being the First Piece

herein described, 583.67 feet; again

Westerly: by land of said Anderson and land now or formerly of one

Vancour, in part by each, in all, 584,20 feet.

Said Second Piece contains 60.8 acres more or less.

Book: 135 Page: 1190 Page: 1 of 1

VOL. 135 PAGE 1190

WAMU#: 0081304339 Wells#: 0081304339 Pool #: FNMA 00740288CD

ASSIGNMENT OF MORTGAGE

FOR GOOD AND VALUABLE CONSIDERATION, the sufficiency of which is hereby acknowledged, the undersigned, WASHINGTON MUTUAL BANK F/K/A WASHINGTON MUTUAL BANK, FA, WHOSE ADDRESS IS 2210 ENTERPRISE DRIVE, FLORENCE, SC 29501, (ASSIGNOR), by these presents does convey, grant, sell, assign, transfer and set over the described mortgage together with the certain note(s) described therein together with all interest secured thereby, all liens, and any rights due or to become due thereon to WELLS FARGO BANK, NA, WHOSE ADDRESS IS 1 HOME CAMPUS, DES MOINES, IA 50328, ITS SUCCESSORS OR ASSIGNS, (ASSIGNEE).

Said Mortgage bearing the date 08/12/2003 made by CAROL A DROWN to WASHINGTON MUTUAL BANK, FA and recorded in the Land Records of the Town of BOLTON, State of Connecticut, in Vol. 118, at Page 78 to which reference may be had.

IN WITNESS WHEREOF, WASHINGTON MUTUAL BANK F/K/A WASHINGTON MUTUAL BANK, FA has hereunto set their hands THIS 22TH DAY OF FEBRUARY IN THE YEAR 2007

(seal)

By: MARY IOXICGOWAN ASST. VIOE PRESIDENT Washington Mutual Bank Corporate Seal Has Not Been Adopted

Signed, Spaled and Delivered in the presence of:

SUSAN STRAATMANN Witness

CRYSTAL MOORE Witness

STATE OF FLORIDA COUNTY OF PINELLAS

PERSONALLY APPEARED MARY JO MCGOWAN, ASST. VICE PRESIDENT of WASHINGTON MUTUAL BANK F/K/A WASHINGTON MUZZAL BANK, FA, aforesaid, signer and sealer of the foregoing instrument, and acknowledged the same to be his/her free act and deed as such officer and the free act and deed of said corporation, before me. MARIA LEONOR GERHOLDT Notary Public State of Florida My Commission Exp. May 26, 2009 My Commission Exp. May 26, 2009 Bonded through (600) 432-4254 Florida Holary Cambulan

MARIA LEONOR GERHOLDT

Notary Public

Document Prepared By:

J. LesinskUNTC,2100 Alt. 19 North, Palm Harbor, FL 34683 (800)346-9152

After recordation return to: Nationwide Title Clearing 2100 Alt. 19 North Palm Harbor, FL 34683

WFB WMASN 6448219

CJ1310282

MAR 0 8 2007

Sucar m. delace

RECEIVED FOR RECORD AT 11:40 A IM

Book: 193 Page: 924 Page: 1 of 1

Book: 193 Page: 924 Page: 1 of 1

Type: ASSIGN MORT

вк 193 ра 924

After Recordation Return To: Wells Fargo Bank, N.A. C/O Nationwide Title Clearing, LLC 2100 Alt. 19 North Palm Harbor, FL 34683

ASSIGNMENT OF MORTGAGE

FOR GOOD AND VALUABLE CONSIDERATION, the sufficiency of which is hereby acknowledged, the undersigned, WELLS FARGO BANK, N.A., WHOSE ADDRESS IS, 1 HOME CAMPUS, DES MOINES, IA 50328, (ASSIGNOR), by these presents does convey, grant, assign, transfer and set over the described Mortgage with all interest secured thereby, all liens, and any rights due or to become due thereon to NATIONSTAR MORTGAGE LLC, WHOSE ADDRESS IS 8950 CYPRESS WATERS BLVD., COPPELL, TX 75019 (888)480-2432, ITS SUCCESSORS OR ASSIGNS, (ASSIGNEE).

Said Mortgage bearing the date 08/12/2003, made by CAROL A DROWN to WASHINGTON MUTUAL BANK, FA, and recorded in the Land Records of the Town of BOLTON, State of Connecticut, in Bank 118 and Page 78, to which reference may be had.

IN WITNESS WHEREOF, WELLS FARGO BANK, N.A. has becomes set its hand this 26th day of December in the year 2023.

VICE PRESIDENT LOAN DOCUMENTATION

All persons whose signatures appear above have qualified authority to sign and have reviewed this document and supporting documentation prior to signing.

Signed and Delivered in the presence of:

TRACY ROGERS

WITNESS

WITNESS

STATE OF FLORIDA COUNTY OF PINELLAS

The foregoing instrument was acknowledged before me by means of [X] physical presence or [] online notarization on this 26th day of December in the year 2023, by Susan Hicks as VICE PRESIDENT LOAN DOCUMENTATION of WELLS FARGO BANK, N.A., who, as such VICE PRESIDENT LOAN DOCUMENTATION being authorized to do so, executed the foregoing instrument for the purposes therein contained. He/she/thy is (are) personally known to me.

COMMENTRES: 12/18/2026

VICKY MCCOY

Notary Public - State of Florida

Commission # 191 328470

My Comm. Expires Dec 18: 1026

Conded through National Hotary Astro.

WFBAS 438329029 WFGSE 2023-02B DOCR T262312-02:22:39 [C-1] EFRMCT1

D0103931857

Received for Record at Town of Bolton CT On 12/27/2023 At 8:47:00 am

Elizabeth C. Watery

		GRANTORS
VOLUME //\$ PAGE	.93	Carol A. Drown
NATURE	DATED 8/8/03	GRANTEES
cour clarge of Nance	WIT. & ACK /// REC. 818/03	Canol A. Osve

DESCRIPTION

SUBJECT TO:

VCL. 118 PAGE 93

CERTIFICATE OF CHANGE OF NAME	
To Whom It May Concern:	
Be it know that I, CAROL A. DOVE, form West Street, Bolton, Connecticut 06043	nierly known as CAROL A. DROWN of 370
Owning said property as recorded in the land reco State of Connecticut, in Volume 92 at Page 469 in been changed to CAROL A. DOVE by reason of a given it for record in compliance with Statutory Re Dated this day of August 2003.	the name of CAROL A. DROWN which has marriage, has duly executed this certificate and
WITNESSES:	
Eleca D. Sayler ELECA D. SAYJER	CARODA DOVE
A Horacon Cumum	
STATE OF CONNECTICUT)) 55 SOUTH W COUNTY OF HARTFORD)	INDSOR August £, 2003
Personally appeared Carol A. Dove who sulforegoing certificate, and acknowledged that she experore me.	
· ·	4-2
	Harold R. Cummings Commissioner of the Superior Court
Received for Record	
At:RECORDED IN BOLTON LAND RECORDS	
VOLUME PAGE	
ВУ	_
aria -	0.000
AUG 1	8 2003 9:07AM

VOL. //8	^{AGE} 511	Carol A. Dove
NATURE	DATE 8/8/03	GRANTEES
Qa	wit.&ack. // / rec. 8/05/03	Betty J. Dove
DESCRIPTION	1/2 interes	Ł

REMARKS

SUBJECT TO

VOL/PAGE	GRANTEE	INSTRUMENT DATE	DATE RECORDED	INTSTRUMENT TYPE	DATE OF RELEASE	VOL/PAGE OF RELEASE
124/751	Hart. Anest. Assoc. In c.	919104	9/16/04	Then	d3 22 12 r. 4 5 12 d.	156/96
					r.	
					d. r.	
					d. r.	
					d, r.	
					d. г.	
					d. r.	
					d. r.	
		4.			d. r.	
					d. r.	
				and the second s	d, r.	
					d, r.	
			:		d. r.	
					d. r.	
					d, r.	
					d. r.	

VOI 118 PAGE 511

QUIT CLAIM DEED

TO ALL PEOPLE TO WHOM THESE PRESENTS SHALL COME, GREETING:

KNOW YE, THAT I, CAROL A. DOVE, of the Town of Bolton, County of Tolland and State of Connecticut (hereinafter referred to as the "Releasor")

for the consideration of ONE DOLLAR (\$1.00) AND OTHER VALUABLE CONSIDERATION BUT LESS THAN ONE HUNDRED DOLLARS (100.00)

received to my full satisfaction of BETTY J. DOVE, of the Town of Bolton, County of Tolland and State of Connecticut (hereinafter referred to as the "Releasee")

do remise, release, and forever QUIT CLAIM unto the said BETTY J. DOVE unto her heirs and assigns forever, A ONE-HALF INTEREST IN AND TO all such right, title, interest, claim and demand whatsoever as I, the said Releasor, have or ought to have in or to a certain piece or parcel of land, with the buildings and improvements thereon, situated in the Town of Bolton, County of Tolland and State of Connecticut, known as 370 WEST STREET, and being more particularly bounded and described on SCHEDULE A attached hereto and made a part hereof.

Said premises are conveyed subject to any and all encumbrances as of record appears.

TO HAVE AND TO HOLD the premises, with the appurtenances thereof, unto her, the said Releasee, and unto her heirs and assigns forever, to them persons in my name and behalf, shall or will hereafter claim or demand any right or title to the premises or any part thereof, but they and everyone of them shall by these presents be excluded and forever barred.

IN WITNESS WHEREOF, I have hereunto set my hand and seal this 8 / day of August 2003.

Signed, Sealed and Delivered in the Presence of

HAROUT N. Sayler HAROUT N. CAMPER

CAROL A. DOVE

VOL. 118 PAGE 512

FIRST PIECE:

Town of Bolton, County of Tolland and State of Collnecticut known as 370 West Street, and being bounded and described as follows: to wit:

SCHEDULE

NORTHERLY

by land now or formarly of Wesley E. Vancour, Six

Hundred Fact (600):

EASTERLY

now or formerly by land/of oscar s. ANDERSON, Three Hundred Eighty-four

and Twenty One Hundredths Feet (384.20');

SOUTHERLY

by land now or formerly of oscar s: ANDERSON, Five Hundred

Eighty-five and Sixty-seven One Hundredths Feet (505, 57');

WESTERLY

by Connecticut Route 85, also known as said West Street,

Three Hundred Sixty-six Feet (366').

Said premises are more particularly shown on a map entitled; "Anderson Acres Property Mapped For Oscar Anderson Conn. Route 85 - Holton, Conn. Scale 1" = 200' Feb. 17, 1969 Griswold Engineering, Inc. Rev. 6/6/75" and containing 5.2 acres more or less.

SECOND PIECE:

a certain piece or parcel of land situated in the Town of Bolton, County of Tolland and State of Connecticut, bounded and described as follows:

MORTHERLY

by land now or formerly of Fred Luck, Fourteen Hundred

Fifty (1450) feet, more or less;

EASTERLY

by land now or formerly of one Chase, Nine Hundred Twenty-

five (925) feet, more or less;

SOUTHERLY

by other land now or formerly of said Chase, Four Hundred

Ten (410) feet, more or less; again

EASTERLY

by land now or formerly of said Chase, Nine Hundred Twenty-

five (925) feet, more or less; again

SOUTHERLY

by the Bolton/Hebron Town Line, being land now or formerly known as "Forest Hill Development", Twelve Hundred Ten

(1210) feet, more or less;

WESTERLY

by land now or formerly of Gay City State Park and land now or formerly of Robert Peterson, in part by each, in all,

Twelve Hundred Sixty-five and 78/100 (1265.78) feet, more

or less; again

SOUTHERLY

by land now or formerly of said Peterson, Four Hundred Fifty-

three and 57/100 (453.57) feet; again

WESTERLY

by Connecticut Highway Route 85, Sixty-two (62) feet, more

or less; again

NORTHERLY

by land now or formerly of Oscar S. Anderson, Five Hundred

Eighty-five and 67/100 (\$85.67) feet; again

WESTERLY

by land of sald Anderson and land now or formerly of one Vancour, in part by each, in all, Five Hundred Eighty-four

and 20/100 (\$84.20) feet.

Said premises contains 60.8 acres more or less.

VOL. 118 PAGE 513

STATE OF CONNECTICUT)

) ss. South Windsor

August _____ , 2003

COUNTY OF HARTFORD

On this _____ day of August, 2003, before me, Harold R. Curmings, the undersigned officer, personally appeared Carol A. Dove, known to me to be the person whose name is subscribed to the within instrument and acknowledged that she executed the same for the purposed therein contained, as her free act and deed

IN WITNESS WHEREOF, I hereunto set my hand and official seal.

Harold R. Cummings

Commissioner of Superior Court

Releasee Address:

370 West Street Bolton, Connecticut 06043

CONVEYANCE TAX RECEIVED

TONITOLENCO BOLION

AUG 2 5 2003

10:30AM

ASST TOMICLES

				Canol Dove aka
VOLUME	143	PAGE	1170	Carol A. Drown
NATURE			DATED 6/4/09	GRANTEES
Ů	LUEN		WIT. & ACK. —	Middlesextospital
took Prince California - Prince Transport Representation to the California - Califo			REC. 6/8/09	
DESCRIPTIO	N	(5	mall claims N	AALON .

Small claims session \$160.00 damages / \$135.00 coods 5/A 88/697

SUBJECT TO:

Book: 143 Page: 1170 Page: 1 of 1

PAGE 1170 vm 143

DOCKET NO.: SCC-155220

SUPERIOR COURT

MIDDLESEX HOSPITAL

SMALL CLAIMS SESSION

NATHANSON & CIPRIANO, P.C.

VS.

P.O. BOX 5516

HAMDEN, CONN. 06518

CAROL DOVE AKA CAROL A DROWN

JUNE

. 2009

JUDGMENT LIEN

This is to certify that on January 14, 2009, the above-stated Plaintiff of 28 Crescent St., Middletown, CT in the above-mentioned Court did obtain a judgment in its favor against the abovecited Defendant(s), whose last known address is 370 West Street, Bolton, Connecticut. The original amount of the judgment was \$160.00 damages, plus \$35,00 costs of suit. The judgment remains wholly unpaid and there is a balance due and owing of \$195.00, plus additional costs of \$43.00 and the accumulation of post-judgment interest. To secure said balance, and the lawful interest thereon, a judgment lien is hereby placed upon the following described real estate of said Defendant(s):

> 370 West Street, Bolton, Connecticut More fully described in V. 88, P. 697 Dated at Hamden, CT on June , 2009.

FOR PAYOFF INFORMATION, PLEASE CONTACT NATHANSON, CIPRIANO & GAMBARDELLA, P.C. AT (203) 288-1333

A copy was mailed to the Defendant. The original was recorded on the land records of the town where the property is located.

The creditor and its attorneys are attempting to collect the debt described herein, and any information obtained will be used for that purpose. This communication is from a debt collector.

THE PLAINTAFT

Nathanson, Cipriano& Gambardella, P.C.

P.O. Box 5546 Hamden, CT 06518

(203) 288-1333

07-02734-0

JUN 0 8 2009

EIVED FOR RECORD

2:10 PM

ACCT, TOWN CLERK

370 WEST ST

Location 370 WEST ST

Mblu 23//34//

UID 10001592

Owner DROWN CAROL A & DOVE

BETTY J

Taxable Status Non-Exempt

Assessment \$289,080

Appraisal \$789,600

PID 1592

Building Count 1

Legal Description

Current Value

Appraisal			
Valuation Year Improvements Land Total			Total
2023	\$314,900	\$474,700	1
White (Charles) and the Charles of the principles and the Charles and the American Security and	Assessment		
Valuation Year	Improvements	Land	Total
2023	\$220,400	\$68,680	\$289,080

Parcel Addreses

Additional Addresses	
No Additional Addresses available for this parcel	

Owner of Record

Owner Co-Owner Care Of

Address

DROWN CAROL A & DOVE BETTY J

Sale Price

\$0

Book & Page 0088/0697

Sale Date

03/10/1999

Qualified

Ownership History

370 WEST ST

BOLTON, CT 06043

Owners	ship History		
Owner	Sale Price	Book & Page	Sale Date
DROWN CAROLA & DOVE BETTY J	\$0	0088/0697	03/10/1999

Building Information

Building 1 : Section 1

Year Built:

1939

Living Area:

3,238 \$422,462

Replacement Cost: **Building Percent Good:**

72

Replacement Cost

Less Depreciation:	\$304,200	
Building Attributes		
Field Description		
Style	Саре	
Model:	Residential	
Grade:	C+	

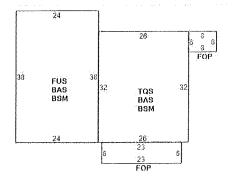
	1
Stories	1.75
Occupancy	1
Exterior Wall 1	Vinyl Siding
Exterior Wall 2	
Roof Structure	Gable
Roof Cover	Asphalt
Interior Wall 1	Drywall
Interior Wall 2	
Interior Fir 1	Hardwood
Bath Floors	
Heat Fuel	Oil
Heat Type:	Hot Water
AC Percent	0
Total Bedrooms:	4 Bedrooms
Full Bihrms:	1
Half Baths:	0
Extra Fixtures	0
Total Rooms:	10
Num Kilchens	1
Fireplace(s)	
Wood Stoves	1
Foundation	Concrete
Bsmt Gar(s)	
SF Fin. Bsmt.	ANNA TINES
Fin Bsmt Qual	

Building Photo



(https://images.vgsi.com/photos/BoltonCTPhotos//default.jpg)

Building Layout



(ParcelSketch.ashx?pid=1592&bid=1592)

	Legend		
Code	Description	Gross Area	Living Area
BAS	First Floor	1,744	1,744
FUS	Finished Upper Story	912	912
TQS	Three Quarter Story	832	582
BSM	Basement	1,744	0
FOP	Open Porch	186	0
and the second second	Constitution of the Consti	5,418	3,238

Extra Features

Extra Features	egend
No Data for Extra Features	***************************************

Parcel Information

Use Code Description

Res Dwelling

Deeded Acres 66

Land

Land Use

Land Line Valuation

Use Code Description

101 Res Dwelling

R-1

Size (Acres) Assessed Value

\$68,680 Appraised Value \$474,700

Zone Neighborhood

	Special Land		
Land Has Cads	Land Use Description	Unite	Unit Type

610	Forest	64	AC	

Outbuildings

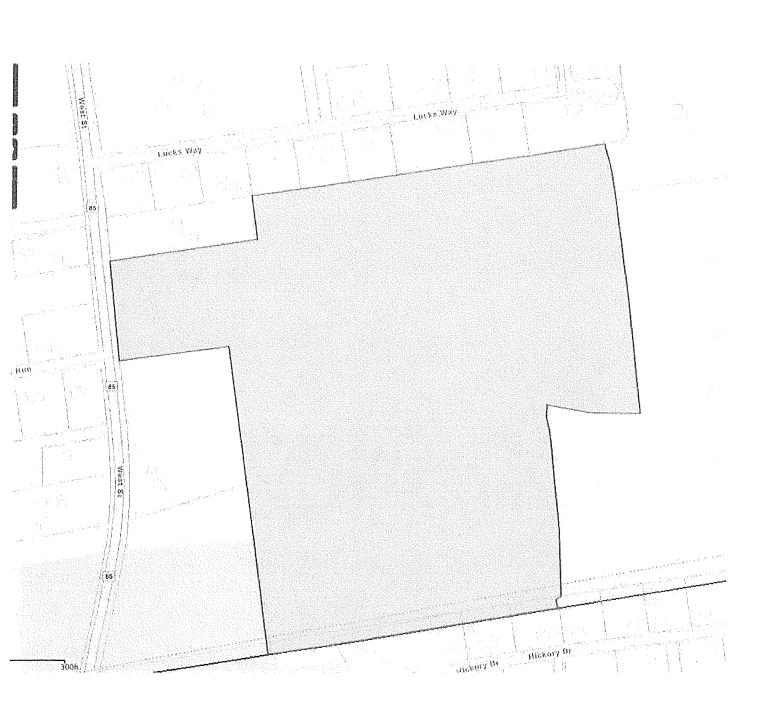
	Outbuildings <u>Legend</u>								
Code	Description	Sub Code	Sub Description	Size	Value	Assessed Value	Bldg#		
SHD1	Shed	FR	Frame	132,00 S.F.	\$1,100	\$800	1		
BRN1	1 Story Barn	FR	Frame	960.00 S.F.	\$9,600	\$6,700	1		

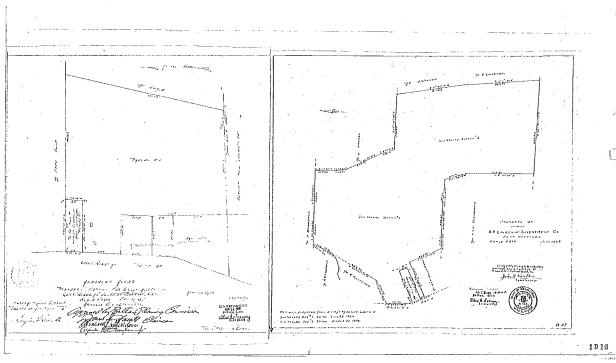
Valuation History


Appraisal					
Valuation Year	Improvements	Land	Total		
2023	\$314,900	\$474,700	\$789,600		
2022	\$206,800	\$451,500	\$658,300		
2021	\$206,800	\$451,500	\$658,300		
2020	\$206,800	\$451,500	\$658,300		
2019	\$206,800	\$451,500	\$658,300		

Assessment					
Valuation Year	Improvements	Land	Total		
2023	\$220,400	\$68,680	\$289,080		
2022	\$144,800	\$49,120	\$193,920		
2021	\$144,800	\$49,120	\$193,920		
2020	\$144,800	\$49,120	\$193,920		
2019	\$144,800	\$49,120	\$193,920		

(c) 2024 Vision Government Solutions, Inc. All rights reserved.









Town of Bolton

Town of Bolton
222 BOLTON CENTER RD.

Bolton, CT 06043
860-649-8066 x6101

Bill Information



	Taxpayer Inform	ation	
Bill #	2022-1-0000579 (REAL ESTATE)	Town Benefit	
Unique ID	10001592	Elderly Benefit	
District/Flag	District: S		
Name	DROWN CAROL A & DOVE BETTY J	Assessment	193,920
Care of/DBA		Exemption	0
Address		Net	193,920
Detail Information	370 WEST ST		
Volume/Page		Mill Rate	Town 43.82

		Bill In	21/2024		
Installment	Due Date	Town			
Inst #1	07/01/2023	8,497.57			
Inst #2				Tax/ Princ/ Bond Due	0.00
Inst #3				Interest Due	0.00
Inst #4				Tillerest Due	0.00
Total Adjustmen	ts	0.00		Lien Due	0.00
Total Installment	+ Adjustment	8,497.57		Fee Due	0.00
Total Payments		8,497.57		Total Due Now	0.00
				Balance Due	0.00

*** Note: This is not a tax form, please contact your financial advisor for information regarding tax reporting. ***

Payment History						
Payment Date	Type	Tax/Principal/Bond	Interest	Lien	Fee	Total
07/06/2023	PAY	8,497.57	0.00	0.00	0.00	8,497.57
15.77 4						

Agent Name: Blackwell & Spadaccini, LLC Agent No.: 004182 Loan ID Number: Agent File Number: O'Neil, Caitlin M. Title Order Number: 01488227 **SCHEDULE A** 1. Commitment Date: 3/26/2021 2. Policy to be issued: 2006 ALTA Owner's Policy ALTA Homeowner's Policy of Title Insurance (2-3-10; rev. 12-2-13) Proposed Insured: Proposed Policy Amount: \$ 2006 ALTA Loan Policy (b) ALTA Expanded Coverage Residential Loan Policy-Current Assessments (Adopted 4-2-15) ALTA Short Form Loan Policy ALTA Short Form Expanded Coverage Residential Loan Policy - Current Assessments (4-2-15) Proposed Insured: Proposed Policy Amount: \$ 3. The estate or interest in the Land described or referred to in this Commitment is Fee Simple. Title to the Fee Simple estate or interest in the Land is at the Commitment Date vested in: 4. Wesley R. Vancour 5. The Land is described as follows: 366 West Street, Bolton, CT 06043 Countersigned and validated

This page is only a part of a 2016 ALTA® Commitment for Title Insurance issued by CATIC. This Commitment is not valid without the Notice; the Commitment to Issue Policy; the Commitment Conditions; Schedule A; Schedule B, Part I—Requirements; Schedule B, Part II—Exceptions; and a counter-signature by the Company or its issuing agent that may be in electronic form.

Copyright 2006-2016 American Land Title Association. All rights reserved. The use of this Form (or any derivative thereof) is restricted to ALTA licensees and ALTA members in good standing as of the date of use. All other uses are prohibited. Reprinted under license from the American Land Title Association.

Guy R. DeFrances, Jr., Senior Vice President
Please Print or Type Name of Authorized Signatory

By

A

T

I

C

SCHEDULE B, PART I Requirements

All of the following Requirements must be met:

- 1. The Proposed Insured must notify the Company in writing of the name of any party not referred to in this Commitment who will obtain an interest in the Land or who will make a loan on the Land. The Company may then make additional Requirements or Exceptions.
- 2. Pay the agreed amount for the estate or interest to be insured.
- 3. Pay the premiums, fees, and charges for the Policy to the Company.
- Documents satisfactory to the Company that convey the Title or create the Mortgage to be insured, or both, must be properly authorized, executed, delivered, and recorded in the Public Records. (Documents to be listed here)

(See attached Schedule B Part I Continuation Sheet for additional requirements)

This page is only a part of a 2016 ALTA® Commitment for Title Insurance issued by CATIC. This Commitment is not valid without the Notice; the Commitment to Issue Policy; the Commitment Conditions; Schedule A; Schedule B, Part I—Requirements; Schedule B, Part II—Exceptions; and a counter-signature by the Company or its issuing agent that may be in electronic form.

A

T

I

C

Schedule B Part I Continuation Sheet

Schedule B Requirements are continued as follows:

- 5. A \$16,000.00 Attachment against Wesley Vancour in favor of First New England Federal Credit Union dated August 13, 2014 and recorded August 13, 2014 in Book/Volume 166 at Page 113 of the Bolton Land Records.
- 6. A Mortgage Deed to secure the original indebtedness of \$190,000.00 from Wesley R. Vancour mortgagor to Robert Thrall mortgagee, dated January 30, 2009 and recorded February 3, 2009 in Book/Volume 142 at Page 305 of the Bolton Land Records.

This page is only a part of a 2016 ALTA® Commitment for Title Insurance issued by CATIC. This Commitment is not valid without the Notice; the Commitment to Issue Policy; the Commitment Conditions; Schedule A; Schedule B, Part I—Requirements; Schedule B, Part II—Exceptions; and a counter-signature by the Company or its issuing agent that may be in electronic form.

 \mathbf{C}

A

 \mathbf{T}

I

(

SCHEDULE B, PART II Exceptions

THIS COMMITMENT DOES NOT REPUBLISH ANY COVENANT, CONDITION, RESTRICTION, OR LIMITATION CONTAINED IN ANY DOCUMENT REFERRED TO IN THIS COMMITMENT TO THE EXTENT THAT THE SPECIFIC COVENANT, CONDITION, RESTRICTION, OR LIMITATION VIOLATES STATE OR FEDERAL LAW BASED ON RACE, COLOR, RELIGION, SEX, SEXUAL ORIENTATION, GENDER IDENTITY, HANDICAP, FAMILIAL STATUS, OR NATIONAL ORIGIN.

The Policy will not insure against loss or damage resulting from the terms and provisions of any lease or easement identified in Schedule A, and will include the following Exceptions unless cleared to the satisfaction of the Company:

- 1. Any defect, lien, encumbrance, adverse claim, or other matter that appears for the first time in the Public Records or is created, attaches, or is disclosed between the Commitment Date and the date on which all of the Schedule B, Part I—Requirements are met.
- 2. Rights or claims of persons in possession, other than the insured, which are not shown by the Public Records.
- 3. Any easements or claims of easements not shown by the Public Records, boundary line disputes, overlaps, encroachments, title to filled lands (if any) and all other facts which an accurate survey and inspection of the land would disclose and which are not shown by the Public Records. When the policy issued is on a form having a revision date of 6-17-06, this exception also refers to all those matters described in Covered Risk 2(c).
- 4. Unrecorded mechanics' liens.
- 5. Real estate taxes, municipal assessments and private association assessments, if any, including liens and assessments, not yet due and payable.

(See attached Schedule B Part II Continuation Sheet for additional exceptions)

This page is only a part of a 2016 ALTA® Commitment for Title Insurance issued by CATIC. This Commitment is not valid without the Notice; the Commitment to Issue Policy; the Commitment Conditions; Schedule A; Schedule B, Part I—Requirements; Schedule B, Part II—Exceptions; and a counter-signature by the Company or its issuing agent that may be in electronic form.

A

 \mathbf{T}

I

C

Schedule B Part II Continuation Sheet

Schedule B Exceptions are continued as follows:

NONE

Real Property Taxes on the Grand List of October 1, 2019 which covers the period from July 1, 2020 to June 30, 2021 in the total amount of \$5,805.68. Taxes are paid annually. Taxes in the amount of \$5,805.68 have been paid.

Title vested in Wesley R. Vancour by virtue of a Warranty Deed from Florence Vancour to Wesley R. Vancour dated January 30, 2009 and recorded on February 3, 2009 in Volume 142 Page 304 of the Bolton Land Records.

24 Month Chain of Title:

Warranty Deed from Florence Vancour to Wesley R. Vancour dated January 30, 2009 and recorded on February 3, 2009 in Volume 142 Page 304 of the Bolton Land Records.

This page is only a part of a 2016 ALTA® Commitment for Title Insurance issued by CATIC. This Commitment is not valid without the Notice; the Commitment to Issue Policy; the Commitment Conditions; Schedule A; Schedule B, Part I—Requirements; Schedule B, Part II—Exceptions; and a counter-signature by the Company or its issuing agent that may be in electronic form.

A

T

I

 C

PROPERTY DESCRIPTION

Property Description Attached

This page is only a part of a 2016 ALTA® Commitment for Title Insurance issued by CATIC. This Commitment is not valid without the Notice; the Commitment to Issue Policy; the Commitment Conditions; Schedule A; Schedule B, Part I—Requirements; Schedule B, Part II—Exceptions; and a counter-signature by the Company or its issuing agent that may be in electronic form.

 \mathbb{C} A

T

T

C

NOTICE

IMPORTANT—READ CAREFULLY: THIS COMMITMENT IS AN OFFER TO ISSUE ONE OR MORE TITLE INSURANCE POLICIES. ALL CLAIMS OR REMEDIES SOUGHT AGAINST THE COMPANY INVOLVING THE CONTENT OF THIS COMMITMENT OR THE POLICY MUST BE BASED SOLELY IN CONTRACT.

THIS COMMITMENT IS NOT AN ABSTRACT OF TITLE, REPORT OF THE CONDITION OF TITLE, LEGAL OPINION, OPINION OF TITLE, OR OTHER REPRESENTATION OF THE STATUS OF TITLE. THE PROCEDURES USED BY THE COMPANY TO DETERMINE INSURABILITY OF THE TITLE, INCLUDING ANY SEARCH AND EXAMINATION, ARE PROPRIETARY TO THE COMPANY, WERE PERFORMED SOLELY FOR THE BENEFIT OF THE COMPANY, AND CREATE NO EXTRACONTRACTUAL LIABILITY TO ANY PERSON, INCLUDING A PROPOSED INSURED.

THE COMPANY'S OBLIGATION UNDER THIS COMMITMENT IS TO ISSUE A POLICY TO A PROPOSED INSURED IDENTIFIED IN SCHEDULE A IN ACCORDANCE WITH THE TERMS AND PROVISIONS OF THIS COMMITMENT. THE COMPANY HAS NO LIABILITY OR OBLIGATION INVOLVING THE CONTENT OF THIS COMMITMENT TO ANY OTHER PERSON.

COMMITMENT TO ISSUE POLICY

Subject to the Notice; Schedule B, Part I—Requirements; Schedule B, Part II—Exceptions; and the Commitment Conditions, CATIC, a Corporation (the "Company"), commits to issue the Policy according to the terms and provisions of this Commitment. This Commitment is effective as of the Commitment Date shown in Schedule A for each Policy described in Schedule A, only when the Company has entered in Schedule A both the specified dollar amount as the Proposed Policy Amount and the name of the Proposed Insured.

If all of the Schedule B, Part I—Requirements have not been met within six months after the Commitment Date, this Commitment terminates and the Company's liability and obligation end.

This page is only a part of a 2016 ALTA® Commitment for Title Insurance issued by CATIC. This Commitment is not valid without the Notice; the Commitment to Issue Policy; the Commitment Conditions; Schedule A; Schedule B, Part I—Requirements; Schedule B, Part II—Exceptions; and a countersignature by the Company or its issuing agent that may be in electronic form.



 \mathbf{C}

A

T

I

C

COMMITMENT CONDITIONS

1. DEFINITIONS

- (a) "Knowledge" or "Known": Actual or imputed knowledge, but not constructive notice imparted by the Public Records.
- "Land": The land described in Schedule A and affixed improvements that by law constitute real property. The term "Land" does not include any property beyond the lines of the area described in Schedule A, nor any right, title, interest, estate, or easement in abutting streets, roads, avenues, alleys, lanes, ways, or waterways, but this does not modify or limit the extent that a right of access to and from the Land is to be insured by the Policy.
- (c) "Mortgage": A mortgage, deed of trust, or other security instrument, including one evidenced by electronic means authorized by law.
- (d) "Policy": Each contract of title insurance, in a form adopted by the American Land Title Association, issued or to be issued by the Company pursuant to this Commitment.
- (e) "Proposed Insured": Each person identified in Schedule A as the Proposed Insured of each Policy to be issued pursuant to this Commitment.
- (f) "Proposed Policy Amount": Each dollar amount specified in Schedule A as the Proposed Policy Amount of each Policy to be issued pursuant to this Commitment.
- (g) "Public Records": Records established under state statutes at the Commitment Date for the purpose of imparting constructive notice of matters relating to real property to purchasers for value and without Knowledge.
- (h) "Title": The estate or interest described in Schedule A.
- 2. If all of the Schedule B, Part I—Requirements have not been met within the time period specified in the Commitment to Issue Policy, this Commitment terminates and the Company's liability and obligation end.
- 3. The Company's liability and obligation is limited by and this Commitment is not valid without:
 - (a) the Notice;
 - (b) the Commitment to Issue Policy;
 - (c) the Commitment Conditions;
 - (d) Schedule A;
 - (e) Schedule B, Part I—Requirements;
 - (f) Schedule B, Part II—Exceptions; and

Copyright 2006-2016 American Land Title Association. All rights reserved. The use of this Form (or any derivative thereof) is restricted to ALTA licensees and ALTA members in good standing as of the date of use. All other uses are prohibited.

Reprinted under license from the American Land Title Association.

(g) a counter-signature by the Company or its issuing agent that may be in electronic form.

4. COMPANY'S RIGHT TO AMEND

The Company may amend this Commitment at any time. If the Company amends this Commitment to add a

This page is only a part of a 2016 ALTA® Commitment for Title Insurance issued by CATIC. This Commitment is not valid without the Notice; the Commitment to Issue Policy; the Commitment Conditions; Schedule A; Schedule B, Part I—Requirements; Schedule B, Part II—Exceptions; and a countersignature by the Company or its issuing agent that may be in electronic form.



C A T I C

defect, lien, encumbrance, adverse claim, or other matter recorded in the Public Records prior to the Commitment Date, any liability of the Company is limited by Commitment Condition 5. The Company shall not be liable for any other amendment to this Commitment.

5. LIMITATIONS OF LIABILITY

- (a) The Company's liability under Commitment Condition 4 is limited to the Proposed Insured's actual expense incurred in the interval between the Company's delivery to the Proposed Insured of the Commitment and the delivery of the amended Commitment, resulting from the Proposed Insured's good faith reliance to:
 - (i) comply with the Schedule B, Part I—Requirements;
 - (ii) eliminate, with the Company's written consent, any Schedule B, Part II—Exceptions; or
 - (iii) acquire the Title or create the Mortgage covered by this Commitment.
- (b) The Company shall not be liable under Commitment Condition 5(a) if the Proposed Insured requested the amendment or had Knowledge of the matter and did not notify the Company about it in writing.
- (c) The Company will have liability under Commitment Condition 4 only if the Proposed Insured would not have incurred the expense had the Commitment included the added matter when the Commitment was first delivered to the Proposed Insured.
- (d) The Company's liability shall not exceed the lesser of the Proposed Insured's actual expense incurred in good faith and described in Commitment Conditions 5(a)(i) through 5(a)(iii) or the Proposed Policy Amount.
- (e) The Company shall not be liable for the content of the Transaction Identification Data, if any.
- (f) In no event shall the Company be obligated to issue the Policy referred to in this Commitment unless all of the Schedule B, Part I—Requirements have been met to the satisfaction of the Company.
- (g) In any event, the Company's liability is limited by the terms and provisions of the Policy.

6. LIABILITY OF THE COMPANY MUST BE BASED ON THIS COMMITMENT

- (a) Only a Proposed Insured identified in Schedule A, and no other person, may make a claim under this Commitment.
- (b) Any claim must be based in contract and must be restricted solely to the terms and provisions of this Commitment.
- (c) Until the Policy is issued, this Commitment, as last revised, is the exclusive and entire agreement between the parties with respect to the subject matter of this Commitment and supersedes all prior commitment negotiations, representations, and proposals of any kind, whether written or oral, express or implied relating to the subject matter of this Commitment.
- (d) The deletion or modification of any Schedule B, Part II—Exception does not constitute an agreement or obligation to provide coverage beyond the terms and provisions of this Commitment or the Policy.
- (e) Any amendment or endorsement to this Commitment must be in writing and authenticated by a person

This page is only a part of a 2016 ALTA® Commitment for Title Insurance issued by CATIC. This Commitment is not valid without the Notice; the Commitment to Issue Policy; the Commitment Conditions; Schedule A; Schedule B, Part I—Requirements; Schedule B, Part II—Exceptions; and a counter-signature by the Company or its issuing agent that may be in electronic form.

AMERICA EAND THE ANNOTATIO

C A T C

authorized by the Company.

(f) When the Policy is issued, all liability and obligation under this Commitment will end and the Company's only liability will be under the Policy.

7. IF THIS COMMITMENT HAS BEEN ISSUED BY AN ISSUING AGENT

The issuing agent is the Company's agent only for the limited purpose of issuing title insurance commitments and policies. The issuing agent is not the Company's agent for the purpose of providing closing or settlement services.

8. PRO-FORMA POLICY

The Company may provide, at the request of a Proposed Insured, a pro-forma policy illustrating the coverage that the Company may provide. A pro-forma policy neither reflects the status of Title at the time that the pro-forma policy is delivered to a Proposed Insured, nor is it a commitment to insure.

9. ARBITRATION

The Policy contains an arbitration clause. All arbitrable matters when the Proposed Policy Amount is \$2,000,000 or less shall be arbitrated at the option of either the Company or the Proposed Insured as the exclusive remedy of the parties. A Proposed Insured may review a copy of the arbitration rules at http://www.alta.org/arbitration>.

CATIC

Ву

JAMES M. CZAPIGA, PRESIDENT

This page is only a part of a 2016 ALTA® Commitment for Title Insurance issued by CATIC. This Commitment is not valid without the Notice; the Commitment to Issue Policy; the Commitment Conditions; Schedule A; Schedule B, Part I—Requirements; Schedule B, Part II—Exceptions; and a counter-signature by the Company or its issuing agent that may be in electronic form.



366 WEST ST

Location 366 WEST ST

Mblu 23//36//

Owner VANCOUR WESLEY R

Assessment \$149,400

Appraisal \$213,400

PID 182

Building Count

Current Value

	Appraisal	
	Valuation Year	Total
2018		\$213,400
	Assessment	
	Valuation Year	Total
2018		\$149,400

Owner of Record

Owner

VANCOUR WESLEY R

Co-Owner

Address

366 WEST ST

BOLTON, CT 06043

Sale Price

\$190,000

Certificate

salemaster

Book & Page

142/304

_ _ _

.

Sale Date

02/03/2009

Instrument

00

Ownership History

Ownership History											
Owner	Sale Price	Certificate	Book & Page	Instrument Sale							
VANCOUR WESLEY R	\$190,000	salemaster	142/304	00	02/03/2009						

Building Information

Building 1 : Section 1

Year Built:

1969

Living Area:

1,688


Building Percent Good:

-50

Danding Fercent C								
Building Attributes								
Fie	ld	Description						
Style		Raised Ranch						

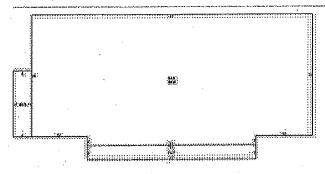
Model	Residential
Grade:	В-
Stories	1
Occupancy	A state of the sta
Exterior Wall 1	Vinyl Siding
Exterior Wall 2	The Part of the Pa
Roof Structure	Gable
Roof Cover	Asphalt
Interior Wall 1	Drywall
Interior Wall 2	na hand a spellfordel (historia supelblane hans is in huma broporen, mis pen mis hima as septifficially as independentials, the
Interior Fir 1	Hardwood
Bath Floors	
Heat Fuel	Gas
Heat Type:	Hot Water
AC Percent	100
Total Bedrooms:	2 Bedrooms
Full Bthrms:	2
Half Baths:	1
Extra Fixtures	
Total Rooms:	7
Num Kitchens	1
Fireplace(s)	2
Wood Stoves	
Foundation	Concrete
Bsmt Gar(s)	2
SF Fin. Bsmt.	720
Fin Bsmt Qual	Average
Usrfld 300	
Usrfld 301	

Building Photo



(PhotoHandler.ashx?pld=182&bid=182)

Building Layout



(ParcelSketch.ashx?pld=182&bld=182)

Building Sub-Areas (sq ft) Lege						
Code	Code Description AS First Floor SM Basement	Gross Area	Living Area			
BAS	First Floor	1,688	1,688			
BSM	Basement	1,632	0			
FOP	Open Porch	108	0			
		3,428	1,688			

Extra Features

	Extra Features		<u>Legend</u>
	The state of the s)	
	No Data for Extra Features		*

Land

Land	Use
------	-----

Zone R-1

Land Line Valuation

Size (Acres)

2.75

Depth

Assessed Value \$56,200

Outbuildings

,	OutbuildIngs <u>Legend</u>											
Code	Description	Sub Code	Sub Description	Size	Bldg#							
FGR1	Garage	FR	Frame	672.00 S.F.	1							
FOP	Porch			336.00 S.F.	1							

Valuation History

		and an account of the second s	Appraisal	
ANGULLI CENTRETHANIA	Al-Kathikishi 1984a- 2001 ga asil. Alikeeba i 1946 ah Amerika I Kabi i Indole	Valuation Year	9 - 19 - 19 - 19 - 19 - 19 - 19 - 19 -	Total
2019				\$213,400
2018				\$271,400

	Valuation Year		Total	•
2019	and many to make the second (1) (1) to be listed every more accorded. Will John William and a proper indicated by the first list of the first list and make in the first list list and make in the first list and make in the first list and	ecommonwearing and probability to print I serve for the Is 19th TT Committee and the contract of the contract	E promote in the Annie A	\$149,400
2018				\$190,000

(c) 2021 Vision Government Solutions, Inc. All rights reserved.

• Cann. HIGHTOGE. Suspend or growngu-

VOL. 166 PAGE 113

CERTIFICATE OF ATTACHMENT OF REAL ESTATE

Tim Poloski

Connecticut State Marshal 38 Risley Road Vernon, CT 06066

(860) 508-6566

STATE OF CONNECTICUT

ss: Bolton

August 13, 2014

TOLLAND COUNTY

This may certify that I have this day, by virtue of a court order issued by Judge Sferrazza and to me directed and delivered, returnable to the Superior Court for the Judicial District of Tolland.

In Favor of First New England Federal Credit Union, Plaintiff

Against Wesley Vancour, Defendant

And in which writ, \$16,000.00, (Sixteen Thousand Dollars and Zero Cents), damages and costs of suit are claimed, made an attachment of all the right, title and interest of said defendant, Wesley Vancour. In and to certain tract or parcel of land, with all the buildings thereon, lying in said Town of Bolton and bounded and described as follows, to wit:

A certain parcel of land with the buildings thereon known and designated as Parcel #1: on a map entitled Anderson Acres Property Mapped for Oscar Anderson Conn. Highway Route 85 Bolton, Conn. Scale 1" equals 200' Feb. 17, 1969 Griswold Engineering, Inc.

Parcel #1 is more particularly hounded and described as follows: Starting at a point on Conn. Highway Route 85 Four Hundred Fifty (450) feet north of the Northwest corner bound of Jand of Robert W. & Catherine H. Pelerson the line runs North Two Hundred (200) feet along Route 85 to the Southwest corner of land of Fred Luck; thence east along the land of said Fred Luck Six Hundred (600) feet to a bound; thence south along land of Grantor Two Hundred (200) feet to a bound; thence West along land of said Grantor Six Hundred (600) feet to Conn. Highway Route 85, the point of beginning.

Being the same premises conveyed by Quit Claim Deed to Florence Vancour from Wesley E. Vancour dated December 28, 1987 and recorded in Volume 66 at Page 233 of the Bolton Land Records.

AUG 1 3 2014

RECEIVED FOR RECORD AT (0: ZO A)

ASST:TOWN CLERK

ATTEST:

Tim Poloski State Marshal

VOL. 142 PAGE 305

Return Address:

Golas, Golas & Golas, P.C. 945 Main Street, Suite 306 Manchester, CT 06040

MORTGAGE DEED

TO ALL PEOPLE TO WHOM THESE PRESENT SHALL COME, GREETING:

KNOW YE, That I, WESLEY R. VANCOUR of the Town of Bolton, County of Tolland and State of Connecticut in consideration of ONE HUNDRED NINETY THOUSAND and 00/100 DOLLARS (\$190,000.00) received to the full satisfaction from ROBERT THRALL, of 10 Briggs Drive, Ormond Beach, Florida 32176, do hereby grant to the said, ROBERT THRALL, or to his heirs, successors and assigns, with MORTGAGE COVENANTS, the following described real property known 366 West Street, Bolton, Connecticut 06043 as more particularly described on SCHEDULE A attached hereto.

To Have and to Hold, the above granted and bargained premises, with appurtenances thereof, unto them the said grantee his heirs, successors, and assigns forever, to them and their own proper use and behoof. And also, the said granter does for himself and their heirs, executors, administrators and successors, covenant with the said grantee, his heirs, successors and assigns, that at and until the ensealing of these presents, I am well seized of the premises, as a good indefeasible estate in FEE SIMPLE; and have good right to bargain and sell the same in manner and form as is above written and that same is free from all encumbrances whatsoever, except as hereinbefore mentioned.

And Furthermore, the Grantor, binds himself, and his heirs, successors and assigns forever to Warrant and Defend the premises hereby conveyed to the Grantee and his heirs, successors and assigns against all claims and demands whatsoever, except as herein stated.

The condition of this Deed is such, that whereas the Grantors are justly indebted to the grantee in the sum of ONE HUNDRED NINETY THOUSAND and 00/100 DOLLARS (\$190,000.00), as evidenced by a Promissory Note in that amount, of even date herewith payable to the order of the Grantee.

Said mortgage is not assignable or transferable.

If said note shall be well and truly paid according to the tenor and purport, then this deed shall be void, otherwise to remain in full force and effect.

IN WITNESS WHEREOF, I. Wesley R. Vancour, has hereunto set my hand and seal this day of January, 2009.

Signed, sealed and delivered

In the presence of

Trestey its rancour

STATE OF CONNECTICUT)

COUNTY OF HARTFORD)

20,

On this 30th day of January, 2009, before me, the undersigned officer, personally appeared, Wesley R. Vancour, whose name is subscribed to the within instrument and acknowledged that he executed the same as his free act and deed before me.

David A. Golas II

Commissioner of the Superior Court

VOL. 142 PAGE 306

SCHEDULE A

a certain parcel of land known and designated as Parcel #1 on a map entitled Anderson Acres Property Mapped for Oscar Anderson Conn. Highway Route 85 Bolton Conn. Scale 1" = 200' Feb. 17, 1969 Griswold Engineering, Inc.

Parcel #1 is more particularly bounded and described as follows:

Starting at a point on Conn. Highway Route 85 Four Hundred Fifty (450) feet north of the Northwest corner bound of land of Robert W. & Catherine H. Peterson the line runs North Two Hundred (200) feet along Route 85 to the Southwest corner of land of Fred Luck; thence east along the land of said Fred Luck Six Hundred (600) feet to a bound; thence south along land of the Grantor Two Hundred (200) feet to a bound; thence West along land of said Grantor Six Hundred (600) feet to Conn. Highway Route 85, the point of beginning.

366 West Street Bolton, CT 06043

FEB 03 2009

RECEIVED FOR RECORD

9:16AM

AST TOWN CLERK

VAL 142 PAGE 304

Return to: Wesley Vencour 366 West Street Bolton, CT 06043

WARRANTY DEED – STATUTORY FORM (Individual)

I, FLORENCE VANCOUR, of the Town of Bolton, County of Tolland and State of Connecticut, hereinafter referred to as the Grantor, for the consideration of ONE HUNDRED NINETY THOUSAND and 00/100 (\$190,000.00) DOLLARS paid, grant to WESLEY R. VANCOUR, of the Town of Manchester, County of Hartford and State of Connecticut, hereinafter referred to as the Grantee, with Warranty Covenants:

A certain parcel of land with the buildings thereon known and designated as Parcel #1 on a map entitled Anderson Acres Property Mapped for Oscar Anderson Conn. Highway Route 85 Bolton, Conn. Scale 1" equals 200' Feb. 17, 1969 Griswold Engineering, Inc.

Parcel #1 is more particularly bounded and described as follows: Starting at a point on Conn. Highway Route 85 Four Hundred Fifty (450) feet north of the Northwest corner bound of land of Robert W. & Catherine H. Peterson the line runs North Two Hundred (200) feet along Route 85 to the Southwest corner of land of Fred Luck; thence east along the land of said Fred Luck Six Hundred (600) feet to a bound; thence south along land of Grantor Two Hundred (200) feet to a bound; thence West along land of said Grantor Six Hundred (600) feet to Conn. Highway Route 85, the point of beginning.

Being the same premises conveyed by Quit Claim Deed to Florence Vancour from Wesley E. Vancour dated December 28, 1987 and recorded in Volume 66 at Page 233 of the Bolton Land Records.

Said premises are conveyed together with and subject to any and all provisions of any ordinance, municipal regulation or public or private law; and taxes on the List of October 1, 2008 due and payable to the Town of Bolton, which taxes the Grantee herein assumes and agrees to pay.

Signed this) 30 day of January, 2009

(witness) Reply 5 Retrore

(witness) Ari d Ar. Gally 5 Rel

STATE OF CONNECTICUT)

January 30, 2009

PERSONALLY APPEARED, FLORENCE VANCOUR, before me and she acknowledged the signing of this instrument to be her free act and deed/)

VERNET - HETPORE

Commissioner of the Superior Court

SON LOCALS LITS.

COUNTY OF HARTFORD

FEB 03 2009

9:15Am

and Aut TOWN CLERK

Description 366 West Street, Bolton

A certain parcel of land with the buildings thereon known and designated as Parcel #1 on a map entitled Anderson Acres Property Mapped for Oscar Anderson Conn. Highway Route 85 Bolton, Conn. Scale 1" equals 200' Feb. 17, 1969 Griswold Engineering, Inc.

Parcel #1 is more particularly bounded and described as follows: Starting at a point on Conn, Highway Route 85 Four Hundred Fifty (450) feet north of the Northwest corner bound of land of Robert W. & Catherine H. Peterson the line runs North Two Hundred (200) feet along Route 85 to the Southwest corner of land of Fred Luck; thence east along the land of said Fred Luck Six Hundred (600) feet to a bound; thence south along land of Grantor Two Hundred (200) feet to a bound; thence West along land of said Grantor Six Hundred (600) feet to Conn. Highway Route 85, the point of beginning.



M

0 BILL(S) - \$0.00

Home Shopping Cart Checkout

TAX BILLS

**************************************	 TAXPAYER INFORMATION	•
311.#	2019-1-0002099 (REAL ESTATE) Gross Assessment	149,400
Unique ID	10000182 Exemptions	0
District	District: S Net Assessment	149,400
Name	 VANCOUR WESLEY R Town Mill Rate	38.86
Care Of		
Address		
Property Location	 366 WEST ST	
MBL	23 36 Town Benefit	0.00
Volume & Page	 Elderly Benefit (C)	0.00

BILL INFORMATION AS OF 03/29/2021

Installment											<u>Due</u>	Date		Town		Total Due	100		
#1	1.)										07/0	1/2020		\$5,805.68		Tax/Princ/	Bint Due		
#2				rhadina factor				,				***************************************	 	and the property of the last o		Interest D	ue	٠	
#3	7. A.	1.4.4		Takes week	and the second	Wase Review Works		7.0000		Americ 444-424		The state of the s	 en accemica person	,,,,,,,,,,	Carrier Angles Commenced Services	Lien Due			
#4			***************************************				THE PERSON NAMED IN		- AND MINES			and the same of	 anitra attenda attend	The state of the s	and the Mill Angel Spring Str. Af	Fee Due		\$	
Adjustment	•				7.7.1								 	\$0.00		Total Due	Now		
Total														\$5,805.68					
Total payme	nts as	of 03/	29/207	21		*********	,,,,,,,,,,,,,,,,,,,,,,,,,,,,,,,,,,,,,,,				********		 .,	\$5,805.68	***************************************		1		

PAY DATE TY	YPE	TAX/PRINCIPAL	INTEREST	LIEN	FEE	TOTAL
	PAY	\$5,805.68	\$0.00	\$0.00	\$0.00	\$5,805.68

Total Payments made to taxes in 2020: \$5,805.68

This is not a tax form, contact your financial advisor for information regarding tax reporting.

Back To Search Result

Download PDF

View original tax bill

View All Bills

\$0.00 \$0.00 \$0.00 \$0.00 \$0.00

Disclaimer | Terms And Conditions | Privacy Policy | Contact

Powered By Quality Data Service, Inc. ©2021 59747 visitors



101 Corporate Place, Rocky Hill, CT 06067

Date: 3/29/2021

Agent No.

004182 (M)

Blackwell & Spadaccini, LLC 158 East Center Street Manchester, CT 06040

Invoice No.:

TR01488227

Property Address:

366 West Street, Bolton, CT

Client/File Name:

O'Neil, Caitlin M.

Ordered By:

Arlene LeRoy 3/23/2021

Date Ordered:

Search Delivered:

3/29/2021

Search Fee: Copy Charges: \$100.00 \$0.00

Probate Search Fee:

\$0.00

Foreclosure Search Fee:

\$0.00

Municipal Search Fee:

\$0.00

Error! Reference source not found.

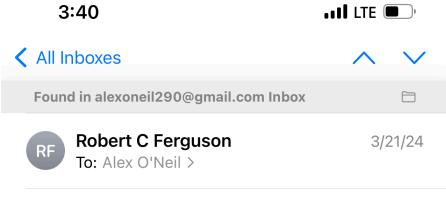
TOTAL DUE CATIC:

\$100.00

Please return a copy of this Invoice with your remittance OR note the above Invoice No. on your payment

We would greatly appreciate prompt payment of this fee, as we have already paid for the work performed on your behalf.

If you have any questions, please contact us at 800-842-2216 or email TitleServices@catic.com. Thank you for using CATIC. We appreciate your business.



RE: 366 west st

Alex,

After review of your proposed addition, We will require you to have the utility pole relocated/ removed at customer expense.

The electric service that serve the house will also need to be relocated.

We may be able to use the other pole on the site for this. If this project move forward . I will review in more detail. Thanks.

----Original Message----

From: Alex O'Neil <<u>alexoneil290@gmail.com</u>>
Sent: Wednesday, March 20, 2024 2:37 PM

To: Ferguson, Robert C

<robert.ferguson@eversource.com>

Subject: 366 west st

EVERSOURCE IT NOTICE – EXTERNAL EMAIL SENDER **** Don't be quick to click! **** Do not click on links or attachments if sender is unknown or if the email is unexpected from someone you know, and never provide a user ID or password.

Papart quanicious amaila by calcating (Danart