BOLTON PLANNING & ZONING COMMISSION

Regular Meeting 7:30 p.m., Wednesday, May 11, 2022 Virtual Minutes & Motions

Members Present: Chairman Tom Manning, Vice Chairman James Cropley, Brittany Clark, Arlene Fiano, Jeremy Flick, Thomas Robbins, Jeffrey Scala, and Alternate Tom Crockett

Members Excused: Alternates Rodney Fournier and Kawan Gordon

Staff Present: Patrice Carson, AICP, Consulting Director of Community Development, Mike D'Amato, Interim Zoning Enforcement Officer, and Yvonne Filip, Recording Secretary.

Others Present: Ed Grace, Gregg Fedus, Matt Mecca, John Kopec, Dan O'Neill, Asif Choudhry, Andrew Bushnell, David Madden, Glenn Martin, Attorney Curtis Roggi, Jackie Steele, Paul Badeau, Deborah Livingston.

1. Call to Order: T. Manning called the meeting to order at 7:33 p.m. A. Fiano did not listen to the recording of the last meeting; J. Flick did listen to the recording.

2. Approval of Minutes: April 13, 2022, Regular Meeting Minutes

Correction: Page 1, item 4, third paragraph, second sentence – change to read "T. Manning has been working with Desegregate CT on his own.".

- **J. Cropley moved** to approve the minutes of the April 13, 2022, Regular Meeting as amended.
- **J. Scala seconded**. Vote: 7-0-0. Motion passed.
- **3. Residents' Forum**: No one present wished to speak on a non-agenda item.

4. Staff Reports

- P. Carson reported:
- Has been working on the two applications on the agenda this evening.
- The BOS approved the Affordable Housing Plan at their last meeting. PZC should look to start the process to include it in the POCD.
- M. D-Amato reported:
- Has been wrapping up the Affordable Housing Plan with the intern.
- Working on continuing correction of Zoning Violations.
- J. Cropley: What is the status of the property on Boston Turnpike? M. D'Amato: Information was sent to the owner regarding expectations with deadlines. They did meet the first deadline. They asked about a modification and what the PZC may be willing to consider. The owner provided a rendering of the proposed stanchions for the bunker. He is working with a fence company for the sliding gate. M. D'Amato will follow up with a phone call on Friday but this seems to be moving in the right direction.
- T. Manning Is the Affordable Housing Plan available online. P. Carson: That is the next step; to file with the Town Clerk and get it posted online.

220511 PZC Minutes.docx Page 1 of 7

- 5. Public Hearings (begin at 7:45 p.m.)
- a. Continuation: Special Permit Application for Gas Station/Convenience Store, 271 Hop River Road, Nathaniel Fleming (#PL-22-2)
- P. Carson read the public notice into the record. Gregg Fedus, Fedus Engineering, was present representing the owner. Owner Asif Choudhry was also present. Debbie Livingston, Chairman of the Bolton Land Trust, was also on the call.
- G. Fedus: A letter in response to the May 8, 2022, staff comments has been submitted on May 11, 2022. The owner agrees with most of the comments and is willing to submit an updated plan. The owner has agreed to create a path that connects the convenience store to the Hop River Trail south of the property. A waiver is no longer being requested for unpaved parking; a pervious pavement will be used. Staff is comfortable with the porous pavements as long as maintenance of the surface is kept up-to-date. Wood rail guardrails are proposed on the edge of the pavement instead of bollards. Light posts will be set behind the guardrail. The owner wants to keep the light pole on the corner near Route 6 for safety reasons. A shield can be added in the back of the fixture to keep all light spillage on the property. The "proposed billboard light" will be removed they do not intend to add any lights to the billboard that don't already exist. The sign light that was proposed is being eliminated; we are staying with the existing set up. The dumpster on the plan and detail will be revised to show two dumpsters, one for trash and one for cardboard, in an 8' x 16' area.
- P. Carson: The rear elevation of the store was changed to match the front as requested making it a more inviting entrance. A drive-through window and queuing were added to the plans in case they want to add a business. The queuing will hold 13 15 vehicles. The Fire Chief did approve the access for fire apparatus.
- J. Scala: There is no need to change the drainage calculation with the change in the parking surface? G. Fedus: That is correct as the porous pavement will allow infiltration. J. Scala: For the record, G. Fedus is the licensed engineer who stamped the drawings.
- T. Manning is pleased with the willingness to make a connection to the walking trail. He knows this will not be the easiest thing to do and he is pleased that will happened.

There was no public comment.

- **J. Scala moved** to close the public hearing on Special Permit Application for Gas Station/Convenience Store, 271 Hop River Road, Nathaniel Fleming (#PL-22-2). **J. Cropley seconded**. Vote: 7-0-0. Motion passed.
- b. Special Permit Application for Veterinary Hospital/Veterinary Emergency Care, 233 Boston Turnpike & 12 Williams Road (Bolton Vet), Veterinarians of Eastern Connecticut LLC (#PL-22-3)
- P. Carson read the public notice into the record. Attorney Curt Roggi, was present, representing the Veterinarians of Eastern CT (Bolton Vet). The vet wants to build a new hospital across the street from the current location. They are seeking two small waivers. The new location will be on the corner of Williams Road and Boston Turnpike. The area is made up of two parcels of

220511 PZC Minutes.docx Page 2 of 7

land that will be put together to create a 5.17 acre lot. 233 Boston Turnpike is in the GMUIZ and aquifer zones; 12 Williams Road is in the R1 zone. The new hospital of 31,187 square feet will be a three story building that includes a basement level. A landscaping plan is included. Also present with Atty. Roggi is Ed Grace, President of Bolton Vet, Dave Madden, the project architect, Andrew Bushnell, Engineer, and Dan O'Neill, traffic engineer.

Ed Grace: Bolton Vet was founded in 1953 making this our 70th year in town. The current facility was built in 1974 with five vets providing service. The vet has grown to 22 vets and two to three times that in staff positions; we have outgrown the facility. We want to continue what we are doing with more room for staff and the clients. We will not be creating a new business but expanding to better serve our clients doing what we do now. We like being in Bolton and we are lucky to have this parcel available. T. Crockett: Is there a plan to use the existing building? E. Grace: No, not sure but suspects it will be sold; it is 48 years old.

D. Madden: He is the project manager for a group of architects working on the project. He has been involved with the project from the beginning. The entrance driveway will be on Williams Road away from the intersection. The building will be Colonial style, handicapped accessible, and has an elevator. The vinyl windows will have shutters and the retaining walls will have a stone veneer as will the dumpster enclosure. Colors to be used are earth tones and warm grays with spots of bright colors.

T. Manning: The exterior is everything we hope for in commercial design in Bolton. J. Scala: Has the fire department looked at this and have they obtained public health approval?

Andrew Bushell, Bushnell Associates: Suzanne Choate was the professional for the drainage plan. We came to the PZC in the July/August 2021 for a preliminary discussion. The biggest change was the acquisition of the Williams Road parcel of 1.16 acres. This gave the project more space and the detention basin was spread out. One of the well sites was moved away from the building to allow for more space for the loading zone. The Williams Road parcel has a residential house that will be removed and a shed that will be retained. The grade will be less steep coming into the site. The client's entrance will be at the south and east end. The northerly end will be the employee and service entrance. Potential shown for future parking expansion. One hundred parking spaces is a good number to meet the need and the Bolton regulations.

Storm water from the westerly side of the building is going into underground infiltrators. The soil is quite good for Bolton. The remaining water from easterly side and most of the parking area will be collected to a series of pipes connected to catch basins going into a water quality unit and then discharge into the detention basin on the south end. The basin has been sized to accommodate the build out of the future parking. This water will sheet flow into the basin for pretreatment. The discharge point is the system of catch basins on Williams Road. The erosion and sediment control silt fence will be down gradient of the construction area and areas of disturbance and will have continuous maintenance during the duration of the project. It will be kept in place until there is a good grass surface. A tracking pad is shown and there will be dust control. Natural gas for the heat and emergency generator source will come in from Boston Turnpike. The generator enclosure will be made to match the building. Utilities will be coming from Williams Road and underground from pole. Sanitary sewer from BLRWPCA will be used. They approved the connection on condition of the public hearing. Bolton Vet will be purchasing five ADUs. Water will be from one or two wells. This will be a community water system as

220511 PZC Minutes.docx Page 3 of 7

determined by the Department of Public Health. The State Archeologist was contacted. The wood turtle was found in the DEEP Natural Diversity Database for this area. DEEP gave recommendations on what should be done if they are seen on the site. The lighting plan was reviewed and approved. The turning radii was shown using the Bolton FD tower truck.

J. Scala: Does DPH look at the wells around this to see if there is an affect? A. Bushnell: Yes, we are doing 10 gallons per minute and will have storage tanks using ~1,000 gallons per day. J. Scala: Does BLRWPCA have issues with the animals? A. Bushnell: There will be a pet hair trap. There is no concern about fluids from surgery; they are on sewer now. E. Grace: Nothing goes into the sewer for fecal or blood. There is no crematorium on site.

Glenn Martin: The landscaping plan includes shade trees in the parking areas and screening along Williams Road. The infiltration basin will be seeded with wildflower seed mixes. There will be a screen of evergreens/shrubs for the adjacent properties to the south. The landscaping will be professionally maintained. All proposed plantings are native or non-invasive.

J. Flick: There will be no kennels, correct? D. Madden: There will be no exterior kennels. There will be a couple of areas to take dogs out to relieve themselves. There will be a dog yard to the west and a dog area in the southeast corner. No dogs will be staying outside for a long period of time. There will be no barking or noise.

Dan O'Neill, Traffic Engineer from Fuss & O'Neill: Traffic-wise the size of the building may be different but operationally there will be the same amount of traffic now with a slight change of where that is happening. The driveway is designed to handle the amount of traffic, the trip distribution, and that cars can enter and exit safely. We look at the morning and afternoon rush hours. The morning peak hours for traffic are 6:00am to 8:00am with this facility opening after those peak hours. There will be 17 trips from staff arriving during that peak but not clients. The afternoon peak has about 44 trips between clients and staff. Typically, if you have fewer than 50 trips added, the State does not need to hear about it. A speed study was done on Williams Road; traffic travels about 43 mph on that roadway. The sight distance needed at that speed is about 463' looking to the left and 470' looking to the right. On the left we will have well over 500' and 380' to the intersection on the right but cars are turning so they would not be at 43 mph. Our change in location is not going to change anything on Boston Turnpike. Traffic can safely be accommodated with the current roadway system.

<u>Jackie Steele, 21 Williams Road</u>: Has lived on Williams Road for 23 years and is concerned about the entrance on Williams Road. The road is narrow and the driveway is across from one for Simonize which is typically gated off. School buses have trouble passing. There will be a traffic impact. D. O'Neill: People going to the facility now will not change that much. People will be able to see when entering or exiting the driveway. The mileage for Williams Road is 25 mph but people are traveling at an average of 43 mph. The conflict points are minimal.

A. Fiano: Regarding the wood turtles – curbing and other permanent structures can be turtle friendly. Bolton Vet should be even more aware of possible impact to the wood turtles after construction and how the facility can impact their habitat. Also, Williams Road is posted with a request that no large trucks use this road. Can PZC have peace of mind that large trucks will enter the site from Route 44 and not from Bolton Center Road? P. Carson: PZC can condition that delivery trucks should come in and out of Route 44. C. Roggi: He does not think the

220511 PZC Minutes.docx Page 4 of 7

owners would have a problem with that and that would include construction trucks. E. Grace: It is not a problem to tell the project manager where construction trucks should enter and we can absolutely tell delivery trucks to use Route 44. We do not have a ton of product coming in.

- J. Scala: When do you anticipate breaking ground once approvals are given? D. Madden: Within a month or two of approval. E. Grace: Our original goal was to get rolling on it in this construction season. J. Scala: The effort of the team certainly shows. C. Roggi: A written narrative was submitted with the last page being very specific of what we need.
- **J. Cropley moved** to close the public hearing on Special Permit Application for Gas Station/Convenience Store, 271 Hop River Road, Nathaniel Fleming (#PL-22-2). **J. Scala seconded**. Vote: 7-0-0. Motion passed.

6. Old Business

- a. Discussion/Possible Decision: Special Permit Application for Gas Station/Convenience Store, 271 Hop River Road, Nathaniel Fleming (#PL-22-2)
- **T. Manning moved** to approve Nathaniel Fleming's Special Permit application for a gas station/convenience store with drive-thru window at 271 Hop River Road, application #PL-22-2, in accordance with the application and plans submitted as "Planning & Zoning Submission, 271 Hop River Road, Proposed Convenience Store, 271 Hop River Road, Bolton Connecticut" (6 sheets) dated: January 3, 2022, revised through 4/28/2022, Elevation Plans (3 sheets) dated: 06-15-21 which is conditioned on the following:
- 1. A copy of any required submission to the CTDOT shall be submitted to the Building Department.
- 2. This approval is subject to compliance with any comments or requirements of the Health District, Fire Marshal, Town Engineer, and Inland Wetlands Commission.
- 3. A Site Improvement Bond which includes Erosion & Sedimentation controls and a 20% contingency in the amount of \$275,780.00 shall be filed prior to the commencement of work on the site. Should items covered by this Bond not be constructed within a year from approval, an appropriate escalation factor shall be reviewed by the Town Engineer and applied if warranted.
- 4. An Erosion Control Bond of \$6,964.00 shall be posted as part of the permit process prior to any work commencing on the site.
- 5. Bollards to keep vehicles in the parking spaces shown in the southerly parking area behind the building shall be replaced with a wood guide rail and set back to allow for vehicle overhang and shown on the plans with a detail of the guide rail. The three light poles on the back edge of the pavement will also be shown on the plans as set back off the edge of pavement to allow for vehicle overhang.
- 6. The light pole closest to the western corner of the property will be modified to include an additional shield that will eliminate all spillage onto the neighboring property. The southerly light pole on the western property boundary will be moved further south and east along the curve in order to eliminate any spillage onto the adjoining property.
- 7. The dumpster pad and detail shall be revised to show one 8' x 16' enclosure for one trash and one cardboard dumpster.
- 8. The new light on the existing billboard shall be removed from the plans.
- 9. The proposed sign shall be removed from the plans and revised to reflect just the existing sign.

220511 PZC Minutes.docx Page 5 of 7

10. Since the property is undergoing remediation, the water system shall be provided with treatment to remove those potential remediation contaminants, and the system water will be tested for those contaminants pursuant to the remediation plan and results shall be provided to the CTDPH and EHHD.

The Planning and Zoning Commission finds with these conditions the plan meets the requirements of the Bolton Zoning Regulations.

- **J. Scala seconded.** T. Manning seated T. Crockett for A. Fiano. Vote: 7-0-0. Motion passed.
- b. Discussion/Possible Decision: Special Permit Application for Veterinary Hospital/Veterinary Emergency Care, 233 Boston Turnpike & 12 Williams Road (Bolton Vet), Veterinarians of Eastern Connecticut LLC (#PL-22-3)
- **T. Manning moved** to approve Veterinarians of Eastern Connecticut LLC's Preliminary Development Plan and Special Permit with Site Plan Review for a Veterinary Hospital/Veterinary Emergency Care at 233 Boston Turnpike & 12 Williams Road (Bolton Vet), application #PL-22-3, in accordance with the application and plans submitted as "Bolton Veterinary Hospital Site Plan/Special Permit, 233 Boston Turnpike (Route 44) Bolton, CT Parcel ID 2079" (13 sheets) dated: 3/21/22, revised through 05/11/22, and Exterior Renderings and Floor Plans, which is conditioned on the following:
- 1. A copy of any required submission to the CTDOT shall be submitted to the Building Department.
- 2. This approval is subject to compliance with any comments or requirements of the Health District, Fire Marshal, Town Engineer, Inland Wetlands Commission, and the BLRWPCA.
- 3. C-T2 Site Plan Truck Movement shows appropriate turning radii for a fire truck on the plans. Prior to final paving the Town will perform a drive thru with current fire apparatus to confirm effective transportation routes without obstruction as indicated on the C-T2 plan and any site adjustments needed will be corrected by the applicant.
- 4. Construction vehicles shall enter Williams Road from Boston Turnpike and not from Bolton Center Road. After construction is complete, the same condition shall apply to delivery vehicles serving the property.
- 5. A separate lot line reconfiguration plan and application to dissolve the property line between 233 Boston Turnpike and 12 Williams Road will need to be submitted, approved, and filed with the Town Clerk prior to the Town's execution of the final mylars for this application.
- 6. Construction of the dumpster enclosure shall be shown on the plans as masonry faced with stone veneer.
- 7. Cape Cod curbs shall be indicated on the plans wherever there is no sidewalk.
- 8. A Site Improvement Bond which includes a 20% contingency in the amount of \$683,393.00 shall be posted prior to the commencement of work on the site. Should items covered by this Bond not be constructed within a year from approval, an appropriate escalation factor shall be reviewed by the Town Engineer and applied if warranted.
- 9. An Erosion Control Bond of \$14,656.00 shall be posted as part of the permit process prior to any work commencing on the site.
- 10. Comply with conditions imposed by the BLRWPCA:
 - a. Purchase additional EDU's as determined by the BLRWPCA

220511 PZC Minutes.docx Page 6 of 7

- b. Apply for and gain approval for permits to connect to the existing sanitary sewer service lateral as approved by the BLRWPCA
- c. Pay all associated fees and post the required bonds for the sewer connection.
- d. Install a water meter to be read by a representative of BLRWPCA at or about the time of CO issuance and at intervals as determined by the BLRWPCA to monitor water usage

The Planning and Zoning Commission approves the following waivers requested by the applicant:

- 1. Waive Section 9.B.7a requiring the proposed building be located no greater than 25 feet from the street line along Williams Road.
- 2. Waive Section 15G requiring parking be located no closer than 50 feet to the front property line along Boston Turnpike.

The Planning and Zoning Commission finds with these conditions the plan meets the requirements of the Bolton Zoning Regulations.

Friendly amendment suggested by J. Scala and accepted by T. Manning: Item 10 should have subitems listed as "a., b., c., d.,".

- **J. Scala seconded**. T. Manning returned A. Fiano to voting status. Vote: 7-0-0. Motion passed.
- **c.** Other: There was none.

7. New Business:

a. Other

P. Carson: What kind of site plan will someone need to change the use of existing buildings on a property where they are not adding any structures? For parking, storage, etc., what level of survey or plan? T. Manning: Download a map from GIS and sketch on it. M. D'Amato: The proposal will need approval for the use. There will be no exterior changes. This will be a business place; the public are not coming and going. There is an A-2 Survey. J. Scala is okay with sketching on the survey map since the date of the map is not that old.

8. Correspondence: There was none.

10. Adjournment:

J. Cropley moved to adjourn the meeting at 9:55 p.m. **J. Flick seconded.** Vote: 7-0-0. Motion passed.

Respectfully Submitted,

<u>Yvonne B. Filip</u>

Yvonne B. Filip, Planning & Zoning Commission Recording Secretary

Please see minutes of subsequent meetings for approval of these minutes and any corrections hereto.

220511 PZC Minutes.docx Page 7 of 7

Planning Permit Applicant Location 837 BOSTON TPKE Randy Becker PL-22-4 **8602428586** BOLTON, CT 06043 @ randyb@pdsec.com **Permit Info Permit For Building Type** Special Permit Commercial or Industrial Construction or Commercial Addition **Development Title Occupancy Type Project Cost** Commercial 1500000 **Project Description** 12000 SQFT MANUFACTURING / WAREHOUSE Is this a modification of a previously approved application? No, this is a new application. **Additional Applicant Info Applicant Type Application Contact Name BILL JODICE** Other **Additional Project Info Legal Notice Date 1 Legal Notice Date 2 Existing Gross Sqft Proposed Gross Sqft** 12000 **Proposed Parking Spaces Existing Parking Spaces** 45 Total Acreage / Sqft **Linear Feet of Frontage** 480 45.27 **Distance to Town Line** Parcels Included in Project

Land Records: Vol.

MBL / Parcel ID

05 180 **Land Records: Page** 1042 **Construction Progress** Time Spent (hrs) **Construction Progress Setbacks Front Provided Front Required Back Required Back Provided** Left Required **Left Provided Right Required Right Provided Open Space Required Open Space Provided** Lot Coverage Required **Lot Coverage Provided Engineer Information Company Name Engineer Name** PDS ENGINEERING & CONSTRUCTION INC City Address 107 OLD WINDSOR ROAD **BLOOMFIELD State** Zip CT 06002 Registration # **Phone** 8602428586 **Insurance Expiration AOR Email** BILLJ@PDSEC.COM

Architect Information Company Name Architect Name PDS ENGINEEGING & CONSTRUCTION INC **License Expiration** Registration # **Address** City 107 OLD WINDSOR ROAD **BLOOMFIELD** State Zip CT 06002 **Phone Email** 8602428586 BILLJ@PDSEC.COM **AOR Attorney Info** Name **Address** City State Zip **Phone Email Contractors** Other Experts Retained by Applicant Title / Expertise Name RANDY BECKER P.E. **Address Phone No** 107 OLD WINDSOR ROAD 8602428586 **New Field**

Application Submission and Certification

I hereby certify that I am the owner of the record of the named property or that the proposed work is authorized by the owner of record and I have been authorized to make this application as agent, and we agree to conform to all applicable laws, regulations, and ordinances. All information contained within is true and accurate to the best of my knowledge.

Electronic Signature

true

Applicant Name

WILLIAM JODICE



Town of Bolton

222 BOLTON CENTER ROAD • BOLTON, CT 06043

BOLTON PLANNING AND ZONING COMMISSION

APPLICATION FOR SPECIAL PERMIT, SITE PLAN REVIEW OR MODIFICATION OF A PREVIOUSLY APPROVED APPLICATION

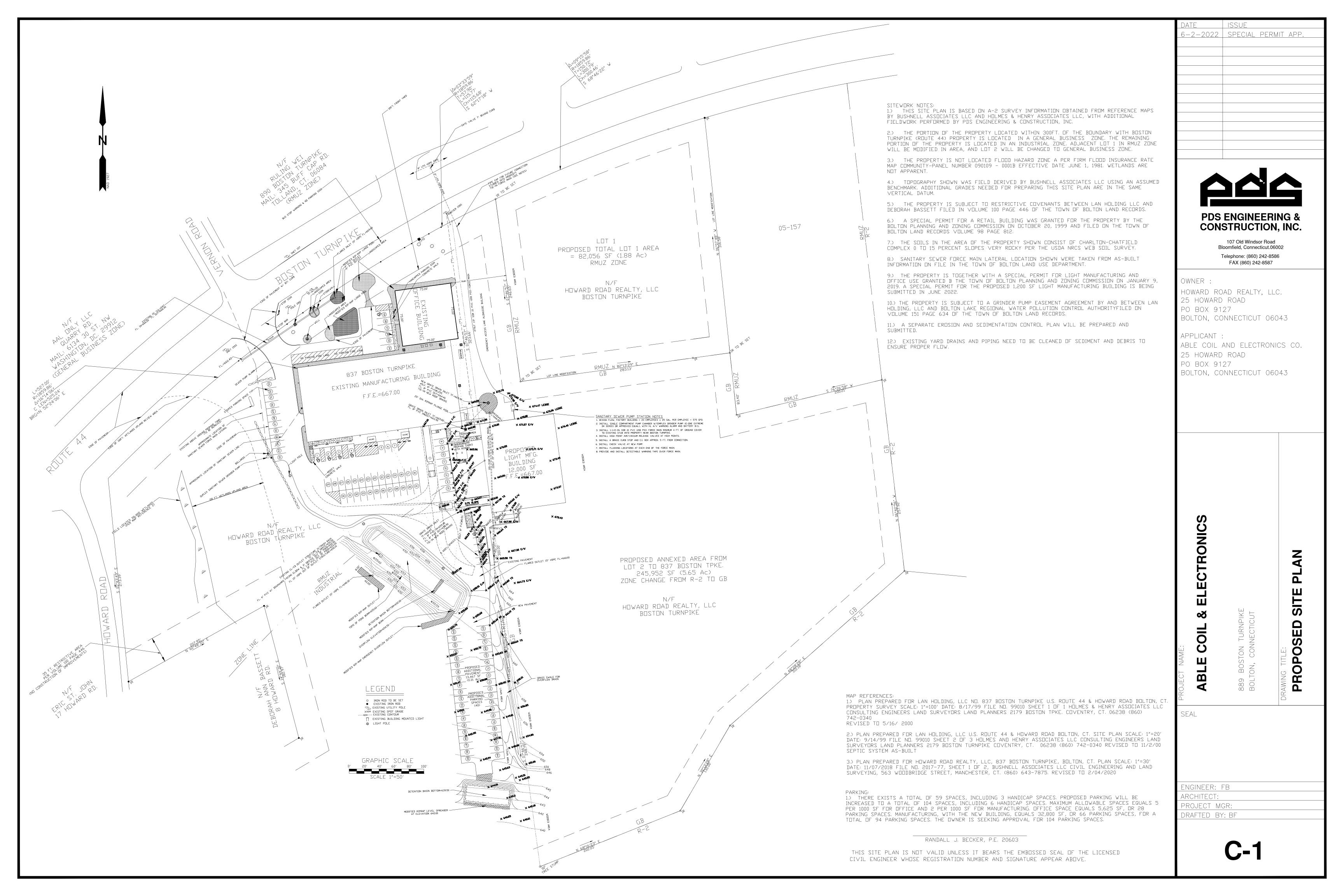
1.	Application Title: ABLE COIL AND ELECTRONICS CO. MANUFACTORING BUILDING/ WAREHOUSE			
2.				
	Special Permit ApplicationModification of an Approved Special Permit Application*			
	Site Plan Review ApplicationModification of an Approved Site Plan Review Application*			
	* The Commission may require a new application if the proposed modification significantly alters the previously approved			
	application.			
3.	Street Address of subject property 837 BOSTON TURNPIKE, BOLTON, CT 06043			
4.	Deed Reference (Bolton Land Records) Volume 180 Page 1042			
5.	Assessor's Records Reference: Map #; Block #Parcel / Lot # 159 / Lot 1 / Lot 2			
6.	Current zone(s) of subject property GB/IND/RMUZ/R-2 Acreage: 37.19 + 1.87 + 6.21			
	In Aquifer Protection District? YesNo			
8.	In FEMA Flood Area? Yes No			
9.	Wetlands Application Required? YesNo			
10.	Applicant(s) ABLE COIL AND ELECTRONICS CO. / PDS ENGINEERING & CONSTRUCTIO			
	Address 837 BOSTON TURNPIKE, BOLTON, CT Zip 06043			
	Phone # 860-646-5686 Fax # 860-646-5678 E-mail ablesales cablecoil . com			
11.	Owner(s) of subject property HOWARD ROAD REMITY, LIC			
	Address P.O. Box 9127/25 HOWARD ROAD, BOLTON, CT Zip 06043			
	Phone #			
2.	Official Contact / Representative regarding this Application: STEVEN K. ROCKEFELLER			
	Address P.O. Box 9127 / 25 HOWARD ROAD, BOLTON, CT Zip 06043			
	Phone # 860-646-5686 Fax # 860-646-5678 E-mail Srockefeller publicoil-com			

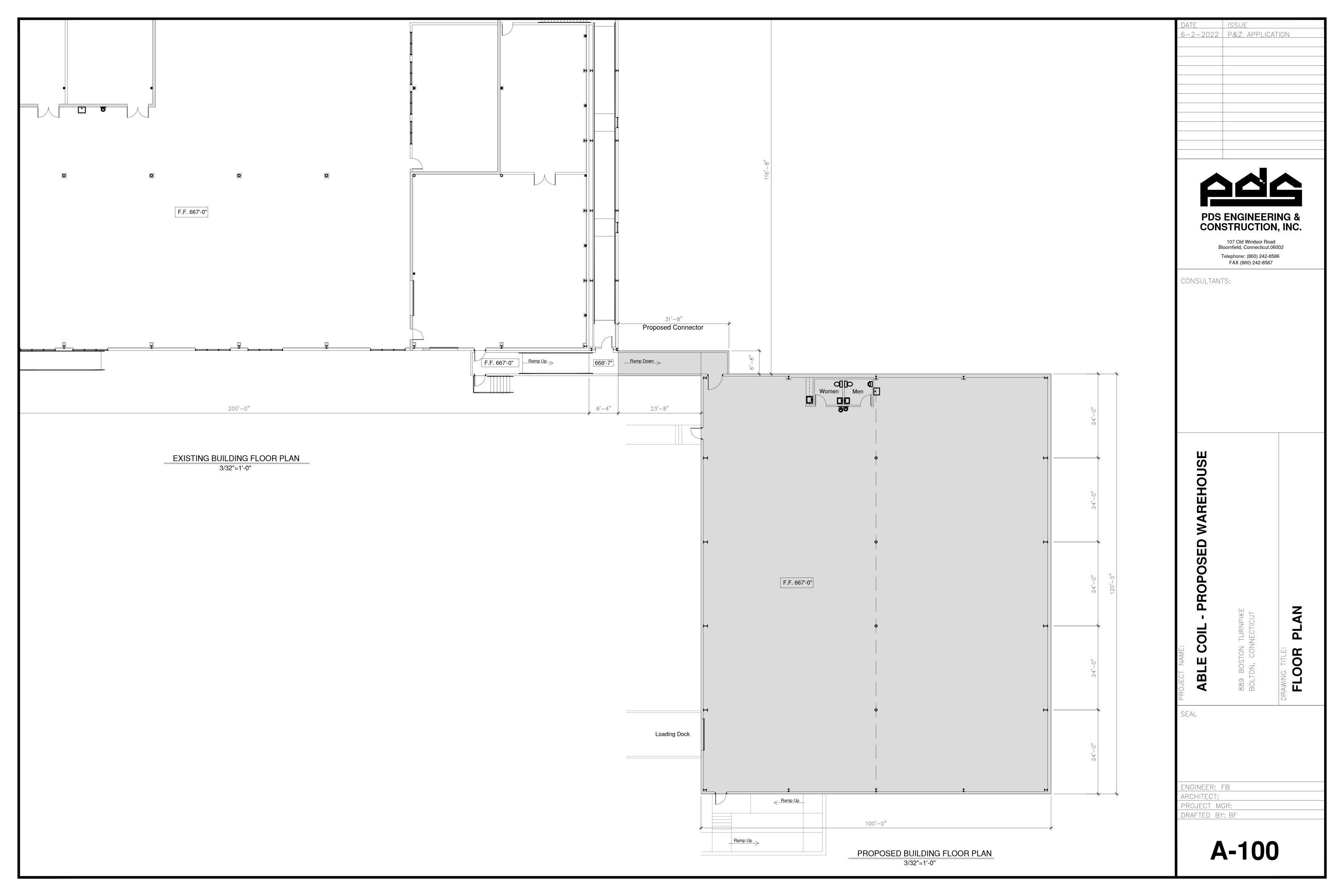
13.	Project Engineer: PDS ENGINEERING & CONSTRUCTION, INC
	Address 107 OLD WINDSOR ROAD, BLOOMFIELD, CT Zip 06002
	Phone # 860-242-8586 Fax # 860-242-8587 E-mail billjæpdsec.com
14.	Project Architect: PDS ENGINEERING & CONSTRUCTION, INC.
	Address 107 OLD WINDSOR ROAD, BLOOMFIELD, CT Zip 06002
	Phone # 860-242-8586 Fax # 860-242-8587 E-mail billjepdsec.com
15.	Other Experts Retained by Applicant: RANDALL J. BECKER, P.E. 20603
	PDS ENGINEERENG & CONTRUCTION, INC.
	860-242-8586 randy b epdsec.com
16.	Briefly describe the proposed use of the subject property. Provide greater detail in Project Narrative.
	NEW 12,000 SQ. FT. PRE-ENGWEEDED METAL BUILDING
	to BE USED FOR LIGHT MANUFACTURES / WAREHOUSE.
17.	Square footage of new / expanded space: 12,000 # of new parking spaces #5
18.	List the Section(s) of the Zoning Regulations under which application is made:
	19. Provide all the applicable items for a complete application including a completed Checklist for Site Plan Review and
	Special Permit Applications. A completed checklist must be provided to comprise a complete application. 20. Applicant's Endorsement:
	I am a willful participant and fully familiar with the contents of this application.
	Signature Stim Stoff Date 6/2/2022 // Million of Verderic 6/2/2022
	21. Owner's Endorsement: PDS ENG + CONSTRUCTION INC
	I am a willful participant and fully familiar with the contents of this application.
	Signature Add Date 6/2/2012
	NOTE: If there are any material changes to this application, the Applicant shall immediately notify the Town
	Staff in writing.
	Applicants may be subject to Supplemental Review fees to defray the cost of Professional Review

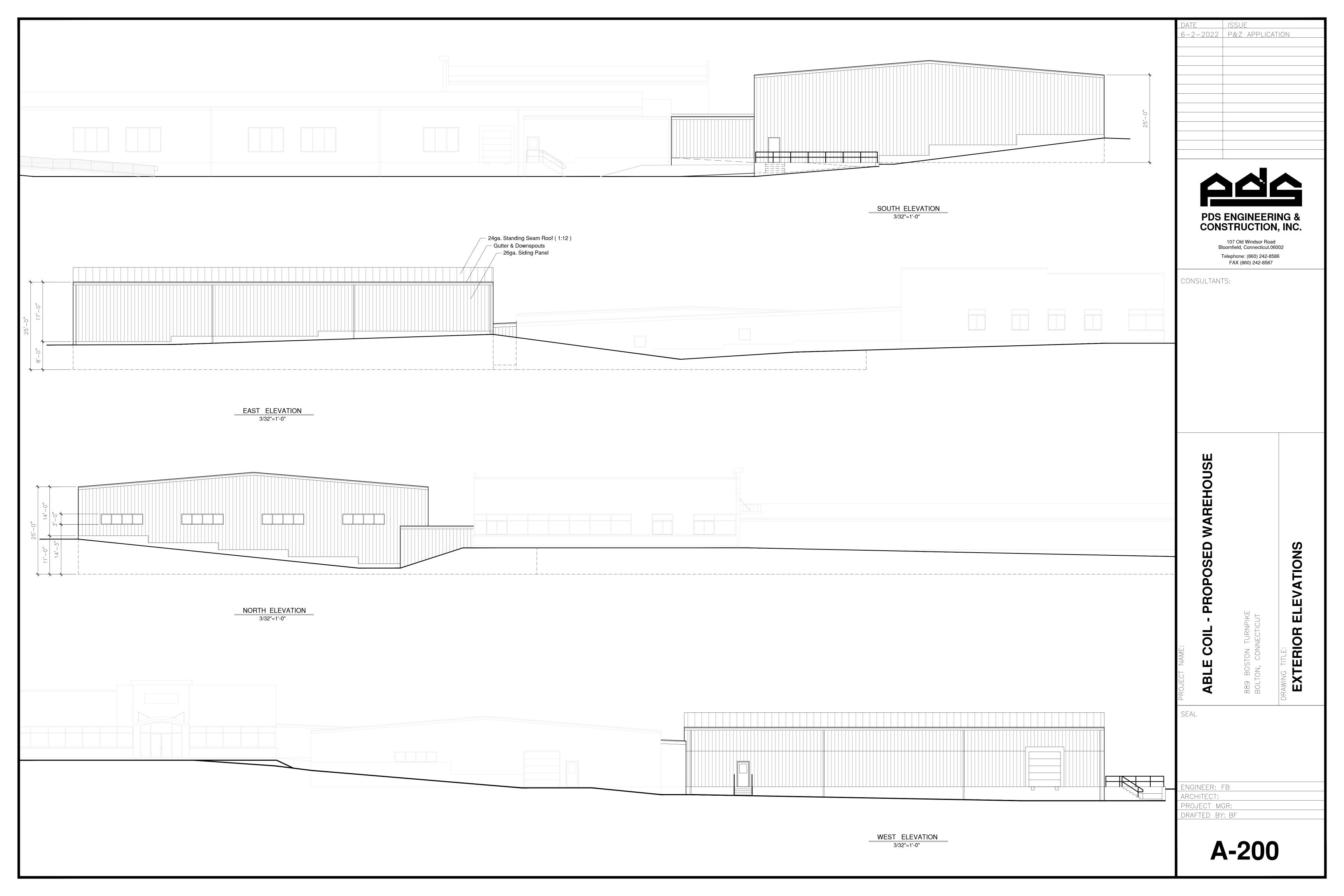
Services such as engineering or legal reviews.

For Town Use Only			
Base Fee Paid Check #			
Date application received by Inland Wetlands Commission (if applicable)			
Date of Inland Wetlands Commission action (if applicable)			
Date application received by Planning and Zoning Commission			
Date of public hearing (if required)			
Date of Planning and Zoning Commission action			
Date of newspaper publication of Planning and Zoning Commission action			
Summary of Planning and Zoning Commission action			

Revised March 11, 2009







PL-22-4 (Special Permit Application):

Since 1969 Able Coil & Electronics has manufactured precision-wound coils, toroids, transformers, solenoids, cable and connector harnesses, and many other electrical assemblies. We're currently operating out of two facilities, 837 Boston Turnpike and 25 Howard Road. In an effort to increase operational efficiencies and reduce cost, we're proposing to build a new 12,000 sq-ft building behind our facility at 837 Boston Turnpike. When complete, we plan to move operations from 25 Howard Road to 837 Boston Turnpike. Manufacturing operations performed in the new building will be light industrial and typical for our business. This includes coil winding, electrical assembly, and mechanical assembly. The following operations will also be performed in the new building.

- Small fabrication and repair work center to support operations, repair, and maintenance needs.
- 3D print room to support prototype and custom tooling requirements.
- 2 small plastic injection molding machines to over mold coils.
- Storage of spooled wire, slow moving inventory, and finished goods.
- We estimate 25 employees will work in the new building. The buildings will be connected via a connector so we can share both technical and supervisory resources in a more efficient manner.

MARQUES DAVID & DEBELLA-MARQUES ASHLEY & SURV

WEI RULING

DORGAN MICHAEL

DEBLOIS DAVID J & SANDRA M

CRAYCO JOYCE MUISENER

BOLTON TOWN OF

BOLTON TOWN OF

CALHOUN STEVEN J

BOLTON TOWN OF

MORGANSON WAYNE

ROBBINS THOMAS J & CARLA T

STAVENS BROTHERS INC

VERRASTRO KENNETH F

FAULKNER JOSEPH & YOLANDE A & SURV

DOMENICO ROBERT W

CONNECTICUT STATE OF

PERITO DOMENIC D & FOFANA KIMBERLY M

MAIELI SILVIO C & MAIELI SYLVIA C

DZEN RAYMOND A & JANICE L

HOWARD ROAD REALTY LLC

BASSETT DEBORAH ANN

AAL ONLY LLC

PEACOCK RICHARD & CATHERINE

EAGLES NEST HOLDINGS LLC

LAPENTA CHRISTOPHER

BOLTON SELF STORAGE LLC

BOLTON TOWN OF

MCFATTER ROBERT & CHRISTINE MCFATTER

BEAUDOIN RONALD A

TOOMEY PAUL M & SHIRLEY A & SURV

TOOMEY PAUL M & SHIRLEY A & SURV

PERITO DOMENIC D & FOFANA KIMBERLY M

ADAMS JAMES D & OUNPUU SYLVIA

GRANT PARKER A & WENDIANNE C

MORTENSEN GARY & MORTENSEN KAREN

BRYK DANIEL T

HOWARD ROAD REALTY LLC

HOWARD ROAD REALTY LLC

ST JOHN ERIC

ST JOHN ERIC

ST JOHN ERIC

BOLTON MOUNTAIN VIEW LLC

AAL ONLY LLC

DELLERT MARK

BOLTON TOWN OF

KELLY DEVIN K

BOLTON TOWN OF

BOLTON TOWN OF

BOLTON TOWN OF

LANDRY RONALD G & BUTLER SANDRA S

ANDERSON MATTHEW P &

RYGELIS ANTANAS

BOMBRIA JAMES C & COLLEEN S

MORIN MICHAEL M

RLB REAL ESTATE HOLDINGS LLC

HOWARD ROAD REALTY LLC

PROSPECT APARTMENTS LLC

LAWTON ALLEN A III

BOLTON NOTCH SELF STORAGE LLC

BOLTON NOTCH SELF STORAGE LLC

MANEGGIA ANDREW T & JEANNE M

OWREN PETER N & RHODA L

BOLTON TOWN OF

BOLTON ICE PALACE LLC

LIST OF ABUTTERS WITHIN 500 FT OF 837 BOSTON TPKE

44 STONEHEDGE LANE	BOLTON, CT 06043
345 BUFF CAP RD	TOLLAND, CT 06084
56 STONEHEDGE LANE	BOLTON, CT 06043
753 BOSTON TPKE	BOLTON, CT 06043
733 BOSTON TPKE	BOLTON, CT 06043
222 BOLTON CENTER RD	BOLTON, CT 06043
222 BOLTON CENTER RD	BOLTON, CT 06043
674 BOSTON TPKE	BOLTON, CT 06043
222 BOLTON CENTER RD	BOLTON, CT 06043
50 STONY RD	BOLTON, CT 06043
85 STONY RD	BOLTON, CT 06043
PO BOX 406	WILLINGTON, CT 06279
13013 MICHAEL CALLIN ALLEY	ORLANDO, FL 32828
12 NOTCH RD	BOLTON, CT 06043
18 NOTCH RD EXT	BOLTON, CT 06043
79 ELM	HARTFORD, CT 06106
15 VERNON RD	BOLTON, CT 06043
38 STONEHEDGE LA	BOLTON, CT 06043
59 STONEHEDGE LA	BOLTON, CT 06043
25 HOWARD RD	BOLTON, CT 06043
8 HOWARD RD	BOLTON, CT 06043
6134 30 ST NW	WASHINGTON, DC 29912
23 QUARRY RD	BOLTON, CT 06043
10 QUARRY RD SUITE C	BOLTON, CT 06043
382 HOP RIVER ROAD	BOLTON, CT 06043
131 OLD ANDOVER RD	HEBRON, CT 06248
222 BOLTON CENTER RD	BOLTON, CT 06043
81 STONY RD	BOLTON, CT 06043
2 COOK DR	BOLTON, CT 06043
38 TOOMEY LA	BOLTON, CT 06043
38 TOOMEY LA	BOLTON, CT 06043
15 VERNON RD	BOLTON, CT 06043
48 STONEHEDGE LANE	BOLTON, CT 06043
51 STONEHEDGE LA	BOLTON, CT 06043
922 BOSTON TPKE	BOLTON, CT 06043
61 STONEHEDGE LA	BOLTON, CT 06043
25 HOWARD RD	BOLTON, CT 06043
25 HOWARD RD	BOLTON, CT 06043
17 HOWARD RD	BOLTON, CT 06043
17 HOWARD RD	BOLTON, CT 06043
17 HOWARD RD	BOLTON, CT 06043
81 TUMBLEBROOK DR	VERNON, CT 06066
PO BOX 9585	BOLTON, CT 06043
12 QUARRY RD	BOLTON, CT 06043
222 BOLTON CENTER RD	BOLTON, CT 06043
66 STONY RD	BOLTON, CT 06043

222 BOLTON CENTER RD 222 BOLTON CENTER RD 222 BOLTON CENTER RD 126 BURBANK RD 40 STONEHEDGE LN **52 STONEHEDGE LANE 60 STONEHEDGE LA** 65 STONEHEDGE LANE 921 BOSTON TPKE PO BOX 9127 17 SUNSET LN 27 QUARRY RD 220 HARTFORD TPKE 220 HARTFORD TPKE **70 STONY RD** 80 STONY RD 222 BOLTON CENTER RD **6 PROGRESS DRIVE**

BOLTON, CT 06043 BOLTON, CT 06043 BOLTON, CT 06043 ELLINGTON, CT 06029 BOLTON, CT 06043 VERNON, CT 06066 VERNON, CT 06066 BOLTON, CT 06043 BOLTON, CT 06043 BOLTON, CT 06043 CROMWELL, CT 06416

Planning Permit Applicant Location Randy Becker 837 BOSTON TPKE PL-22-5 **8602428586** BOLTON, CT 06043 @ randyb@pdsec.com **Permit Info Permit For Building Type Zone Change Application** Commercial **Development Title Occupancy Type** Commercial **Project Cost** 1500000 **Project Description** 12000 sq ft manufacturing / warehouse Is this a modification of a previously approved application? No, this is a new application. **Additional Applicant Info Applicant Type Application Contact Name** Other Bill Jodice **Additional Project Info Legal Notice Date 1 Legal Notice Date 2 Existing Gross Sqft Proposed Gross Sqft Proposed Parking Spaces Existing Parking Spaces** Total Acreage / Sqft **Linear Feet of Frontage Distance to Town Line** Amendment to Zoning Regulations or Change of Zone **Current Zoning District Proposed Zoning District RMUZ** R2

Describe Amendment to Zoning Regulations or Change of Use; provide reason for amendment; demonstrate consistency with Bolton Plan of Conservation & Development:

REFER TO ZONING PLANS SUBMITTED FOR A BEFORE AND AFTER COMPARISON

Parcels Included in Project

MBL / Parcel ID

Land Records: Page

1042

05

Land Records: Vol.

180

Construction Progress

Construction Progress

0

--

Setbacks

Front Required

Back Required

Left Required

Right Required

--

--

Open Space Required

Lot Coverage Required

Engineer Information

Company Name
PDS ENGINEERING & CONSTRUCTION INC

Address

107 OLD WINDSOR ROAD

State

Time Spent (hrs)

Front Provided

Back Provided

Left Provided

Right Provided

--

Open Space Provided

Lot Coverage Provided

--

Engineer Name

City

Zip

BLOOMFIELD

CT 06002 **Phone** Registration # 8602428586 **Insurance Expiration AOR Email** BILLJ@PDSEC.COM **Architect Information Company Name Architect Name** PDS ENGINEERING & CONSTRUCTION INC Registration # **License Expiration Address** City 107 OLD WINDSOR ROAD **BLOOMFIELD State** Zip CT 06002 **Email Phone** 8602428586 BILLJ@PDSEC.COM **AOR Attorney Info Address** Name City **State** Zip **Phone Email Contractors** Other Experts Retained by Applicant

Name RANDY BECKER

Address

107 OLD WINDSOR ROAD

New Field

--

Title / Expertise

P.E.

Phone No

8602428586

Application Submission and Certification

I hereby certify that I am the owner of the record of the named property or that the proposed work is authorized by the owner of record and I have been authorized to make this application as agent, and we agree to conform to all applicable laws, regulations, and ordinances. All information contained within is true and accurate to the best of my knowledge.

Electronic Signature

true

Applicant Name

WILLIAM JODICE



Town of Bolton

222 BOLTON CENTER ROAD • BOLTON, CT 06043

BOLTON PLANNING AND ZONING COMMISSION

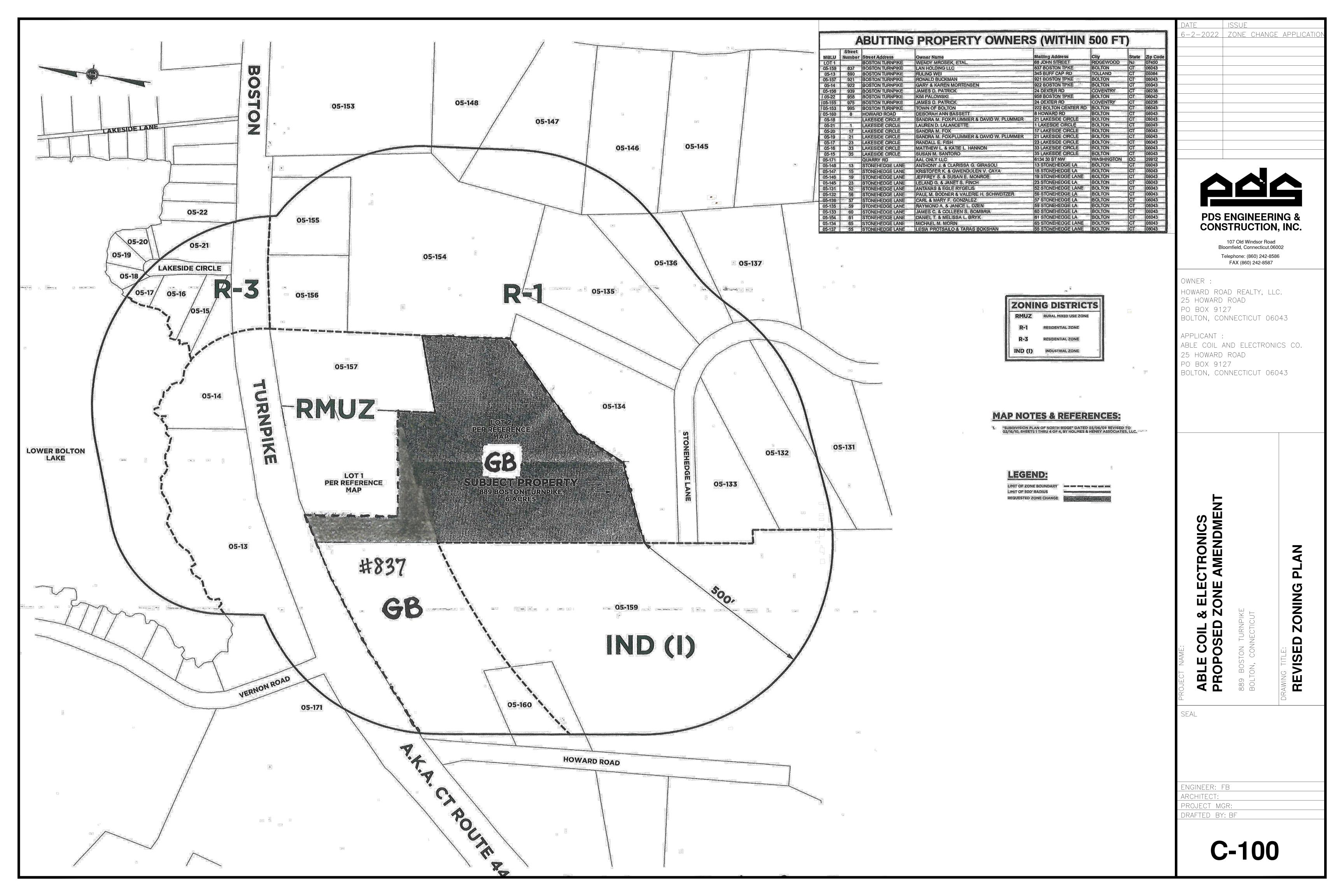
APPLICATION FOR AMENDMENT TO ZONING REGULATIONS OR CHANGE OF ZONE

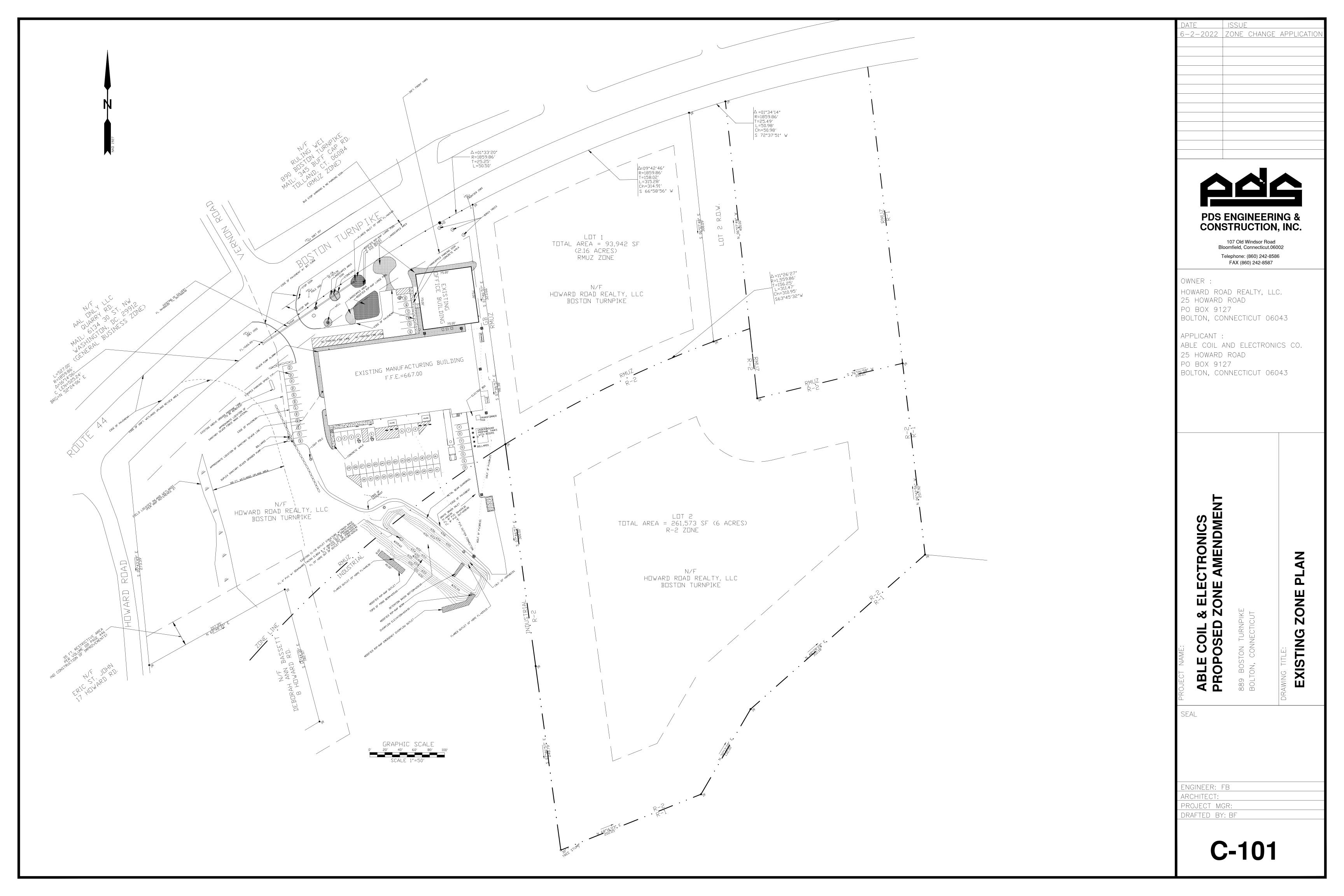
1.	Type of Application:			
	Amendment to Zoning Regulations			
	Change of Zone			
2.	Applicant(s) ABLE COIL AND ELECTRONICS CO.			
	Address 837 BOSTON TURNPIKE, BOLTON, CT Zip 06043			
	Phone # 860-646-5686 Fax # 860-646-5678 E-mail ablesales cablecoil.com			
3.	Owner(s) of subject property (if Change of Zone; append list if necessary)			
	HOWARD ROAD REALTY, LLC			
	Address P.O. Box 9127/25 HOWARD ROAD, BOLTON, CT Zip 06043			
	Phone # Fax #			
4.	Official Contact / Representative regarding this Application: STEVEN K. ROCKEFELLER			
	Address P.O. Box 9127 / 25 HOWARD ROAD, BOLTON, CT Zip 06043			
	Phone # 860-646-5686 Fax # 860-646-5678 E-mail Srockefeller @ablecoiles			
5.	Location of Subject Property / Properties (if Change of Zone; append extra sheet if necessary):			
191	Street Address(es): 837 BOSTON TURNPIKE, BOLTON, CT 06043			
	Bolton Assessor's Map # 05; Block #; Lot # 159/. Lot 1 / Lot 2			
	Bolton Land Records: Vol. / Page: _(042			
6.	Current Zoning District (if Change of Zone): Rwz/R-2/GB/IND.			
7.	Proposed Zoning District (if Change of Zone): RMUZ/GB/IND.			
8.	Describe Amendment to Zoning Regulations or Change of Zone; provide reason for amendment; demonstrate			
	consistency with Bolton Plan of Conservation & Development (attach additional sheets if necessary):			

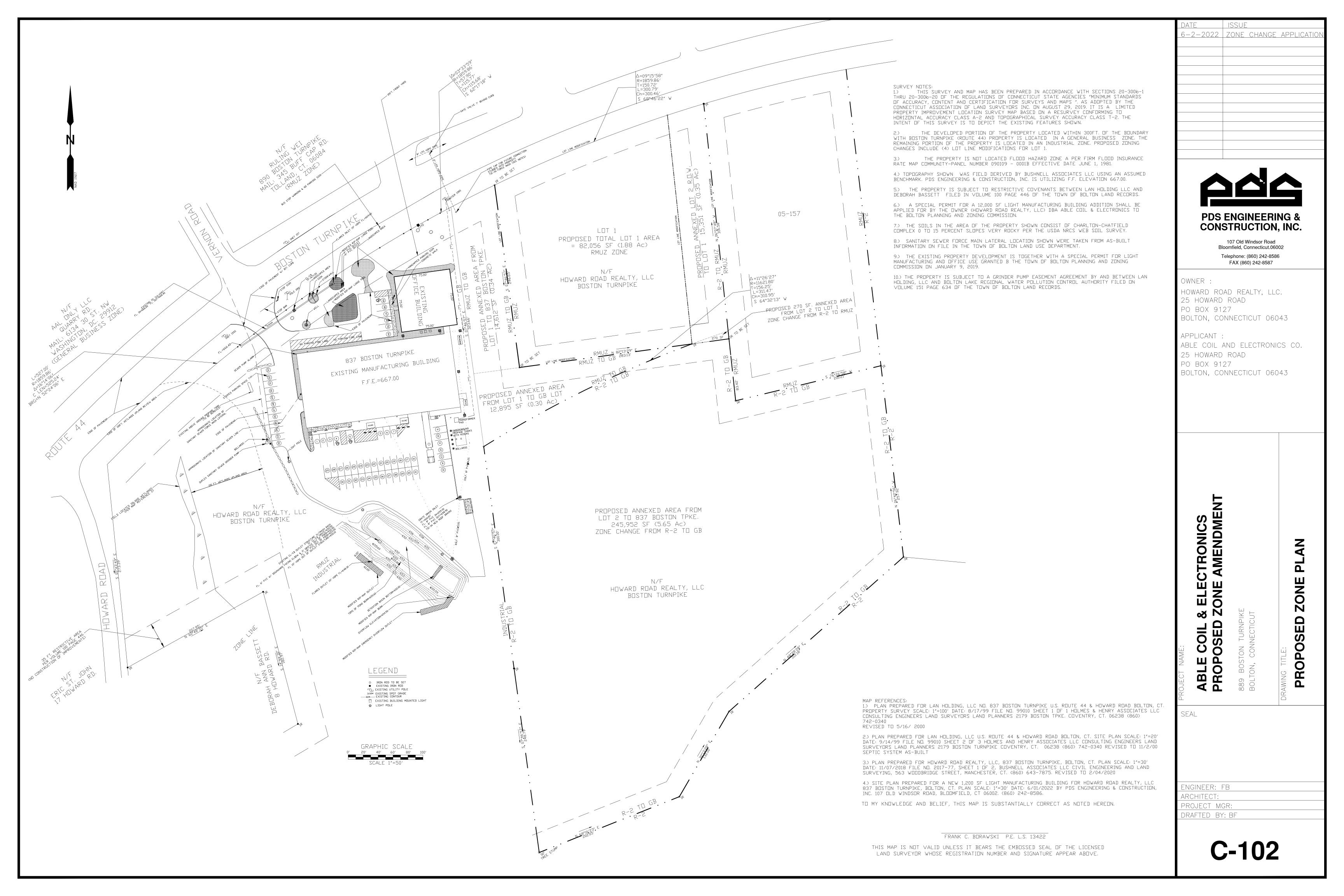
	REFER TO ZONING PLANS SUBMITTED KOR A				
	BEFORE AND AFTER COMPARISON.				
9.	Application Requirements:				
	aAmendment to Zoning Regulations				
	iApplication Fee: \$				
	iiSix (6) copies of Amendment language with additions / deletions in the context of the existing				
	Regulations				
	b. Change of Zone				
	iApplication Fee: \$				
	iiWritten evidence of Applicant's legal interest in the subject property (ies) (deed, purchase				
	agreement, etc.)				
	iii. List of property owners located within 500 feet of property(ies) to be rezoned, as listed in the				
	most current Bolton Assessor's Records				
	ivStamped mailing envelopes addressed to owners of property located within 500 feet of				
	property(ies) to be rezoned, as listed in the most current Bolton Assessor's Records (the applicant is				
	responsible for the cost of certified mailings)				
×	v. Six (6) sets of a Class "D" or higher boundary survey of the subject property(ies), prepared by a CT				
	Licensed Surveyor depicting the proposed Change of Zone at a scale not smaller than 1"=100', and				
	depicting properties, names of property owners, and road ROWs within 500 feet.				
	vi. A list of all hazardous, or potentially hazardous, materials anticipated as part of the proposed use of the				
	property.				
	vii. A written statement of intended use of the property				
10.	Applicant's Endorsement:				
	I am a willful participant and fully familiar with the contents of this application.				
	Signature Mullorful Date 6/2/2022				
11.	Owner's Endorsement (for change of zone, only, and if separate from Applicant:				
	I am a willful participant and fully familiar with the contents of this application.				
	Signature The Signature Date 6/z/2022				

For Town Use Only			
Fee Paid Check #			
Date application received by Planning and Zoning Commission			
Date of public hearing			
Petition Received? YesNo Date (If Yes)			
Date of Planning and Zoning Commission action			
Date of newspaper publication of Planning and Zoning Commission action			
Summary of Planning and Zoning Commission action			

Revised June 2, 2009







PL-22-5 (Zone Change application):

The proposed light manufacturing building at Able Coil and Electronics requires several zoning changes to consolidate the company's operations. The existing office building and the existing manufacturing building on Boston Turnpike lie in the RMUZ zone. This parcel would change to General Business zone. The property to the south of the existing manufacturing building is zoned Industrial and will remain as-is.

The Owner also owns adjacent Lot 1, which is in the RMUZ zone, and adjacent Lot 2, which is in the R-2 zone. Lot 1 will remain in the RMUZ zone; however, the lot lines are being modified. This lot will remain a sellable 1.88-acre lot for the Owner.

Lot 2 will lose the 50-foot R.O.W. to the east of Lot 1 and will be changed to the General Business zone. The 0.30-acre piece of Lot 2 directly south of Lot 1 will change from RMUZ to General Business.

MARQUES DAVID & DEBELLA-MARQUES ASHLEY & SURV

WEI RULING

DORGAN MICHAEL

DEBLOIS DAVID J & SANDRA M

CRAYCO JOYCE MUISENER

BOLTON TOWN OF

BOLTON TOWN OF

CALHOUN STEVEN J

BOLTON TOWN OF

MORGANSON WAYNE

ROBBINS THOMAS J & CARLA T

STAVENS BROTHERS INC

VERRASTRO KENNETH F

FAULKNER JOSEPH & YOLANDE A & SURV

DOMENICO ROBERT W

CONNECTICUT STATE OF

PERITO DOMENIC D & FOFANA KIMBERLY M

MAIELI SILVIO C & MAIELI SYLVIA C

DZEN RAYMOND A & JANICE L

HOWARD ROAD REALTY LLC

BASSETT DEBORAH ANN

AAL ONLY LLC

PEACOCK RICHARD & CATHERINE

EAGLES NEST HOLDINGS LLC

LAPENTA CHRISTOPHER

BOLTON SELF STORAGE LLC

BOLTON TOWN OF

MCFATTER ROBERT & CHRISTINE MCFATTER

BEAUDOIN RONALD A

TOOMEY PAUL M & SHIRLEY A & SURV

TOOMEY PAUL M & SHIRLEY A & SURV

PERITO DOMENIC D & FOFANA KIMBERLY M

ADAMS JAMES D & OUNPUU SYLVIA

GRANT PARKER A & WENDIANNE C

MORTENSEN GARY & MORTENSEN KAREN

BRYK DANIEL T

HOWARD ROAD REALTY LLC

HOWARD ROAD REALTY LLC

ST JOHN ERIC

ST JOHN ERIC

ST JOHN ERIC

BOLTON MOUNTAIN VIEW LLC

AAL ONLY LLC

DELLERT MARK

BOLTON TOWN OF

KELLY DEVIN K

BOLTON TOWN OF

BOLTON TOWN OF

BOLTON TOWN OF

LANDRY RONALD G & BUTLER SANDRA S

ANDERSON MATTHEW P &

RYGELIS ANTANAS

BOMBRIA JAMES C & COLLEEN S

MORIN MICHAEL M

RLB REAL ESTATE HOLDINGS LLC

HOWARD ROAD REALTY LLC

PROSPECT APARTMENTS LLC

LAWTON ALLEN A III

BOLTON NOTCH SELF STORAGE LLC

BOLTON NOTCH SELF STORAGE LLC

MANEGGIA ANDREW T & JEANNE M

OWREN PETER N & RHODA L

BOLTON TOWN OF

BOLTON ICE PALACE LLC

LIST OF ABUTTERS WITHIN 500 FT OF 837 BOSTON TPKE

44 STONEHEDGE LANE	BOLTON, CT 06043
345 BUFF CAP RD	TOLLAND, CT 06084
56 STONEHEDGE LANE	BOLTON, CT 06043
753 BOSTON TPKE	BOLTON, CT 06043
733 BOSTON TPKE	BOLTON, CT 06043
222 BOLTON CENTER RD	BOLTON, CT 06043
222 BOLTON CENTER RD	BOLTON, CT 06043
674 BOSTON TPKE	BOLTON, CT 06043
222 BOLTON CENTER RD	BOLTON, CT 06043
50 STONY RD	BOLTON, CT 06043
85 STONY RD	BOLTON, CT 06043
PO BOX 406	WILLINGTON, CT 06279
13013 MICHAEL CALLIN ALLEY	ORLANDO, FL 32828
12 NOTCH RD	BOLTON, CT 06043
18 NOTCH RD EXT	BOLTON, CT 06043
79 ELM	HARTFORD, CT 06106
15 VERNON RD	BOLTON, CT 06043
38 STONEHEDGE LA	BOLTON, CT 06043
59 STONEHEDGE LA	BOLTON, CT 06043
25 HOWARD RD	BOLTON, CT 06043
8 HOWARD RD	BOLTON, CT 06043
6134 30 ST NW	WASHINGTON, DC 29912
23 QUARRY RD	BOLTON, CT 06043
10 QUARRY RD SUITE C	BOLTON, CT 06043
382 HOP RIVER ROAD	BOLTON, CT 06043
131 OLD ANDOVER RD	HEBRON, CT 06248
222 BOLTON CENTER RD	BOLTON, CT 06043
81 STONY RD	BOLTON, CT 06043
2 COOK DR	BOLTON, CT 06043
38 TOOMEY LA	BOLTON, CT 06043
38 TOOMEY LA	BOLTON, CT 06043
15 VERNON RD	BOLTON, CT 06043
48 STONEHEDGE LANE	BOLTON, CT 06043
51 STONEHEDGE LA	BOLTON, CT 06043
922 BOSTON TPKE	BOLTON, CT 06043
61 STONEHEDGE LA	BOLTON, CT 06043
25 HOWARD RD	BOLTON, CT 06043
25 HOWARD RD	BOLTON, CT 06043
17 HOWARD RD	BOLTON, CT 06043
17 HOWARD RD	BOLTON, CT 06043
17 HOWARD RD	BOLTON, CT 06043
81 TUMBLEBROOK DR	VERNON, CT 06066
PO BOX 9585	BOLTON, CT 06043
12 QUARRY RD	BOLTON, CT 06043
222 BOLTON CENTER RD	BOLTON, CT 06043
66 STONY RD	BOLTON, CT 06043

222 BOLTON CENTER RD 222 BOLTON CENTER RD 222 BOLTON CENTER RD 126 BURBANK RD 40 STONEHEDGE LN **52 STONEHEDGE LANE 60 STONEHEDGE LA** 65 STONEHEDGE LANE 921 BOSTON TPKE PO BOX 9127 17 SUNSET LN 27 QUARRY RD 220 HARTFORD TPKE 220 HARTFORD TPKE **70 STONY RD** 80 STONY RD 222 BOLTON CENTER RD **6 PROGRESS DRIVE**

BOLTON, CT 06043 BOLTON, CT 06043 BOLTON, CT 06043 ELLINGTON, CT 06029 BOLTON, CT 06043 VERNON, CT 06066 VERNON, CT 06066 BOLTON, CT 06043 BOLTON, CT 06043 BOLTON, CT 06043 CROMWELL, CT 06416