CITY COUNCIL Regular Meeting



City Councillor Joseph A. DelGrosso City Council Chamber – Revere City Hall 281 Broadway, Revere, Massachusetts 02151 Calendar Monday, June 14, 2021, 6:00 PM

5:00PM Legislative Affairs Sub-Committee Meeting

5:30PM Zoning Sub-Committee Meeting

Salute to the Flag

1. Roll Call of Members

- 2. Approval of the Journal of the Regular Meeting of June 7, 2021
- 3. <u>21-176</u> A Certificate of Commendation will be awarded to Parking Director Jim Rose in recognition of his upcoming retirement from the City of Revere.
- 4. <u>21-177</u> A Certificate of Merit will be awarded to Officer Dave Wilson for going above and beyond the call of duty to rescue a 16 year old girl from drowning herself in the frigid waters of Revere Beach on May 14, 2021.

Public Hearings

- 5. **<u>21-204</u>** Hearing called as ordered on a joint petition submitted by National Grid and Verizon to relocate 1 JO Pole #2643 on Hichborn Street approximately 15' north of the existing location.
- 6. <u>21-205</u> Hearing called as ordered on a petition submitted by National Grid to install an underground conduit from Pole #2643 on Hichborn Street, beginning at a point approximately 19' west of the centerline of the intersection of Hichborn Street and continuing approximately 45' feet in a northeast direction for the purpose of providing power for a new development.

Zoning Sub-Committee Report

- 7. **21-169** Louis Rubino, 744 Broadway, Revere, MA 02151 seeking permission from the Revere City Council to alter and extend the existing non-conforming retail/restaurant use to enable the appellant to utilize the outside patio space for up to 16 guests, increasing the capacity of the restaurant use to 34 guests at 744 Broadway, Revere, MA 02151.
- 8. <u>21-170</u> Rod Rivera, 97 Beach St., Malden, MA 02148 seeking permission from the Revere City Council to alter and extend the existing non-conforming office use to a non-conforming fast food/take-out use to enable the appellant to operate an ice cream and smoothie shop at 54 Yeamans Street, Revere, MA 02151.

Legislative Affairs Sub-Committee Report

City Council – Regular Meeting

- 9. <u>20-370</u> An Ordinance Further Amending the Revised Ordinances of the City of Revere Relative to Transient Vendors, Door-to-Solicitors, and Canvassers.
- 10. **<u>21-060</u>** An Ordinance Further Amending the Revised Ordinances of the City of Revere Relative to Baiting Procedures for Rodent Control.
- 11. <u>21-128</u> Motion presented by Councillor Rotondo: That the City council request the State Delegation amend the Open Meeting Law through legislation in which translation of multiple foreign languages are used in the notification process on all spectrums of medium used to comply with the current legislation.

Communications

- 12. <u>21-206</u> Communication from the City Auditor requesting various expenditures from the Capital Improvement Stabilization Fund.
- 13. <u>21-207</u> Communication from the City Auditor requesting various expenditures from the Water & Sewer Retained Earnings Fund.
- 14. <u>**21-211</u>** Communication from the Mayor relate to An Ordinance Further Amending the Short-Term Rental Ordinance.</u>

Motions

- 15. <u>21-208</u> Motion presented by Councillor Rotondo: That the Mayor and/or his designee meet in Executive Session to discuss the City of Revere's electronic security posture.
- 16. <u>21-209</u> Motion presented by Councillor Serino, Council President Zambuto: That the Mayor request the Police Department to install a surveillance camera at the West Revere Dog Park. Funding for this request is available through the Dog Park Revolving Fund.
- 17. <u>21-210</u> Motion presented by Council President Zambuto, Councillor Serino: That the City Council award a Certificate of Appreciation to the City's Engineering and Water & Sewer Departments in recognition of their efforts in completing major storm water improvements in the Tuscano Avenue neighborhood to correct the flooding issues which have been unresolved for over 20 years.



CITY COUNCIL Regular Meeting

City Councillor Joseph A. DelGrosso City Council Chamber Journal Monday, June 7, 2021

Regular Meeting of the City Council was called to order at 6:00 PM. Council President Anthony T. Zambuto presiding.

Salute to the Flag

1 Roll Call of Members

Attendee Name	Title	Status	Arrived
Jessica A. Giannino	Councillor	Present	
Arthur F. Guinasso	Councillor	Present	
Patrick M. Keefe	Councillor	Present	
Joanne McKenna	Councillor	Present	
Steven Morabito	Councillor	Present	
Ira Novoselsky	Councillor	Present	
John F. Powers	Councillor	Present	
Richard J. Serino	Councillor	Present	
George J. Rotondo	Councillor	Present	
Gerry Visconti	Councillor	Present	
Anthony T. Zambuto	Council President	Present	

In accordance with Governor Baker's March 12, 2020 Executive Order, this meeting of the Revere City Council was held using adequate and alternative means of remote participation on Zoom. Councillors present in the Chamber were Giannino, Guinasso, Keefe, McKenna, Morabito, Powers, Serino, Visconti, and President Zambuto. Councillor Rotondo participated remotely. Any members of the public and municipal representatives also participated remotely.

2 Approval of the Journal of the Regular Meeting of May 24, 2021

RESUL	. T:	ACCEPTED
3	<u>21-181</u>	A Certificate of Appreciation will be awarded to the Revere Covid-19 Community Response Network who organized COVID-19 outreach and wellness efforts for our City's vulnerable populations, businesses, and all those impacted by the Covid-19 pandemic. The network is divided into several subgroups which include the Wellness and Neighbor Checks, Food and Supply, Financial Assistance and Housing, Mental Health and Trauma, Youth Engagement, Communications, the Español Network, the Brazilian Network, and the Business Network.

2

2

Dimple Rana, Director of Healthy Community Initiatives accepted the recognition on behalf of the Covid Community Response Network.

RESULT: PLACED ON FILE

4 <u>21-180</u> A Certificate of Appreciation will be awarded to the City's Emergency Response Team who monitored the impacts of the Covid-19 pandemic and developed policies and procedures to maintain public health and safety for our residents.

Lauren Buck, Director of Public Health accepted the recognition on behalf of the Covid Emergency Response Team.

RESUI	LT:	PLACED ON FILE
5	<u>21-179</u>	A Certificate of Appreciation will be awarded to Women Encouraging Empowerment for holding a diaper and food drive for residents impacted by Covid.

Olga Tacure accepted the recognition on behalf of Women Encouraging Empowerment.

RESULT:	PLACED ON FILE

6 <u>21-178</u> A Certificate of Appreciation will be awarded to the RHS Feminists for coordinating a menstrual products drive for residents impacted by Covid.

Emma Higgins accepted the recognition on behalf of the RHS FEM Club.

RESULT:	PLACED ON FILE
7 <u>21-177</u>	A Certificate of Merit will be awarded to Officer Dave Wilson for going above and beyond the call of duty to rescue a 16 year old girl from drowning herself in the frigid waters of Revere Beach on May 14, 2021.
RESULT: AYES:	TABLED [UNANIMOUS]Next: 6/14/2021 6:00 PMGiannino, Guinasso, Keefe, McKenna, Morabito, Novoselsky, Powers, Serino, Rotondo, Visconti, Zambuto
8 <u>21-176</u>	A Certificate of Commendation will be awarded to Parking Director Jim Rose in recognition of his upcoming retirement from the City of Revere.
RESULT: AYES:	TABLED [UNANIMOUS]Next: 6/14/2021 6:00 PMGiannino, Guinasso, Keefe, McKenna, Morabito, Novoselsky, Powers, Serino, Rotondo, Visconti, Zambuto

Communications

City Council – Regular Meeting

2

9 <u>21-190</u> Communication from the Mayor relative to an update regarding the Suffolk Downs development project.

Councillor Novoselsky requested suspension of the City Council Rules of Order for the purpose of taking up Council Order 21-190, a communication from the Mayor relative to an update regarding the Suffolk Downs redevelopment project.

Addressing the City Council on this update were Mayor Brian M. Arrigo, Tom O'Brien, HYM Managing Director, and Michael Barowsky, HYM Vice President of Development. HYM conducted a presentation which has been made part of the record.

City Councillors offered thanks and praise to HYM for the redevelopment project and are looking forward to the transformational life sciences building that is slated to be constructed first. This new building will eliminate a percentage of the originally proposed residential component and add to the commercial component of the overall redevelopment. HYM and the Building Trades Unions have also executed an historic Project Labor Agreement.

Ron Clark, 98 Whitin Ave., Revere, MA addressed the City Council and asked if HYM would be required to file a special permit for the new life sciences building and President Zambuto informed him that no special permit would be required.

RESULT: PLACED ON FILE

Public Hearings

10 <u>21-153</u> Hearing called as ordered on An Ordinance Amending the Departmental Revolving Funds Table.

Proponents

Rich Viscay, City Auditor Ralph DeCicco, Chair, Commission on Disabilities

Opponents

none

The City Auditor stated that three new funds are being added to the existing Departmental Revolving Funds table.

RESULT:	REFERRED TO WAYS & MEANS	Next: 6/21/2021 6:00 PM
RESULT:	REFERRED TO WAYS & MEANS	Next: 6/21/2021 6:00 PM

Communications

1121-187Communication from the City Auditor requesting a transfer from the
Water & Sewer Stabilization Fund to the Water & Sewer Enterprise Fund.

Rich Viscay, City Auditor addressed the City Council on this request.

RESULT:	REFERRED TO WAYS & MEANS	Next: 6/21/2021 6:00 PM

12	<u>21-188</u>	Communication from the City Auditor requesting City Council adoption
		of water rates for Fiscal Year 2022.

Rich Viscay, City Auditor addressed the City Council on this request.

RESUL	.T :	REFERRED TO WAYS & MEANS	Next: 6/14/2021 6:00 PM
13	<u>21-189</u>	Communication from the City Auditor relabeled	ative to the Fiscal Year 2022

Mayor Brian M. Arrigo and Rich Viscay, City Auditor briefly addressed the City Council on the Fiscal Year 2022 budget.

RESULT: REFERRED TO WAYS & MEANS Next: 6/28/2021 6:00 PM	RESULT:	REFERRED TO WAYS & MEANS	Next: 6/28/2021 6:00 PM
--	----------------	-------------------------------------	-------------------------

Motions

14 <u>21-191</u> Motion presented by Council Vice-President Visconti, Councillor Giannino, Councillor Serino: That the Mayor request the DPW to install a ramp on the side entrance of the senior center. This is a matter of public safety for the seniors utilizing this facility.

Ralph DeCicco, Chair of the Commission on Disabilities stated that the ramp cannot be installed due to ADA requirements. However, Councillor Serino stated the purpose of the request is not for ADA purpose, but rather as a matter of convenience for the seniors who regularly visit the Senior Center.

RESU	J LT:	ORDERED - VOICE VOTE
15	<u>21-192</u>	Motion presented by Councillor Rotondo: That the city of Revere investigate the feasibility of placing photovoltaic systems on all public buildings utilizing the latest technology. Tesla is a prime example of current technologies.
RESU	JLT:	ORDERED - VOICE VOTE
16	<u>21-193</u>	Motion presented by Councillor Rotondo: That the city of Revere investigate the feasibility of increasing the use of electric vehicles within the city's automotive fleet by 10% every five years or as technology permits to attain 50% of electric vehicles by 2050.

ORDERED - VOICE VOTE

RESULT:

17	<u>21-194</u>	Motion presented by Councillor McKenna: That M feasibility of utilizing American Rescue Plan func Beachmont Fire Station into artists lofts and an ar station is the oldest station in Revere and is curren storage facility for the fire department. To preser building, the City must act now or risk losing and history.	ds to transform the old t gallery. This fire ntly being used as a ve this historical
RESULT	: 0	RDERED - VOICE VOTE	
18	<u>21-195</u>	Motion presented by Councillor Serino: That the public hearing the attached ordinance, An Ordinan and Regulations Relative to the West Revere Dog	nce Establishing Rules
RESULT	: 0	RDERED TO PUBLIC HEARING - CC	Next: 6/21/2021 6:00 PM
19	<u>21-196</u>	Motion presented by Councillor Powers: That the MassDOT to adjust the timing of the traffic signal Street to allow more time for vehicles on Revere Route 1A.	l at Route 1A and Revere

Councillor Zambuto is recorded as recused from discussion on this matter.

RESUI	С.Т: С	DRDERED - VOICE VOTE
20	<u>21-203</u>	Motion presented by Councillor Guinasso: That the Mayor request the Traffic Commission to establish "No Parking" regulations on the south side of Revere Street from Sagamore Street to North Shore Road.

In response to Councillor Powers' motion relative to the Route 1A/Revere Street traffic signal, Councillor Guinasso offered a verbal motion relative to "No Parking" regulations on Revere Street.

RESUL	.T: 0	DRDERED - VOICE VOTE
21	<u>21-197</u>	Motion presented by Councillor Powers: That the Mayor request Municipal Inspections to direct the owners of the Wonderland property to clean the high grass on the lot of land they own at the corner of Shawmut Street and Dunn Road, and any other properties they own on Dunn Road.

June 7, 2021

2

June 7, 2021

2

RESU	LT:	ORDERED - VOICE VOTE
22	<u>21-198</u>	Motion presented by Councillor Powers: That the Mayor direct the Police Department to monitor speeding on Beach Street from Belle Circle to Central Avenue. This neighborhood is home to a funeral home, pediatric clinic, and a public health building. There have been several accidents in recent years, and strong speeding enforcement and safety signalization may be required to prevent future accidents.
RESU	LT:	ORDERED - VOICE VOTE
23	<u>21-199</u>	Motion presented by Councillor Rotondo: That the City of Revere investigate the feasibility of permitting the delivery of medical or recreational cannabis as permitted by state law. Further, that the City charge a \$1-\$2 service fee as permitted by law.
RESU	LT:	ORDERED - VOICE VOTE
24	<u>21-200</u>	Motion presented by Councillor Powers: That the Mayor request the Board of Health to inspect the property at the corner of Oak Island and Beverly Streets and take appropriate action to have the owner clean the property of overgrowth and debris.
RESU	LT:	ORDERED - VOICE VOTE
25	<u>21-201</u>	Motion presented by Councillor Keefe: That the Mayor request the Police Department to install surveillance cameras on Amassa Street to monitor illicit activity and illegal dumping.
RESU	LT:	ORDERED - VOICE VOTE
26	<u>21-202</u>	Motion presented by Councillor Morabito: That the Mayor request the DPW to install a "blind driveway" sign on the sidewalk of the even- numbered side of Beach Street between #344-350 and face the sign in the easterly direction towards (Bell Circle). Signage will caution cyclists and oncoming traffic of the blind spot at the corner of Thurlow Avenue and Beach Street.
RESU	LT:	ORDERED - VOICE VOTE

Adjournment

Councillor Keefe offered a point of personal privilege to wish the Revere High School Class of 2021 congratulations on their graduation slated for tomorrow, June 8, 2021.

2

Council President Zambuto offered a point of personal privilege on behalf of the Revere City Council to recognize Pride Month 2021 and show support for Revere's LGBQT community.

The City Council now stands adjourned to meet on Monday, June 14, 2021 at 6:00PM. This meeting of the City Council will be held in-person with no option for remote participation.

Ordered adjourned at 8:03 PM.

Attest:

City Clerk

PUBLIC HEARING

Notice is hereby given, that the Revere City Council will conduct a public hearing on Monday evening, June 14, 2021 at 6:00 PM in the City Councillor Joseph A. DelGrosso City Council Chambers, Revere City Hall, Revere, MA 02151 on a joint petition submitted by National Grid and Verizon to relocate 1 JO Pole #2643 on Hichborn Street approximately 15' north of the existing location.

A copy of the aforementioned proposed plan and petition is on file and available for public inspection, by appointment only, in the Office of the City Clerk, Revere City Hall, Revere, Massachusetts, Monday through Thursday from 8:15 A.M. to 5:00 P.M. and Friday from 8:15 A.M. to 12:15 P.M.

Attest:

Ashley E. Melnik City Clerk

Questions contact – Sterling Ortiz 508-860-6288

PETITION FOR JOINT OR IDENTICAL POLE LOCATIONS

North Andover, Massachusetts

To the City Council Of Revere, Massachusetts

Massachusetts Electric Company d/b/a National Grid and Verizon New England, Inc requests permission to locate poles, wires, and fixtures, including the necessary sustaining and protecting fixtures, along and across the following public way:

Hichborn St - National Grid to relocate 1 JO Pole on Hichborn St beginning at a point approximately 15 feet north of the centerline of the intersection of Hichborn St. Relocate pole 2643 about 15' +/- north of existing location.

Location approximately as shown on plan attached

Wherefore it prays that after due notice and hearing as provided by law, it be granted a location for and permission to erect and maintain poles and wires, together with such sustaining and protecting fixtures as it may find necessary, said poles to be erected substantially in accordance with the plan filed herewith marked – Hichborn St - Revere – Massachusetts.

No.# 30313067 May 20, 2021

Also for permission to lay and maintain underground laterals, cables, and wires in the above or intersecting public ways for the purpose of making connections with such poles and buildings as each of said petitioners may desire for distributing purposes.

Your petitioner agrees to reserve space for one cross-arm at a suitable point on each of said poles for the fire, police, telephone, and telegraph signal wires belonging to the municipality and used by it exclusively for municipal purposes.

Massachusetts	Electric Company d/b/a National Grid
BY	Robert Coulter
Engineering D	epartment

VERIZON NEW ENGLAND, INC. BY ______ Manager / Right of Way

Revere

ORDER FOR JOINT OR IDENTICAL POLE LOCATIONS

To the City Council - Revere, Massachusetts

Notice having been given and public hearing held, as provided by law, IT IS HEREBY ORDERED:

that Massachusetts Electric Company d/b/a National Grid and VERIZON NEW ENGLAND INC. (formerly known as NEW ENGLAND TELEPHONE AND TELEGRAPH COMPANY) be and they are hereby granted joint or identical locations for and permission to erect and maintain poles and wires to be placed thereon, together with such sustaining and protecting fixtures as said Companies may deem necessary, in the public way or ways hereinafter referred to, as requested in petition of said Companies dated the 20th day of May, 2021.

All construction under this order shall be in accordance with the following conditions: Poles shall be of sound timber, and reasonable straight, and shall be set substantially at the points indicated upon the plan marked – Hichborn St - Revere – Massachusetts.

May 20, 2021. Filed with this order

There may be attached to said poles by Massachusetts Electric Company d/b/a National Grid and Verizon New England Inc. such wires, cables, and fixtures as needed in their business and all of said wires and cables shall be placed at a height of not less than twenty (20) feet from the ground.

The following are the public ways or part of ways along which the poles above referred to may be erected, and the number of poles which may be erected thereon under this order:

Hichborn St - National Grid to relocate 1 JO Pole on Hichborn St beginning at a point approximately 15 feet north of the centerline of the intersection of Hichborn St. Relocate pole 2643 about 15' +/- north of existing location.

Also for permission to lay and maintain underground laterals, cables, and wires in the above or intersecting public ways for the purpose of making connections with such poles and buildings as each of said petitioners may desire for distributing purposes.

I hereby certify that the forego	ing order was adopted at a meeting of	the	
of the City/Town of	, Massachusetts held on the	day of	20.

City/Town Clerk.

20 .

Massachusetts

Received and entered in the records of location orders of the City/Town of Book Page

Attest:

City/Town Clerk

I hereby certify that on 20, at o'clock, M at a public hearing was held on the petition of Massachusetts Electric Company d/b/a National Grid and VERIZON NEW ENGLAND, INC.

for permission to erect the poles, wires, and fixtures described in the order herewith recorded, and that we mailed at least seven days before said hearing a written notice of the time and place of said hearing to each of the owners of real estate (as determined by the last preceding assessment for taxation) along the ways or parts of ways upon which the Company is permitted to erect poles, wires, and fixtures under said order. And that thereupon said order was duly adopted.

City/Town Clerk.

							* * * * * * * * *	
• *	• • • • • • • • • •	*****	* * * * * *	*****	******		* * * * * * * * * *	
•	• • • • • • • • • •	• • • • •	* * * * * *	• • • • • •			• • • • • • • • •	• • • • • • •
•		••••		•••••	• • • • • • • •	• • • • • • • •		• • • • • • •
Board or Council of To	wn or (City,	Mas	sachu	setts			

CERTIFICATE

I hereby certify that the foregoing is a true copy of the location order and certificate of hearing with notice adopted by the of the City of Massachusetts, on the day of 20, and recorded with the records of location orders of the said City, Book , Page . This certified copy is made under the provisions of Chapter 166 of General Laws and any additions thereto or amendments thereof.

Attest:

City/Town Clerk

ORDER FOR JOINT OR IDENTICAL POLE LOCATIONS

To the City Council - Revere, Massachusetts

Notice having been given and public hearing held, as provided by law, IT IS HEREBY ORDERED:

that Massachusetts Electric Company d/b/a National Grid and VERIZON NEW ENGLAND INC. (formerly known as NEW ENGLAND TELEPHONE AND TELEGRAPH COMPANY) be and they are hereby granted joint or identical locations for and permission to erect and maintain poles and wires to be placed thereon, together with such sustaining and protecting fixtures as said Companies may deem necessary, in the public way or ways hereinafter referred to, as requested in petition of said Companies dated the 20th day of May, 2021.

NGRFD

All construction under this order shall be in accordance with the following conditions:

Poles shall be of sound timber, and reasonable straight, and shall be set substantially at the points indicated upon the plan marked - Hichborn St - Revere - Massachusetts.

May 20, 2021. Filed with this order

There may be attached to said poles by Massachusetts Electric Company d/b/a National Grid and Verizon New England Inc. such wires, cables, and fixtures as needed in their business and all of said wires and cables shall be placed at a height of not less than twenty (20) feet from the ground.

The following are the public ways or part of ways along which the poles above referred to may be erected, and the number of poles which may be erected thereon under this order:

Hichborn St - National Grid to relocate I JO Pole on Hichborn St beginning at a point approximately 15 feet north of the centerline of the intersection of Hichborn St. Relocate pole 2643 about 15' +/- north of existing location.

Also for permission to lay and maintain underground laterals, cables, and wires in the above or intersecting public ways for the purpose of making connections with such poles and buildings as each of said petitioners may desire for distributing purposes.

I hereby certify that the forego	ing order was adopted at a meeting of	fthe	
of the City/Town of	, Massachusetts held on the	day of	20 .

City/Town Clerk. 20

Received and entered in the records of location orders of the City/Town of Book

Massachusetts

Page

Attest: City/Town Clerk

I hereby certify that on 20, at o'clock, M at a public hearing was held on the petition of Massachusetts Electric Company d/b/a National Grid and VERIZON NEW ENGLAND, INC.

for permission to erect the poles, wires, and fixtures described in the order herewith recorded, and that we mailed at least seven days before said hearing a written notice of the time and place of said hearing to each of the owners of real estate (as determined by the last preceding assessment for taxation) along the ways or parts of ways upon which the Company is permitted to erect poles, wires, and fixtures under said order. And that thereupon said order was duly adopted.

City/Town Clerk.

Board or Council of Town or City, Massachusetts

CERTIFICATE

I hereby certify that the foregoing is a true copy of the location order and certificate of hearing with notice adopted by the of the City of Massachusetts, on the day of 20, and recorded with the records of location orders of the said City, Book , Page . This certified copy is made under the provisions of Chapter 166 of General Laws and any additions thereto or amendments thereof.

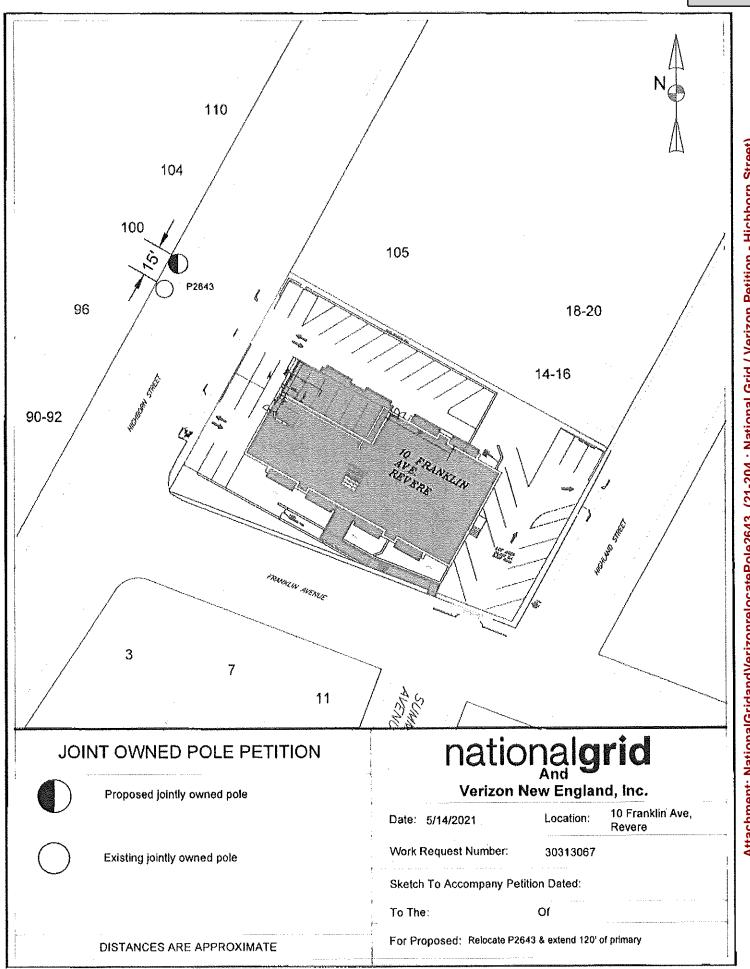
Attest:

City/Town Clerk

Abutter's List

svere
۵ گ
-
TOWN

ADDRESS	OWNER	OWNER INFO	PARCEL ID#
90-92 Hichborn St	Wilder Tamayo, Lina Palacio	92 Hichborn St, Revere, MA 02151	7-127-23
96 Hichborn St	Mariana Ortiz	96 Hichborn St, Revere, MA 02151	7-127-22
100 Hichborn St	Felix Aponte	100 Hichborn St, Revere, MA 02151	8-127-21
	104 Hichborn Street Rity Trust Julie A		
104 Hichborn St	Bentivegna Trustee	10 Gilway St, Saugus, MA 01906	8-127-20
		110 Lichhom St Davara MA 02151	01240
	Lecy INIOI ales		0-171-12
105 Hichborn St	Alma Mendoza	105 Hichborn St, Revere, MA 02151	8-127-27



Notice is hereby given, that the Revere City Council will conduct a public hearing on Monday evening, June 14, 2021 at 6:00 PM in the City Councillor Joseph A. DelGrosso City Council Chambers, Revere City Hall, Revere, MA 02151 on a petition submitted by National Grid to install an underground conduit from Pole #2643 on Hichborn Street, beginning at a point approximately 19' west of the centerline of the intersection of Hichborn Street and continuing approximately 45' feet in a northeast direction for the purpose of providing power for a new development.

A copy of the aforementioned proposed plan and petition is on file and available for public inspection, by appointment only, in the Office of the City Clerk, Revere City Hall, Revere, Massachusetts, Monday through Thursday from 8:15 A.M. to 5:00 P.M. and Friday from 8:15 A.M. to 12:15 P.M.

Attest:

Ashley E. Melnik City Clerk

Petition of the Massachusetts Electric Company d/b/a National Grid Of NORTH ANDOVER, MASSACHUSETTS For Electric conduit Location:

To City Council of Revere, Massachusetts

Questions contact – Sterling Ortiz 508-860-6288

Respectfully represents the Massachusetts Electric Company d/b/a National Grid of North Andover, Massachusetts, that it desires to construct a line of underground electric conduits, including the necessary sustaining and protecting fixtures, under and across the public way or ways hereinafter named.

Wherefore it prays that after due notice and hearing as provided by law, it be granted permission to excavate the public highways and to run and maintain underground electric conduits, together with such sustaining and protecting fixtures as it may find necessary for the transmission of electricity, said underground conduits to be located substantially in accordance with the plan filed herewith marked: Hichborn St - Revere - Massachusetts.

The following are the streets and highways referred to:

Plan # 30313067 Hichborn St - National Grid to install beginning at a point approximately 19' west of the centerline of the intersection of Hichborn St and continuing approximately 45' feet in a northeast direction. Install 2-4" conduit encased in concrete from pole 2643, 45ft northeast to customer lot to provide power for new development.

Location approximately as shown on plan attached

Massachusetts Electric Company d/b/a National Grid BY _____ *Robert Coulter*____ Engineering Department

Dated: May 20, 2021

Attachment: NationalGridInstallPole2643 (21-205 : National Grid Petition - Hichborn Street)

NORFO

ORDERED:

Notice having been given and public hearing held, as provided by law, that the Massachusetts Electric Company d/b/a National Grid be and it is hereby granted permission to excavate the public highways and to run and maintain underground electric conduits, together with such sustaining and protecting fixtures as said company may deem necessary, in the public way or ways hereinafter referred to, and to make the necessary house connections along said extensions, as requested in petition with said company dated the 20th day of May, 2021.

Said underground electric conduits shall be located substantially in accordance with the plan filed herewith marked - Hichborn St - Revere - Massachusetts. Plan # 30313067.

The following are the public ways or part of ways along which the underground electric conduits above referred to may be laid:

Hichborn St - National Grid to install beginning at a point approximately 19' west of the centerline of the intersection of Hichborn St and continuing approximately 45' feet in a northeast direction. Install 2-4" conduit encased in concrete from pole 2643, 45ft northeast to customer lot to provide power for new development.

I hereby certify that the foregoing order was adopted at a meeting of the					
, held on the					
** * * * * * * * * * * * * * * * * * * *	****	, 20			

Received and entered in the records of location orders of the City/Town of Book Page

Attest:

at, a public hearing was held on the petition of Massachusetts Electric Company d/b/a National Grid for permission to construct the underground electric conduits described in the order herewith recorded, and that I mailed at least seven days before said hearing a written notice of the time and place of said hearing to each of the owners of real estate (as determined by the last preceding assessment for taxation) along the ways or parts of ways upon which the Company is permitted to construct the underground electric conduits under said order. And that thereupon said order was duly adopted.

Packet Pg. 20

Packet Pg. 21

Revell

ORDERED:

Notice having been given and public hearing held, as provided by law, that the Massachusetts Electric Company d/b/a National Grid be and it is hereby granted permission to excavate the public highways and to run and maintain underground electric conduits, together with such sustaining and protecting fixtures as said company may deem necessary, in the public way or ways hereinafter referred to, and to make the necessary house connections along said extensions, as requested in petition with said company dated the 20th day of May, 2021.

Said underground electric conduits shall be located substantially in accordance with the plan filed herewith marked – Hichborn St - Revere - Massachusetts. Plan # 30313067.

The following are the public ways or part of ways along which the underground electric conduits above referred to may be laid:

Hichborn St - National Grid to install beginning at a point approximately 19' west of the centerline of the intersection of Hichborn St and continuing approximately 45' feet in a northeast direction. Install 2-4" conduit encased in concrete from pole 2643, 45ft northeast to customer lot to provide power for new development.

I hereby certify that the foregoing order was adopted	at a meeting of the	
, held on the		
		., 20

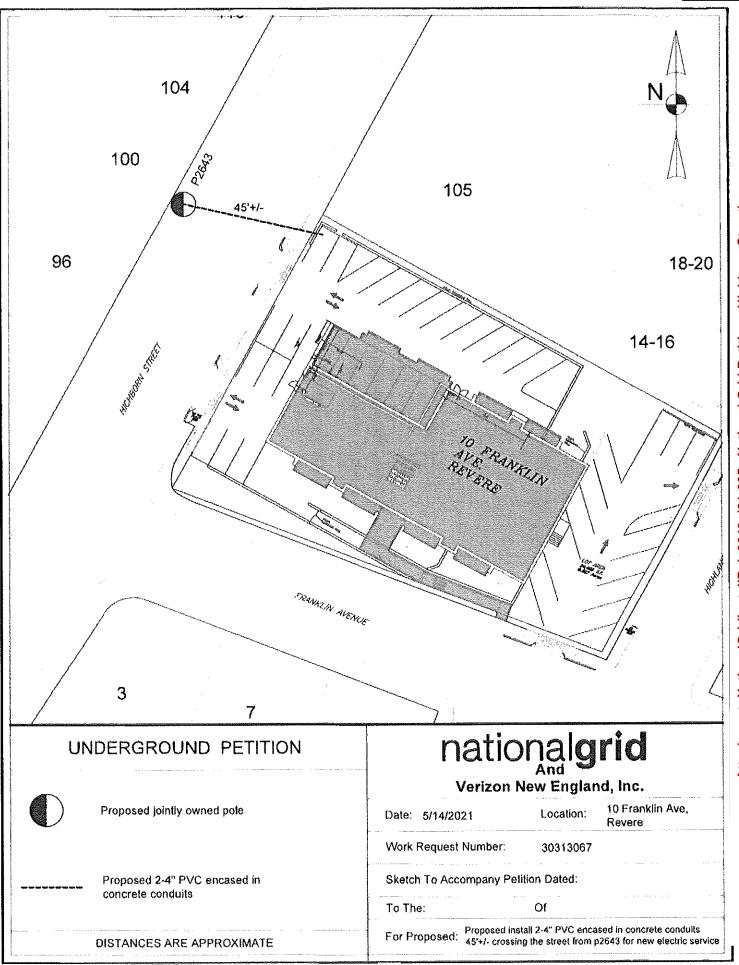
Received and entered in the records of location orders of the City/Town of Book Page

Attest:

Abutter's	ц Ю
	butter

U
100
0
1
Ŭ
Č
ż
-
-NA
No.
3

I UTN: Revere			
ADDRESS	OWNER	OWNER INFO	PARCEL ID#
90-92 Hichborn St	Wilder Tamayo, Lina Pafacio	92 Hichborn St, Revere, MA 02151	7-127-23
96 Hichborn St	Mariana Ortiz	96 Hichborn St, Revere, MA 02151	7-127-22
100 Hichborn St	Felix Aponte	100 Hichborn St, Revere, MA 02151	8-127-21
	104 Hichborn Street Rlty Trust Julie A		
104 Hichborn St	Bentivegna Trustee	10 Gilway St, Saugus, MA 01906	8-127-20
110 Hichborn St	Lecy Morales	110 Hichborn St, Revere, MA 02151	8-127-19
105 Hichborn St	Alma Mendoza	105 Hichborn St, Revere, MA 02151	8-127-27



PUBLIC HEARING

Notice is hereby given in accordance with the provisions of Chapter 40A of the Massachusetts General Laws and Sections 17.40.020 and 17.40.030 of the Revised Ordinances of the City of Revere that the Revere City Council will conduct a public hearing via remote participation on Monday evening, May 24, 2021 at 6:00 P.M. on the application of Louis Rubino, 744 Broadway, Revere, MA 02151 seeking permission from the Revere City Council to alter and extend the existing non-conforming retail/restaurant use to enable the appellant to utilize the outside patio space for up to 16 guests, increasing the capacity of the restaurant use to 34 guests at 744 Broadway, Revere, MA 02151.

A copy of the aforementioned proposed plan and application (C-21-09) is on file and available for public inspection, by appointment only, in the office of the City Clerk, Revere City Hall, Revere, Massachusetts, Monday through Thursday from 8:15 A.M. to 5:00 P.M. and Friday from 8:15 A.M. to 12:15 P.M.

Please use the link below to join the public hearing: <u>https://us02web.zoom.us/j/84663577845</u> Or Telephone: US: +1 301 715 8592 Webinar ID: 846 6357 7845

In accordance with an Executive Order issued on March 12, 2020 by Governor Baker, the public hearing as advertised will be held remotely. Remote meeting participation information will be published on the City Council agenda at least 48 hours in advance of the public hearing, not including weekends or holidays at <u>www.revere.org/calendar</u>. Alternatively, commentary on this public hearing may be submitted in writing to <u>amelnik@revere.org</u> or by mail to Office of the City Clerk, Revere City Hall, 281 Broadway, Revere, MA 02151.

Attest:

Ashley E. Melnik City Clerk

Revere Journal Check attached #105 05/05/2021 05/12/2021

PUBLIC HEARING

Notice is hereby given in accordance with the provisions of Chapter 40A of the Massachusetts General Laws and Sections 17.40.020 and 17.40.030 of the Revised Ordinances of the City of Revere that the Revere City Council will conduct a public hearing via remote participation on Monday evening, May 24, 2021 at 6:00 P.M. on the application of Louis Rubino, 744 Broadway, Revere, MA 02151 seeking permission from the Revere City Council to alter and extend the existing non-conforming retail/restaurant use to enable the appellant to utilize the outside patio space for up to 16 guests, increasing the capacity of the restaurant use to 34 guests at 744 Broadway, Revere, MA 02151.

A copy of the aforementioned proposed plan and application (C-21-09) is on file and available for public inspection, by appointment only, in the office of the City Clerk, Revere City Hall, Revere, Massachusetts, Monday through Thursday from 8:15 A.M. to 5:00 P.M. and Friday from 8:15 A.M. to 12:15 P.M.

Please use the link below to join the public hearing: <u>https://us02web.zoom.us/j/84663577845</u> Or Telephone: US: +1 301 715 8592 Webinar ID: 846 6357 7845

In accordance with an Executive Order issued on March 12, 2020 by Governor Baker, the public hearing as advertised will be held remotely. Remote meeting participation information will be published on the City Council agenda at least 48 hours in advance of the public hearing, not including weekends or holidays at <u>www.revere.org/calendar</u>. Alternatively, commentary on this public hearing may be submitted in writing to <u>amelnik@revere.org</u> or by mail to Office of the City Clerk, Revere City Hall, 281 Broadway, Revere, MA 02151.

Attest:

Ashley E. Melnik City Clerk

Revere Journal Check attached #105 05/05/2021 05/12/2021

1

Attachment: PH C-21-09 (21-169 : Special Permit - 744 Broadway)

FORM B

City of Revere, Massachusetts Revere City Council Application For Special Permit

All parts of this application and the attached documents shall be completed and submitted under the pains and penalties of perjury. Incomplete filings may be rejected.

The applicant must be prepared to present data that tends to indicate that the public convenience and welfare will be substantially served by granting the exception or permission requested. That the exception or permission requested will not tend to impair the status of the neighborhood; that the exception or permission requested will be in harmony with the general purposes and intent of the Revised Ordinances of the City of Revere.

I hereby request a hearing before the Revere City Council for the following:

- A. Application for Planned Unit Development Title 17, Chapter 17.20, Section 17.20.010, 17.20.200 (Revised Ordinances of the City of Revere),
- B. Application for Special Permit (Revised Ordinances of the City of Revere), Title 17, Chapter 17.16, Section _____.

C. Application for Special Permit for Alteration and Extension of Nonconforming Uses (Revised Ordinances of the City of Revere), Title 17, Chapter 17.40, Section 17.40.020.

1. Applicant submitting this application is:

Name: Louis Rubino

Address: 744 Broadway Revere, MA 02151

Tel. #:
617-780-2124

Email:
louis@cuttingboardrevere.com

2. Applicant is:
X

Tenant
Licensee

Owner
Other (Describe)

APPLICATION NO.

7.a

3. The following person is hereby designated to represent the applicant in matters arising hereunder:

Name: <u>Louis Rubino</u>

Title: Owner

Address: <u>35 Rossetti St Revere, MA 02151</u>

Tel. #: 617-780-2124

Email: louis@cuttingboardrevere.com

4. The land for which this application is submitted is owned by:

Name: Rubino Family Realty Trust

Address: <u>35 Rossetti St Revere, MA 02151</u>

Tel. #: _____978-501-4935_

5. The land described in this application is recorded in Suffolk County Registry of ______,

Book _____, Page _____,

6. Plans describing and defining the Exception to Use Regulations In Certain Districts, the Special Permit or Special Permit For Alteration and Extension of Nonconforming Uses are included herewith and made a part hereof and are titled and dated:

Lot # 24/441/3/ Sq. Ft. 2338.8

7. A map describing the land uses of adjacent and nearby properties is included and made a part of this application.

8. A locus map (8½" x 11") copy of City of Revere or USGS topographic sheet with site marked for which permit is requested is included and made a part of this application.

9A. Is the site of this application subject to the Wetland Protection Act (M.G.L., Chapter 131, Sec. 40A or Chapter 130, Sec. 105)?

yes



do not know

9B. Is the location of the site of this application within 100 feet of:

_____ a coastal beach; _____ salt marsh; _____ land under the ocean;

_____ do not know; ______no.

10. Describe the property for which this application is being submitted (including dimensions of land, existing buildings, if any, availability of utilities, sewer, water, etc.):

The property sits on .06717 acres and contains a mixed use building totaling 2338.8 sqft. 1100 sqft is used for the commercial(restaurant) space. The patio area is 680.85 sqft. The property currently has all utilities connected and current on payments.

11. What is the nature of the exception or special permit requested in this application?

The nature of the special permit is to be able to utilize the outside, enclosed patio space for the seating of up to 16 guests across 4 tables. We are requested to occupancy to be increased to 34 guests.

Date of denial by Building Inspector and/or Planning Board

I hereby certify under the pains and penalties of perjury that the foregoing information contained in this application is true and complete.

Signature of Applicant

Signature of Owner

Signature of Designated Representative

Received from above applicant, the sum of \$ ______ to apply against administrative and mailing costs.

Attachment: PH C-21-09 (21-169 : Special Permit - 744 Broadway)

Packet Pg. 29

5/2/2021 Date

Date

5/2/2021

Date

5/2/2021 Date

General Disclosure of Constituent Information Relative to Applications Submitted to the Revere City Council For Authorizations, Permits, Special Permits, Licenses, Variances, Orders of Conditions, Approvals, <u>Modifications and Amendments Which are Subject of Proceedings Before the Revere City Council</u>

1. Name and residential address of party submitting application:

Name:	Louis Rubino	
Address: _	35 Rossetti St Revere, MA 02151	

2. Name and residential address of each landowner on whose property subject matter will be exercised: (Attach additional pages, if necessary.)

Name: Louis Rubino Sr

Address: 35 Rossetti St Revere, MA 02151

3. If the party is a partnership, state the name and residential address of all partners within sixty (60) days of this application:

Partner's Name: _____

Address: _____

4. Name and residential address of each party to whom subject authorization will be issued:

Name: Louis Rubino

Address: 35 Rossetti St Revere, MA 02151

5. If the party is a trust, provide the name and residential address of each trustee and beneficiary within sixty (60) days of this application:

Trustee's Name: _____

Address: _____

The trust documents are on file at ______ and will be delivered upon request.

5. If the party is a joint venture, state the name and residential address of each person, form of company that is party to the joint venture within sixty (60) days of the filing of this application.

Joint Venture Name: _____

Address: _____

A copy of the Joint Venture agreement is on file at ______ and will be delivered upon request. Page 2 General Disclosure Form 7.a

Packet Pg. 30

7. If the party is a corporation, provide the name and residential address of each officer, director and shareholder owning more than 50% of the interest in the Corporation within sixty (60) days of the date of this application:

Officer's Name:	
Address:	
Director's Name:	
Address:	
Shareholder's Name: (50% or more) Address:	
8. If the party is a General Partnership, provide the name and residential address of each partner in the partnership within sixty (60) days of the date of this application.	
General Partner's Name:	
Address:	
9. If the party is a Limited Partnership, provide the name and residential address of each General Partner o Limited Partnership within sixty (60) days from the date of this application.	of the
General Partner's Name of Limited Partnership:	
Address:	
10. If the business is conducted under any title other than the real name of the owner, state the time wher place where, the certificate require by Mass. General Law, Chapter 110, Section 5, is on file:	n, and
Rubino's Restaurant LLC DBA: The Cutting Board	
The foregoing information is provided under the Pains and Penalty of Perjury.	

Signature of each party and landowner:

AL -6

6

Attachment: PH C-21-09 (21-169 : Special Permit - 744 Broadway)

Request for Finding of Fact - Special Permit

Now comes the applicant <u>Louis Rubino</u> who has applied to this Honorable City Council for a special permit for property located at <u>744 Broadway Revere, MA 02151</u> and asks that said Council make the following findings of fact:

- 1. That the proposed use would be in harmony with the general purpose and intent of the Zoning Ordinance for the following reasons:
 - (a) Use of property will not be changing, but only expanding into the outdoor area.
 - (b)
 - (c)
- 2. That the specific site is an appropriate location for such use for the following reasons:
 - (a) The outdoor area is well lit, flat, non slip, and handicap accessible.
 - (b) The large square footage allows for plenty of space between tables.
 - (c)
- 3. That the specific site has adequate public sewerage and water facilities and water systems for the following reasons:
 - (a) All sewage and water systems will face little impact.
 - (b)
 - (c)
- 4. That the use as developed will not adversely affect the neighborhood, for the following reasons:
 - (a) Locals have expressed extreme interest in outdoor seating and are more than welcoming to the prospect.
 - (b)
 - (c)

Page 2 Finding of Fact Form

- 5. That there will not be a nuisance or serious hazard to vehicles or pedestrians using Broadway for the following reasons:
 - (streets)
 - (a) Parking will barely be effected as there are 18 meter spots and 32 limited time parking spots within a 500 ft radius.
 - (b) The patio will not extend to the sidewalk or any area that effects pedestrian traffic.
 - (c)
- 6. That adequate and appropriate facilities will be provided for the proper use, for the following reasons:
 - (a) All accommodations are existing and will more than fulfill the needs of the increased occupancy.
 - (b)

(c)

Date: A

Respectfully submitted by: _____5/2/2021

To: Ric	hard Viscay	, Director	of	Finance
---------	-------------	------------	----	---------

- From: Ashley E. Melnik, City Clerk
- Subj: Review of Taxes, Assessments, Betterments and Other Municipal charges Relative to an Application for a City of Revere License and/or Permit.

Date: _____

Requested Return

Date:	
0000	

Hearin	g	
Date: .	• •	

In accordance with the provisions of Section 57(a), of Chapter 40 of the Massachusetts General Laws, and Title 3, Chapter 3.04, Section 3.04.020 of the Revised Ordinances of the City of Revere, I herewith request information relative to the payment of the City of Revere real estate taxes, assessments, betterments and other municipal charges concerning the following persons, corporations or business enterprises who have made application for a City of Revere license or permit or renewal thereof:

Name of Applicant: <u>Louis Rubino on behalf of Rubino's Restaurant LLC</u> (person, corporation or business enterprise applying for license or permit)

Address of Applicant: <u>744 Broadway Revere, MA 02151</u> (business address of above person, corporation or business enterprise)

Location Address: <u>744 Broadway Revere, MA 02151</u> (location of property for which license or permit is required.

Certification

Pursuant to M.G.L. Chapter 62C, Sec. 49A, I certify under the penalties of perjury that I, to my best knowledge and belief, have filed all state tax returns and paid all state taxes required by law.

Signature of Individual or Corporate Name

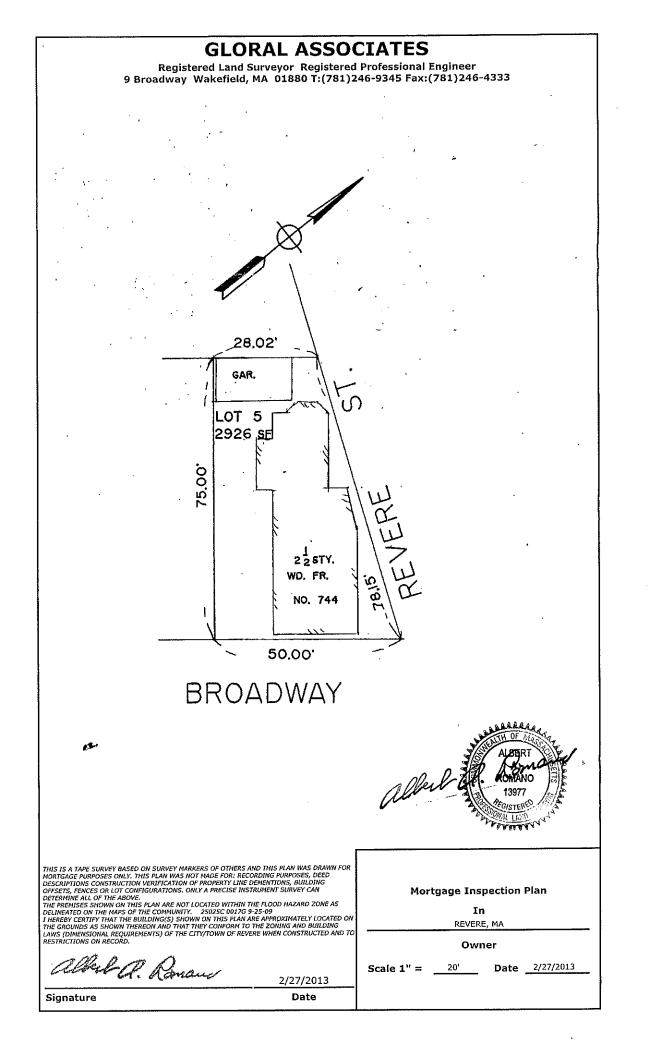
by: Corporate Officer (if applicable)

Certification

Pursuant to M.G.L. Chapter 40, Section 57(a), and Title 3, Chapter 3.04, Section 3.04.020 of the Revised Ordinances of the City of Revere, Massachusetts, I hereby certify, under penalties of perjury, that I have paid all City of Revere real estate taxes, water and sewer assessments and any other municipal charges required under law.

Signature of Individual or Corporate Name

by: _____ Corporate Officer (if applicable)



Packet Pg. 36

Ashley Melnik

From:	Louis Rubino <louis@cuttingboardrevere.com></louis@cuttingboardrevere.com>
Sent:	Thursday, April 29, 2021 6:08 PM
To:	Ashley Melnik
Subject:	Fwd: The Cutting Board Patio
Follow Up Flag:	Flag for follow up
Flag Status:	Completed

Hi Ashley,

This is what I received from Louis. Please see below.

------ Forwarded message ------From: Louis Cavagnaro <<u>lcavagnaro@revere.org</u>> Date: Thu, Apr 29, 2021 at 6:01 PM Subject: Re: The Cutting Board Patio To: Louis Rubino <<u>louis@cuttingboardrevere.com</u>>

Yes you need to apply to Site Plan to increase the nonconforming use of that business.

Louis Cavagnaro Acting Building Commissioner City of Revere Municipal Inspections 249R Broadway Revere, MA 02151 781-286-8197



From: Louis Rubino <<u>louis@cuttingboardrevere.com</u>> Sent: Thursday, April 29, 2021 10:13 AM



The City of REVERE, MASSACHUSETTS

BOARD OF ASSESSORS Dana E. Brangiforte John J. Verrengia Mathew M. McGrath

Request for Abutters List

Date: 5/4/21	
Property Location: 744	1 BROADWAY
Map: 24 Block:	441 Parcel: 3
Property Owner: RUBIA	VO FAMELY REALTY TRUST
Is request for special permit of	or variance? YES NO

If yes than 300Ft is required distance. If no, than please indicate requested distance below.

Requested Distance:

FT

Fee: \$80.00

Please make checks payable to City of Revere

Requester Information: Name: ITS VBINO Address: OSSETTE 57 02151 1 CC **Telephone:** 80-2124

281 BROADWAY · REVERE, MA 02151 · 781-286-8170 · FAX 781-286-8388

7.a

24	441 3					<u> </u>	1 of 1 RE	RESIDENTIAL		,	/ Total I
Map	Block Lot	¥	Lot2		Lot3	G	CARD	Revere	re use value:	seu: 460,000/ LUE: 486,800/	300/ 486,800
PROPERTY LOCATION	Direction/Street/City	IN PROCE	IN PROCESS APPRAISAL Use Code Land Size F	VAISAL SUMMARY			Land Vatue	Total Value	ASSESSED:	sar Ar	
BROADM FAMILY RE/	BROADWAY, REVERE Umi#: MILY REALTY TRUST	326		0.040 0.027	88	4,200	69 04	040	SW COR REVERE ST LOT 5	24/441/3/ GIS Ref	X
Owner 2: RUBINO LOUIS TRUSTEE Owner 3:	STEE	Total Card		0.067 0.067	248,500 248,500	4,200 4,200	234,100 234,100	486,800 486,800	Entered Lot Size	GIS Ref	T) return of
Street 1: 35 ROSSETTI ST Street 2:			Source: Market Adj Cost	dj Cost	Total Value p	Total Value per SQ unit /Card: 208.14			Land Unit Type: SF	Insp Date 09/23/20	Properties Inc.
Twn/City: REVERE StProv. MA Cutry	Own Occ:	PREV	PREVIOUS ASSESSMENT		. Vrd Items I and Size		Parcel II	24-441	-3 Notes Date	i11101!	USER DEFINED
1	Type:	2021		1212		1	486,800	Year End	12/15/2020	PRINT	Prior 1d # 2. Prior 1d # 3-
Owner 1: DESANTIS JOSEPH		5020	013 FV	240,400	•		455,300	455,300 Year End Roll	12/18/2019	05/04/21 09:51:25	Prior 1d # 1:
Owner 2: DESANTIS FRANCES Street 1: 50 ANN RD	1	2019		233,000				430,300 Tear End Roll 434,700 Year End Roll	12/19/2018	ງພຼ	Prior 1d # 3:
Twn/City/REVERE St/Prov MA Cntry		2012	013 FV V	133,200	4200	067 154,600 067 151,400 067 351,400		335,300 YEK 288,800 Year End Roll 200 000 Voor End	12/22/2016 12/22/2016	04/16/21 11:48:41	Prior Id # 1: Prior Id # 2:
Postai: 02151						VUT IN 191,400	700,002			mmograth	Prior d # 3:
NARRATIVE DESCRIPTION	احمط سمانمان ماممماقلمنا مم		SALES INFUKIMALIUN Grantor	edal Ref	o⊡voe Date	EX DISTRICT Sale Code	Sale Price	V Tst Verif	PAI ACCI.	11101	ASK Map: 24 Fart Dist
This parcel contains .uo/ Acres of land mainly classified as RES/COM with a MIXED OLD Building built about 1901, having	lano malniy classineo as Idino built about 1901, havino		DESANTIS JOSEP	5	11/5/2012	FAMILY		ON ON DO			Reval Dist
primarily ALUMINUM Exterior and 2339 Square Feet, with 2 Units, 0 Bath, 1 3/4 Bath, 2 HalfBaths, 6 Rooms, and 4 Bdrms.	2339 Square Feet, with 2 ths, 6 Rooms, and 4 Bdrms.		DESANTIS JOSEP UNKNOWN	21641-315 1/1	8/12/1997 1/1/1900	CONVENIENCE		99 No No No No			Year.
OTUED A SCECEMENTS											BldReason:
	Amount Com. Int		-						and a second provide the second se		CivilDistrict
											Ratio:
		BUIL	BUILDING PERMITS	Ş					ACTIVITY INFORMATION	NOIT	
		Date	e Number	Descrip	Ы	Last Visit Fed C	Fed Code F. Descrip	201	Π		Name
Item Code Description %	Item Code Description		11/23/2020 B20001537	OTHER Efrates	1,869 0	-		RECOVER EXISTING A	Ę	336	MATT MCGRATH
	water		18 G1800086	KITCHEN	8,000 C			INSTALL 3 PIECES O	3/6/2015 INFO AT DOOR		Patrick W
0	Sewer	7/29/2013	13 11224	Commerci	99,150 C			RMV 1ST FLR OR MIX	<u> </u>		Town
Censiis	Electri Fymnt	12/18/2012	12/18/2012 10503 5/10/2010 7707	Commerci	4,000 C			CEMO INT/DROP CEIL	L 11/1/2007 PERMIT	189	JIM HARRIS
Flood Haz		8/23/2006		ROOF	3,500 C			STRIP & REROOF			MATT MCGRATH
	Topo	· . ·			'			· · · · · · · · · · · · · · · · · · ·	11/12/2004 Change - H	114	SM
2	Gas	1							- I -	JL	
D SECTION (First 7	lines only)	1	-			-		Anderson and a second a	OIUI.	VERFICATION OF VISIT ROT DATE.	
Use Description LUC No of Units Code	Depth / Unit Type	Land Type	LT Base Factor Value	Unit Price Adj	Adj Neigh ^{Neigh} Influ	Neigh Neigh Infl 1 Influ Mod	% Infl 2	% Infl 3 % Apr	Appraised Att Spec J Value Class Land Code	de Fact Use Value	Notes
ONE FAM	2926 Sq Feet SITE	E		ഫ്	5.00 CA				80 326 40	234,100	- - - - - - - - - - - - -
P											
acke					· · · · · · · · · · · · · · · · · · ·		•				[
et Pg						· · · ·					7
	Total SF/SM:12926	Lan	Parcel LUC: 013 RES/COM	RES/COM	12	Prime NB Desc COMM AVG	G Dormit	Total	234.080 Sol Credit	Totat: 23	234.100 e
						oa : oheci		(21-109 : Opecial Fermint - 744 Broadway)			- •

	E	COMMENTS DA BOWB BB0. 2ND HEAT SYSTEM =	SKETCH FFL	
Sity HICZA - 2 Si URLES AT (LIV) Units; 2 Contat: 2 Foundation: 3 - RPK/STONE	A Bath: Rating: 3/4 Bath: 1 - Rating: AVERAGE		B (12)	
1 1	~	1	- 20	
Sec Wall: 8 - BRICK VEN 101%	6 OthrEix 1 Rating: AVERAGE	RESIDENTIAL GRID	4	
1	OTHER FEA	Jnits	FFL 13 FFL	-
Colori BEIGE	A Kits: 1 Rating: Avervace			
View / Desir.		Upper		
GENERAL INFORMATION			FFL 9	
Year Bit: 1901 Fff Yr Rir-				
326	Total Units:	rotals : RMs: 6 BRs: 4 Baths: HB/2	****	
Jurisdict Fact	Floor	REMODELING RES BREAKDOWN	110T	
Lump Sum Adi:	Name:	Jnit RMS BRS	28 SFL 28	
INTERIOR INFORMATION	NC) 125464)]		
Avg Ht/FL-8	AG - Avg-Good 25.	8 8		
1 - DRYWALL	Functional: Fconomic:			
	Special:	% Plumbing:		
Prim Finne 3 - HARDWOOD		% Heating:		
		% <u>General:</u> 11 6 4	SUB AREA SUB AREA DETAIL	
12 - CONCRETE	Basic \$ / SQ: 125.00	COMPARABLE SALES	Rate - AV Undepr Value Sub % Descrip %	Ou # Ten
Subfloor.	<u>∝</u>	Rate Parcel ID Typ Date Sale Price	FIRST FLUOK 1,189 130.240 154,358 Area Usbi 77 7796 SECOND FLOOR ARE 134,040 00 8520 EEL 1,400 DOCT 400	·
Electric:3 - TYPICAL	Const Adj : 0.93871701		BASEMENT 616 31.010 19,102 UAT	
	Other Features: 67409			
Int vs Ext: S	Grade Factor: 0.90			· · ·
Heat Type: 5 - STEAM	1.0000000	-		
	LUC Factor 1.00	WtAv\$/SQ: AvRate: Ind.Val	Net Sketched Area: 2,955 Total: 303,687	
% Heated: 100 % AC: 50		, m	Size Ad 2154 Gross Area 3546 FinArea 2339	
% Com Wal % Sprinkled	Depreciation: 85501	Special Features: 0 Val/Su Net: 84,09		5
	Model:	Serial # Serial # Serial #		ues, IIIC , , , ,
MARD ITEMS		 	13	
	Size/Dim · · (·Qual · Con · Year · · · Unit Pri	NB Fa Appr	dd/Fact Juris Value	
3 GARAGE DY 1231	A AV 1950		4,200	
· ·				
				844 () 8742 - 5
· · · · · · · · · · · · · · · · · · ·		: 		
	 	•••		
			A A A A A A A A A A A A A A A A A A A	
t Pg				
 J. 4(· · · · · · · · · · · · · · · · · · ·		7.a
0	Atta	Attachment: PH C-21-09 (21-169 : Specia	(21-169 : Special Permit - 744 Broadway)	
	nerven reterior (* 1971). Un andre en			

733 BROADWAY	17-276-10-0000	22 AMBROSE ST	17-276-7	744 BROADWAY	7.a
733 BROADWAY CONDO ASSOC 733 BROADWAY 733 BROADWAY REVERE, MA 02151	LUC: N/A	MARTINEZ JULIO J GUEVARA NOEMI 22 AMBROSE ST REVERE, MA 02151	LUC: 104	RUBINO FAMILY REALTY TRUST RUBINO LOUIS TRUSTEE 35 ROSSETTI ST REVERE, MA 02151	LÜÇ: 013
733 BROADWAY 1	17-276-10-1	765 BROADWAY	17-277-1	738 BROADWAY	24-441-4
WINMP LLC 733 BROADWAY UNIT 1 REVERE, MA 02151	LUC: 327	JÇ & Y REALTY GROUP, LLC 707 WESTERN AVE LYNN, MA 01905	LUC: 325	GUZMAN ESTHER J 738 BROADWAY REVERE, MA 02151	' LŲĆ: 104
733 BROADWAY 2	17-276-10-2	773 BROADWAY	17-277-2	756 BROADWAY	24-442-443-1
GRAINGER KATHLEEN 63 HIGH ST REVERE, MA 02151	LUC: 327	VERTUÇCIO RALPH JR SMITH DANNY S 80 WHITE ST EAST BOSTON, MA 02128	1.00: 355	A&M FOREIGN MOTORS, LLÇ P O BOX 45605 SOMERVILLE, MA 02145	LŲC. 031
733 BROADWAY 3	17-276-10-3	46 REVERE ST	17-277-25	REVERE ST	24-442-443-1A
OSORIO BRANT 733 BROADWAY UNIT 3 REVERE, MA 02151	LUC: 102	SALONORA LLC P O BOX 365 REVERE, MA 02151	LUC: "031	A&M FOREIGN MOTORS, LLC P O BOX 45605 SOMERVILLE, MA 02145	24-442-443-1A LUC: 337
733 BROADWAY 4	17-276-10-4	24 MALDEN ST	24-410-11	8 REVERE ST	24-442-443-2B
HERNANDEZ KELVIN 733 BROADWAY UNIT 4 REVERE, MA 02151	LUC: 102	PENNACCHIO JOHN PENNACCHIO TINA LMV 24 MALDEN ST REVERE, MA 02151	LUC: 104	8 REVERE STREET LLC 8 REVERE ST REVERE, MA 02151	LUC: 353
733 BROADWAY 5	17-276-10-5	16 MALDEN ST	24-410-12	8 ROSSETTI ST	24-442-443-55
ERAZO JANETH 733 BROADWAY REVERE, MA 02151	LUC: 102	DM REALTY NOMINEE TRUST DEMAINO LEONARD 61 TUCKERMAN ST REVERE, MA 02151	LUC: 326	NICOSIA NUNZIO LIFE ESTATE NICOSIA SANTA LIFE ESTATE 8 ROSSETTI ST REVERE, MA 02151	LUC: 104
733 BROADWAY 6	17-276-10-6	12 MALDEN ST	24-410-13	766 BROADWAY	24-442-443-61
PIO FAMILY TRUST PIO ANTHONY CO-TRUSTEE 733 BROADWAY UNIT 6 REVERE, MA 02151 745 BROADWAY	LUC: 102	RODRIGUEZ INGRID REYES REYES CELIN A 12 MALDEN ST REVERE, MA 02151 68 TUCKERMAN ST	LUC: 104	766 BROADWAY REALTY TRUST SANFILIPPO FRANK A TRUSTEE 120 WYLLIS AVE UNIT 106 BRITNEY PL EVERETT, MA 02149	
PERRIELLO RALPH C/O PERRIELLO AUTO REPAIR 737 BROADWAY	LUC: 332	CITY OF REVERE / LINCOLN C/O SUPERINTENDENT OF SCHOOLS 101 SCHOOL ST	LUC: 931		
REVERE, MA 02151		REVERE, MA			
35 REVERE ST XHENGQ ALKETA	17-276-12 LUC: 326	732 BROADWAY M C REALTY TRUST	24-441-1 LUC: 013		
35 REVERE ST REVERE, MA 02151		CLIFFORD MARK 14 DEACON DR MIDDLETON, MA 01949	مرد و برین	ار و چر چ کوژوروز و کردی بخش به میسیسی سید به ۱۰۰۰	
41 REVERE ST	17-276-13	MALDEN ST	24-441-2	US A TRUE & ATTEST OF THE RECORDS OF	
SHARADA ASSOCIATES BURG HARVEY 8333 SUMMERWOOD DR AUSTIN, TX 78759	LUC: 112	CITY OF REVERE CITY HALL 281 BROADWAY REVERE, MA 02151	LUC: 930 AUSI DATE:	ESSOR'S OFFICE OF T CITY OF REVERE (Jac. fraffic 5-4-2021	

Attachment: PH C-21-09 (21-169 : Special Permit - 744 Broadway)

PUBLIC HEARING

Notice is hereby given in accordance with the provisions of Chapter 40A of the Massachusetts General Laws and Sections 17.40.020 and 17.40.030 of the Revised Ordinances of the City of Revere that the Revere City Council will conduct a public hearing via remote participation on Monday evening, May 24, 2021 at 6:00 P.M. on the application of Rod Rivera, 97 Beach St., Malden, MA 02148 seeking permission from the Revere City Council to alter and extend the existing non-conforming office use to a non-conforming fast food/take-out use to enable the appellant to operate an ice cream and smoothie shop at 54 Yeamans Street, Revere, MA 02151.

A copy of the aforementioned proposed plan and application (C-21-10) is on file and available for public inspection, by appointment only, in the office of the City Clerk, Revere City Hall, Revere, Massachusetts, Monday through Thursday from 8:15 A.M. to 5:00 P.M. and Friday from 8:15 A.M. to 12:15 P.M.

Please use the link below to join the public hearing: <u>https://us02web.zoom.us/j/84663577845</u> Or Telephone: US: +1 301 715 8592 Webinar ID: 846 6357 7845

In accordance with an Executive Order issued on March 12, 2020 by Governor Baker, the public hearing as advertised will be held remotely. Remote meeting participation information will be published on the City Council agenda at least 48 hours in advance of the public hearing, not including weekends or holidays at <u>www.revere.org/calendar</u>. Alternatively, commentary on this public hearing may be submitted in writing to <u>amelnik@revere.org</u> or by mail to Office of the City Clerk, Revere City Hall, 281 Broadway, Revere, MA 02151.

Attest:

Ashley E. Melnik City Clerk

Revere Journal Check attached #259 05/05/2021 05/12/2021

PUBLIC HEARING

Notice is hereby given in accordance with the provisions of Chapter 40A of the Massachusetts General Laws and Sections 17.40.020 and 17.40.030 of the Revised Ordinances of the City of Revere that the Revere City Council will conduct a public hearing via remote participation on Monday evening, May 24, 2021 at 6:00 P.M. on the application of Rod Rivera, 97 Beach St., Malden, MA 02148 seeking permission from the Revere City Council to alter and extend the existing non-conforming office use to a non-conforming fast food/take-out use to enable the appellant to operate an ice cream and smoothie shop at 54 Yeamans Street, Revere, MA 02151.

A copy of the aforementioned proposed plan and application (C-21-10) is on file and available for public inspection, by appointment only, in the office of the City Clerk, Revere City Hall, Revere, Massachusetts, Monday through Thursday from 8:15 A.M. to 5:00 P.M. and Friday from 8:15 A.M. to 12:15 P.M.

Please use the link below to join the public hearing: <u>https://us02web.zoom.us/j/84663577845</u> Or Telephone: US: +1 301 715 8592 Webinar ID: 846 6357 7845

In accordance with an Executive Order issued on March 12, 2020 by Governor Baker, the public hearing as advertised will be held remotely. Remote meeting participation information will be published on the City Council agenda at least 48 hours in advance of the public hearing, not including weekends or holidays at <u>www.revere.org/calendar</u>. Alternatively, commentary on this public hearing may be submitted in writing to <u>amelnik@revere.org</u> or by mail to Office of the City Clerk, Revere City Hall, 281 Broadway, Revere, MA 02151.

Attest:

Ashley E. Melnik City Clerk

Revere Journal Check attached #259 05/05/2021 05/12/2021 FORM B

APPLICATION NO. DATE: 42/20/2

City of Revere, Massachusetts Revere City Council Application For Special Permit

All parts of this application and the attached documents shall be completed and submitted under the pains and penalties of perjury. Incomplete filings may be rejected.

The applicant must be prepared to present data that tends to indicate that the public convenience and welfare will be substantially served by granting the exception or permission requested. That the exception or permission requested will not tend to impair the status of the neighborhood; that the exception or permission requested will be in harmony with the general purposes and intent of the Revised Ordinances of the City of Revere.

I hereby request a hearing before the Revere City Council for the following:

- A. Application for Planned Unit Development Title 17, Chapter 17.20, Section 17.20.010, 17.20.200 (Revised Ordinances of the City of Revere),
- B. Application for Special Permit (Revised Ordinances of the City of Revere), Title 17, Chapter 17.16, Section <u>17.16.040</u>.
- C. Application for Special Permit for Alteration and Extension of Nonconforming Uses (Revised Ordinances of the City of Revere), Title 17, Chapter 17.40, Section 17.40.020.

1. Applicant submitting this application is:

83 83 85

2021 HAY - 4

 Name:
 Rod Rivera

 Address:
 97 Beach street Malden, Ma 02148

 Tel. #:
 781-389-2901

 2. Applicant is:
 Tenant _____ Licensee ____ Prospective Purchaser

 _____Owner
 Other (Describe)

8.a

Attachment: PH.C-21-10 (21-170 : Special Permit - 54 Yeamans Street)

8.a

3.	The following person is here	y designated to	represent the applicant in	matters arising hereunder:
----	------------------------------	-----------------	----------------------------	----------------------------

Name: Rod Rivera
Title: <u>construction supervisor and designer</u>
Address: 97 Beach Street Malden, Ma 02148
Tel. #: <u>781-389-2901</u>
4. The land for which this application is submitted is owned by:
Name: Alarco Daniel Lemus
Address: 686 Washington Street Revere, Ma 02151
Tel. #:857-247-0495
5. The land described in this application is recorded in Suffolk County Registry of,
Book <u>63594</u> , Page <u>308</u> . Certificate # (if registered),
Book, Page
6. Plans describing and defining the Exception to Use Regulations In Certain Districts, the Special Permit o Special Permit For Alteration and Extension of Nonconforming Uses are included herewith and made a par hereof and are titled and dated:
Lot # <u>ZI-359-1A</u> Sq. Ft. <u>619 SF</u>

7. A map describing the land uses of adjacent and nearby properties is included and made a part of this application.

8. A locus map (8½" x 11") copy of City of Revere or USGS topographic sheet with site marked for which permit is requested is included and made a part of this application.

9A. Is the site of this application subject to the Wetland Protection Act (M.G.L., Chapter 131, Sec. 40A or Chapter 130, Sec. 105)?

yes

no

do not know

9B. Is the location of the site of this application within 100 feet of:

_____a coastal beach; _____ salt marsh; _____ land under the ocean;

____ do not know; 📉 no.

8.a

10. Describe the property for which this application is being submitted (including dimensions of land, existing buildings, if any, availability of utilities, sewer, water, etc.):

The building is a one level commercial office space, build around 1920 it currently have city domestic water , sewer and gas service by national grid.

11. What is the nature of the exception or special permit requested in this application?

convert from and office space to an ice cream and smoothie vendor

Date of denial by Building Inspector and/or Planning Board

Dec 16,2020

I hereby certify under the pains and penalties of perjury that the foregoing information contained in this application is true and complete.

V L

Signature of Applicant

Signature of Owner

12 Date

12/30/20

Date

Signature of Designated Representative

Date

Received from above applicant, the sum of \$ ______ to apply against administrative and mailing costs.

General Disclosure of Constituent Information Relative to Applications Submitted to the Revere City Council For Authorizations, Permits, Special Permits, Licenses, Variances, Orders of Conditions, Approvals, Modifications and Amendments Which are Subject of Proceedings Before the Revere City Council

1. Name and residential address of party submitting application:

Name:	Rod Rivera	

Address: 97 Beach Street Malden, MA 02148

2. Name and residential address of each landowner on whose property subject matter will be exercised: (Attach additional pages, if necessary.)

Name: Alarco Daniel Lemus

Address: 686 Washington Street

3. If the party is a partnership, state the name and residential address of all partners within sixty (60) days of this application:

Partner's Name:

Address: _____

4. Name and residential address of each party to whom subject authorization will be issued:

Name:		

Address:

Address:

5. If the party is a trust, provide the name and residential address of each trustee and beneficiary within sixty (60) days of this application:

Trustee's Name:	

The trust documents are on file at ______ and will be delivered upon request.

5. If the party is a joint venture, state the name and residential address of each person, form of company that is party to the joint venture within sixty (60) days of the filing of this application.

Joint Venture Name:	 • 1++ 15 Minimutation and Accession	
Address:		

A copy of the Joint Venture agreement is on file at ______ and will be delivered upon request.

Page 2 General Disclosure Form

7. If the party is a corporation, provide the name and residential address of each officer, director and shareholder owning more than 50% of the interest in the Corporation within sixty (60) days of the date of this application:

Officer's Name:	
Address:	
Director's Name:	
Address:	
Shareholder's Name:	
(50% or more) Address:	
8. If the party is a General Partnership, provide the name and residential address of each partner in the partnership within sixty (60) days of the date of this application.	
General Partner's Name:	
Address:	
9. If the party is a Limited Partnership, provide the name and residential address of each General Partner of th Limited Partnership within sixty (60) days from the date of this application.	пe
General Partner's Name of Limited Partnership:	
Address:	
10. If the business is conducted under any title other than the real name of the owner, state the time when, a place where, the certificate require by Mass. General Law, Chapter 110, Section 5, is on file:	nd
The foregoing information is provided under the Pains and Penalty of Perjury. Signature of each party and landowner:	

Packet Pg. 49

8.a

Request for Finding of Fact – Special Permit

Now comes the applicant <u>Alarco Daniel Lemus</u> who has applied to this Honorable City Council for a special permit for property located at <u>54</u> <u>Yeamans Street</u> and asks that said Council make the following findings of fact:

- 1. That the proposed use would be in harmony with the general purpose and intent of the Zoning Ordinance for the following reasons:
 - (a) we will only open day peek time allowed and no after hours activities
 - (b)
 - (c)
- 2. That the specific site is an appropriate location for such use for the following reasons:
 - (a) It will be of a family oriented place to get together and spend quality time
 - (b)
 - (c)
- 3. That the specific site has adequate public sewerage and water facilities and water systems for the following reasons:
 - (a) It will only be using the existing sewer and water for the preparations of the products being sold
 - (b)
 - (c)
- 4. That the use as developed will not adversely affect the neighborhood, for the following reasons:
 - (a) The renovation will not change the size of the building nor increase the height
 - (b)
 - (c)

Page 2

Finding of Fact Form

- 5. That there will not be a nuisance or serious hazard to vehicles or pedestrians using Yeamans Street for the following reasons: (streets)
 - (a) the store will only be for quick serving and not a place to hang out .
 - (b)
 - (c)
- 6. That adequate and appropriate facilities will be provided for the proper use, for the following reasons:
 - (a) For serving to the public only
 - (b)
 - (c)

Date: _____

Respectfully submitted by: _____

To:	George	Anzuoni,	Director	of	Finance
	000.80	,	an 0000.	٠.	

From: Ashley E. Melnik, City Clerk

Subj: Review of Taxes, Assessments, Betterments and Other Municipal charges Relative to an Application for a City of Revere License and/or Permit.

Date: _____

Reques	sted Return	
Date:		
_		

Hearing Date:

In accordance with the provisions of Section 57(a), of Chapter 40 of the Massachusetts General Laws, and Title 3, Chapter 3.04, Section 3.04.020 of the Revised Ordinances of the City of Revere, I herewith request information relative to the payment of the City of Revere real estate taxes, assessments, betterments and other municipal charges concerning the following persons, corporations or business enterprises who have made application for a City of Revere license or permit or renewal thereof:

Name of Applicant: <u>Alarco Daniel Lemus</u> (person, corporation or business enterprise applying for license or permit)

Address of Applicant: <u>686 Washington Street Revere, MA 02151</u> (business address of above person, corporation or business enterprise)

Location Address: <u>54 Yeamans Street Revere ,Ma</u> (location of property for which license or permit is required.

Certification

Pursuant to M.G.L. Chapter 62C, Sec. 49A, I certify under the penalties of perjury that I, to my best knowledge and belief, have filed all state tax returns and paid all state taxes required by law.

Signature of Individual or Corporate Name

by: Corporate Officer (if applicable)

Certification

Pursuant to M.G.L. Chapter 40, Section 57(a), and Title 3, Chapter 3.04, Section 3.04.020 of the Revised Ordinances of the City of Revere, Massachusetts, I hereby certify, under penalties of perjury, that I have paid all City of Revere real estate taxes, water and sewer assessments and any other municipal charges required under law.

Signature of Individual or Corporate Name

by: _____ Corporate Officer (if applicable)

General Property Data

Parcel ID 21-359-1A Parcel ID RB --

Prior Parcel ID RB --Property Owner ALARCO DANIEL LEMUS

Mailing Address 686 WASHINGTON ST

City Revere Mailing State MA

Mailing State MA Zip 02151 ParcelZoning RB Account Number 21/359/1A/

Property Location 54 YEAMANS ST Property Use OFFICE Most Recent Sale Date 6/17/2020 Legal Reference 63594-308 Grantor BIRD DOG INVESTMENTS LLC, Sale Price 180,000

Land Area 0.014 acres


Current Property Assessment

Card 1 Value Building Value 104,600	Xtra Features ₀ Value	Land Value 49,500	Total Value 154,100
	Building De	scription	
Building Style OFFICE	Foundation Type CC	DNC BLOCK	Flooring Type CARPET
# of Living Units 1	Frame Type CC	DNCRETE	Basement Floor N/A
Year Built 1920	Roof Structure FL	AT	Heating Type FLOOR FURN
Building Grade GOOD	Roof Cover TA	R+GRAVEL	Heating Fuel GAS
Building Condition Very Good	Siding BF	RICK	Air Conditioning 0%
Finished Area (SF) 480	Interior Walls DF	RYWALL	# of Bsmt Garages 0
Number Rooms 0	# of Bedrooms 0		# of Full Baths 0
# of 3/4 Baths 0	# of 1/2 Baths 1		# of Other Fixtures 0

LOT D2 EASEMENT 24422-306

Narrative Description of Property

This property contains 0.014 acres of land mainly classified as OFFICE with a(n) OFFICE style building, built about 1920, having BRICK exterior and TAR+GRAVEL roof cover, with 1 unit(s), 0 room(s), 0 bedroom(s), 0 bath(s), 1 half bath(s).



Disclaimer: This information is believed to be correct but is subject to change and is not warranteed.

Mayor

The City of REVERE, MASSACHUSETTS

BOARD OF ASSESSORS Dana E. Brangiforte John J. Verrengla Mathew M. McGrath

Request for Abutters List

Date: 3/15/2021	-						
Property Location: 54 YEAMANS STREET							
Map: 21	Block: 359	Parcel: 1A					
Property Owner:	ALARCO DANIEL LEMU	JS					
Is request for spec	ial permit or varia	ance? YES	<u>NO</u>				
If yes than 300Ft is distance below.	s required distanc	e. If no, than please in	dicate requested				
Requested Distance:							
FT							
Fee: \$80.00							
Please make checks payable to City of Revere							
Requester Information:							
Name: ROD RIVERA							
Address: 97 BEACH STREET							
MALDEN,MA 02148							
Telephone: 781-389	-2901						

281 BROADWAY • REVERE, MA 02151 • 781-286-8170 • FAX 781-286-8388

Both Ld Ld3 Ld3 <thl3< th=""> <thl3< th=""> <thl3< th=""></thl3<></thl3<></thl3<>	Bock Lot Lot3 Lot3 Lot3 Lot3 Lot3 Lot3 Exercise Ex	Bioth Lot Lot3 CARD Revorces OW Description Descriprescription Descriprescription	21 359	-	1A 1			~		COMMERCIAL		ADDDAICED.	Total Card	/ Total Parcel
Control Control <t< th=""><th>The control is in the control is interval is inte</th><th>Direction Level <thlevel< th=""> Level Level</thlevel<></th><th>Block</th><th></th><th>ot</th><th>Lot2</th><th>Lot3</th><th>U</th><th>CARD</th><th>8</th><th></th><th>USE VALUE:</th><th>154,10</th><th></th></t<>	The control is in the control is interval is inte	Direction Level Level <thlevel< th=""> Level Level</thlevel<>	Block		ot	Lot2	Lot3	U	CARD	8		USE VALUE:	154,10	
Construction District	Build Street Up of the cost under the cost under the cost under the cost of the cost under the cost of the cost under the cost unde	Description Description Less Care End Name Less Care Less Care Less Care Less Care Constrained Name Constrained Name <thconstrained name<="" th=""> <thconstrained name<="" th=""></thconstrained></thconstrained>			IN PROCESS	APPRAISAL SL	7			, , , , , , , , , , , , , , , , , , ,		ASSESSED:	154,10	
13T 13M 0.014 0.014 0.010 0.0	Str Deficient Dot of the base of the base of	Total memory in the second state 0014 104,000 45,000 154,100 Total memory is 4,000 Total	Direction/S EAMANS ST, REVE Unit#	IreeVCity	Use Code 340	Land Size Buik 0.014	8		00	99	DI D2 EASEMENT 24422-306		r Acct 359/1A/ S Ref	
Est Mathematical control 04000 <td>CST Texter list of the constraint of the con</td> <td>131 Total Family (internet) 0041 104,000 45,500 154,100 Total Land Fight Total Land Fight</td> <td></td> <td></td> <td>Total Card</td> <td>0.014</td> <td>104,600</td> <td></td> <td>49,500</td> <td>154,100</td> <td>Entered Lot Size</td> <td>8</td> <td>S Ref</td> <td></td>	CST Texter list of the constraint of the con	131 Total Family (internet) 0041 104,000 45,500 154,100 Total Land Fight			Total Card	0.014	104,600		49,500	154,100	Entered Lot Size	8	S Ref	
Matrix Source lifeterial (act Total value per 20 unit Coat Provertise List Provertise List <th< td=""><td>With Description Stores Monte Ad Cost Total Value and South Cost Total Value and</td><td>With Constraint Source [Martet Ard Cost Total Value Part Cost Total Value Part Cost Total Value Part Cost Total Value Mart Cost</td><td>CTON ST</td><td></td><td>Total Parcel</td><td>0.014</td><td>104,600</td><td></td><td>- I</td><td>154,100</td><td>Total Land: 619</td><td></td><td>1</td><td>Datriot</td></th<>	With Description Stores Monte Ad Cost Total Value and South Cost Total Value and	With Constraint Source [Martet Ard Cost Total Value Part Cost Total Value Part Cost Total Value Part Cost Total Value Mart Cost	CTON ST		Total Parcel	0.014	104,600		- I	154,100	Total Land: 619		1	Datriot
Influence Percello 21-355-14 Description	Initi Description Percent District Part Access from the second secon	Part Month Part Noise Part No	10 10 10		Source: M	arket Adj Cost	Total Value	per SQ unit /Car	rd: 321.04	/Parcel: 321.04	Land Unit Type: SF	10/18/1	Late	Properties Inc.
Image: Construction Constr	Unit Dem Occ Dem Occ <thdc< th=""> <thdc< th=""> Dem Occ</thdc<></thdc<>	UD Own Occ. Tar Yr. Use Tey Tar Yr. Use Tey Tar Yr. Use Tey Notes			PREVIOUS A	SSESSMENT					-359-1A			SER DEFINED
Theft Dots FN 10580 0 FN 10580 0 FN	Thread: Thread: Control Contro Control Control <th< td=""><td>Type: Type: <th< td=""><td>Cntry</td><td>Own Occ:</td><td>Tax Yr Use C</td><td>at Bidg Value</td><td></td><td></td><td>Total Value 1 /</td><td></td><td>es</td><td></td><td>1</td><td>rior Id # 1: RB</td></th<></td></th<>	Type: Type: <th< td=""><td>Cntry</td><td>Own Occ:</td><td>Tax Yr Use C</td><td>at Bidg Value</td><td></td><td></td><td>Total Value 1 /</td><td></td><td>es</td><td></td><td>1</td><td>rior Id # 1: RB</td></th<>	Cntry	Own Occ:	Tax Yr Use C	at Bidg Value			Total Value 1 /		es		1	rior Id # 1: RB
Metric Lic. 2001 340 7100 0 014 4400 65300 6530016 Date Provide <	Metric: 2020 30 PTO: 14 44.00 65.300	Milling LLC- Constrained (2010) State (2011) State (Type:					154,100		End Roll			rior Id # 2:
Image: 1 Constrained	Interinst. 2000 34 IV 47,000 0 014 45,000 65,000% 66,000%	MetristLic 2020 340 FV 41,700 0 014 44,800 65,300 65,300 65,300 65,300 65,300 75,100 122 Unit 2017 340 FV 41,700 0 0.14 41,800 85,300 85,300 85,300 85,300 85,300 85,300 85,300 85,300 122 2017 340 FV 41,100 0 0.14 22,000 75,100 75,100 72 122 2017 340 FV 44,100 0 0.14 32,000 74,100 122 2016 FX 44,100 0 0.14 32,000 74,100 122 2016 FX FX 1000/Tese Feld 1000/Tese Feld 121 122 2016 FX FX 14,100 1.44,100 164,100 174 121 2016 FX FX 122 22000 100 164,100 164,100 174			[86,300 patc			7-	nor Id # 3;
Image: Second	Image: Second	Month Contract Same Mill	VVESTMENTS LLC		340					86,300 Yea		8		rior id # 1:
Image Time Face of a transmission Face of a transmis	Image: Sign of the state of the st	TDV 2016 340 V 44,100 0 0.14 32,000 75,100 75,			340					83.500 Yea				nor Id # ?-
UNIT Dist 3 - 0. V 44.100 0. 0.44.100 76.100 * 76.100 * 76.100 * 76.100 * 76.100 * 76.100 47.55.04 Perci # 2.2 ON SALES INFORMATION TAX DISTRCT 76.100 76.100 * 76.100 * 76.100 * 76.100 76.100 * 76.100	UT Dist 340 FV 44.100 0.14 2000 75.00 Vear End Rei 112222016 303120 112220115 303120 112220115 303120 112220115 303120 112220115 303120 112220115 303120 112220115 303120 112220115 303120 112220115 303120 112220115 303120 112220115 303120 112220115 303120 112220115 303120 112220115 303120 112220115 303120 112220115 303120 112220115 303120 112220115 303120 112220115 303120 112220015 11220015	UV DD1 340 V 44.100 0.14 32.000 76.100			340					81.100 YEF		· L	Time	rior 1d # 1.
With and mark build	UT Dots 340 Fv1 44100 01 Trd 2000 75,000 75,000 75,000 75,000 75,000 75,000 75,000 75,000 75,000 75,000 75,000 75,000 75,000 75,000 75,000 75,000 75,000 75,000 75,000 76,00	IDV 2016 340 0141 32.000 76,100			340					76,100 Yea		15	- <u> </u>	nor 1d # 2:
OM SALES INFORMATION TAX DOFTRICT PAT ACCT. Bet Carl Section and the sectin and the section and the section and the section and th	ON ALLES INFORMATION TAX DISTRICT PAI ACCT. 64/1 Acc Nits 9 bit about statistications git about stating about stating about stating about statistications	ON SALES INFORMATION TAX DISTRICT Part P Sof land marking classified as go built activity classified activity clast acting go built activity clast activity classified activity	l crity		340	ļ				76,100 Yea				rior ld # 3;
evidence and beam invession and	Contraction Contraction Call Plane Type Contraction Call Plane V Tet Veter Ter Fact Display 00 state factor fraging Execution	Solution Caratter Legal Ref Type Date Sale Code Sale Price V Tat. Verif 90 built abour 1900, howing BPIO Do RNEST Eise Do Source Feat, with 1 Umit, 0 Eise Doto RNEST Eise Doto RNE E			SALES INFOI	RMATION	,	TAX DISTRICT			PAT ACCI			ASR Map: 21
Bits bits of the first state Bits Dool (Net First)	Open list and right and	Top bill about 1320, having ab bill about 1320, having bill square Feet with 1 Unit, 0 BIRD DOG INVEST NEARENTY TRUS. ES539-306 BI/172020 En 159,000 No No 80 Square Feet with 1 Unit, 0 NEA REALTY TRUS. 8235001 979,2006 NOL PERS FR 159,000 No No 80 Square Feet with 1 Unit, 0 NEA REALTY TRUS. 8032006 982,2006 982,2006 982,2006 No No 80 Square Feet with 1 Unit, 0 NEA REALTY TRUS. 8032005 982,2006 982,2006 982,2000 No No No Amount Com. Init Scass-200 982,2006 982,2000 No 993,000 No No No Amount Com. Init Scass-200 982,5001 224,500 Subscole 23,500 No No No Amount Com. Init NUKNOWN 21492/233 5610 No No 20,200 No No No Amount Com Last Visit Fed Code ERScole 104,200 No No No No Amount Code Descrip Communit Code ER	KIP I I UN	v claceifiad ac	Grantor		Type Date			V Tst		otes		Fact Dist
Rest Privatoriment Extra comment Extra comment <td>Of Suggestion Difference Differenc Differenc Differ</td> <td>Minority of the come, and 0 bdim. PEXMOUTH PUB.L 20019-261 10031/2019 FR04000 No No R comms, and 0 bdim. PEXMOUTH PUB.L 6/032-304 9/032001 6/032000 No No No Amount Com.init PEXNOUTS COTT 9/82/2005 5/85/2001 6/14/30 No No<!--</td--><td>E Ruilding built about '</td><td>y classifica as 1020 herrinn</td><td>BIRD DOG INVE</td><td>8</td><td></td><td></td><td></td><td>NO No</td><td></td><td></td><td></td><td>Reval Dist</td></td>	Of Suggestion Difference Differenc Differenc Differ	Minority of the come, and 0 bdim. PEXMOUTH PUB.L 20019-261 10031/2019 FR04000 No No R comms, and 0 bdim. PEXMOUTH PUB.L 6/032-304 9/032001 6/032000 No No No Amount Com.init PEXNOUTS COTT 9/82/2005 5/85/2001 6/14/30 No No </td <td>E Ruilding built about '</td> <td>y classifica as 1020 herrinn</td> <td>BIRD DOG INVE</td> <td>8</td> <td></td> <td></td> <td></td> <td>NO No</td> <td></td> <td></td> <td></td> <td>Reval Dist</td>	E Ruilding built about '	y classifica as 1020 herrinn	BIRD DOG INVE	8				NO No				Reval Dist
Rooms, and 0 bernit. Instream 10140010 bits	Recominant Mex Rest/Timuts Bits 23:164 Production Section Disconsistent Common LeandRead Amount Commit Mex Rest/Timuts Bits 23:164 Production Section Bits 2000 No No No Bits 2000 No No Bits 2000 No No No No No Bits 2000 No No No No No Bits 2000 No	Ficons, and 0 bdm. IREA REALTYTRUS 61823-164 9192019 FORCLOSURE 161,450 No No Amount Com. Int 0000 No 100 RENZO 58262001 0000 No No Amount Com. Int 0000 No 100 RENZO 5255001 000 No No Amount Com. Int 0000 No 100 RENZO 5255001 000 No No SASSO 24422307 5255001 000 No No No NixNowwi 21492239 6191997 CHD>SALE 23,000 No No SASSO 2442230 2442230 730/CC Latz2307 5255001 000 No MixNowwi 21492239 610/11997 CHD>SALE 23,000 No No MixNowwi 21492239 610/11997 CHD>SALE 23,000 No No Sever Date Number Description 100,000 No No Sever Date Number Description 23,000 No No Sever Date Number Description 10,000 No No Sever Date Number Description 24,000 No No Sever Date Number Description 24,000 No 10,0	. Duiwing built about or and 480 Square Fee	et. with 1 Unit. 0	PLYMOUTH PUE		10/31/20	(T						Year
Amount Communt Communt <th< td=""><td>Amount Commit Sasso <</td><td>Amount Committy StereNULIST SCOTT 40356-200 98/2006 INCL PERS FIR 142_500 ho No Amount Committy Committy SARENOLUST SCOTT 2344432 23442000 80.500 ho No No Amount Committy SARENOLUST SCOTT 2492733 \$11917907 CHDPSALE 120,000 ho No No SARENO Jacobia SARENO Jacobia SARENO Jacobia SARENO Jacobia SARENO Jacobia <</td><td>Bath, 0 Rooms, and 0</td><td>) Bdrm.</td><td>NEA REALTY TF</td><td></td><td>9/19/201</td><td>_</td><td></td><td>l i</td><td>و میاند. می از این می از این می از این می از این می این اور می این این می این می این می این این این این این ای این این این این این این این این این این</td><td>- -</td><td></td><td>andReason.</td></th<>	Amount Commit Sasso <	Amount Committy StereNULIST SCOTT 40356-200 98/2006 INCL PERS FIR 142_500 ho No Amount Committy Committy SARENOLUST SCOTT 2344432 23442000 80.500 ho No No Amount Committy SARENOLUST SCOTT 2492733 \$11917907 CHDPSALE 120,000 ho No No SARENO Jacobia SARENO Jacobia SARENO Jacobia SARENO Jacobia SARENO Jacobia <	Bath, 0 Rooms, and 0) Bdrm.	NEA REALTY TF		9/19/201	_		l i	و میاند. می از این می از این می از این می از این می این اور می این این می این می این می این این این این این ای این این این این این این این این این این	- -		andReason.
Amount Committy Secretazio Suzanzio	Amount Com int Bisson	Amount Com. Int. BULORENZO 35644432 2/2/4/2307 5/2/5/201 5/1/5/201 5/2/201 5/2/201 5/			GRENQUIST SC		9/8/2006		-					BidPoscon.
Amount Com Int Unknown Exercted Exercted <th< td=""><td>Amount Com.int Boston 23,000 lo lo No INVISIONI 2442/301 54391997 CHPSALE 120,000 lo lo No INVISIONI 21492/2391 6/19/1997 CHPSALE 120,000 lo lo No Materia No 1492/2391 6/19/1997 CHPSALE 120,000 lo lo No Materia No 1492/2391 6/19/1997 CHPSALE 120,000 lo lo No Materia No 1450/201 Each Date Number 2500 lo No <t< td=""><td>Amount Com. Int BASSO 2442230 V 54/32200 HDS-SALE Z3,500 No No Minut 21492739 6/19/1997 CHDS-SALE 120,000 No No Minut 21492730 6/19/1997 CHDS-SALE 120,000 No No Minut Date Number Description 750 C Lest Visit Fed Code F. Descrip 1/1/30/2016 Meter Code Description 1/130/2016 4543 Genu Topic Date Exampt Emetr Code Description 1/130/2016 4543 Genu 1/130/2016 1/130/2016 1/130/2016 1/130/2016 Sewer Emetr Code Description Number Comment Date 1/130/2016 Exampt Exampt Exampt Exampt Comment Context in 1/130/2016 1/130/2012 1/130/2012 1/130/2012 1/130/2012 1/130/2012 1/130/2012 1/130/2012 1/130/2012 1/130/2012 1/130/2012 1/130/2012 1/130/2012 1/130/20<</td><td>- 1</td><td>********</td><td>DILORENZO</td><td>36544-82</td><td>2/24/200</td><td>ĺ</td><td></td><td></td><td></td><td></td><td></td><td></td></t<></td></th<>	Amount Com.int Boston 23,000 lo lo No INVISIONI 2442/301 54391997 CHPSALE 120,000 lo lo No INVISIONI 21492/2391 6/19/1997 CHPSALE 120,000 lo lo No Materia No 1492/2391 6/19/1997 CHPSALE 120,000 lo lo No Materia No 1492/2391 6/19/1997 CHPSALE 120,000 lo lo No Materia No 1450/201 Each Date Number 2500 lo No No <t< td=""><td>Amount Com. Int BASSO 2442230 V 54/32200 HDS-SALE Z3,500 No No Minut 21492739 6/19/1997 CHDS-SALE 120,000 No No Minut 21492730 6/19/1997 CHDS-SALE 120,000 No No Minut Date Number Description 750 C Lest Visit Fed Code F. Descrip 1/1/30/2016 Meter Code Description 1/130/2016 4543 Genu Topic Date Exampt Emetr Code Description 1/130/2016 4543 Genu 1/130/2016 1/130/2016 1/130/2016 1/130/2016 Sewer Emetr Code Description Number Comment Date 1/130/2016 Exampt Exampt Exampt Exampt Comment Context in 1/130/2016 1/130/2012 1/130/2012 1/130/2012 1/130/2012 1/130/2012 1/130/2012 1/130/2012 1/130/2012 1/130/2012 1/130/2012 1/130/2012 1/130/2012 1/130/20<</td><td>- 1</td><td>********</td><td>DILORENZO</td><td>36544-82</td><td>2/24/200</td><td>ĺ</td><td></td><td></td><td></td><td></td><td></td><td></td></t<>	Amount Com. Int BASSO 2442230 V 54/32200 HDS-SALE Z3,500 No No Minut 21492739 6/19/1997 CHDS-SALE 120,000 No No Minut 21492730 6/19/1997 CHDS-SALE 120,000 No No Minut Date Number Description 750 C Lest Visit Fed Code F. Descrip 1/1/30/2016 Meter Code Description 1/130/2016 4543 Genu Topic Date Exampt Emetr Code Description 1/130/2016 4543 Genu 1/130/2016 1/130/2016 1/130/2016 1/130/2016 Sewer Emetr Code Description Number Comment Date 1/130/2016 Exampt Exampt Exampt Exampt Comment Context in 1/130/2016 1/130/2012 1/130/2012 1/130/2012 1/130/2012 1/130/2012 1/130/2012 1/130/2012 1/130/2012 1/130/2012 1/130/2012 1/130/2012 1/130/2012 1/130/20<	- 1	********	DILORENZO	36544-82	2/24/200	ĺ						
Minimum Invision Praticity Normal Minimum Comment Date Normal Normal Normal Normal Normal Normal Normal Normal Normal Normal Normal Normal Severit Normal Normal Severit Severit 1000 Severit Normal Normal Severit Severit 1000 Severit Normal Normal Severit Severit 1000 Severit Normal Normal Severit Normal Normal Severit Severit 1000 Severit Normal Normal Severit Severit Normal Severit Severit Normal Severit Severit Normal Severit Severit Normal Severit Normal Normal Severit Severit Normal Severit Normal	Mile Control Zitazzia Gityribit Zitazzia Gityribit Activity InFORMATION Bit % Item Control Zitazzia Gityribit Control Bit	NUMMOWN Z1442/234 6/14/1139/ ZULUDING ACTIVIT 8 BUILDING Date Number Descrip Comment 9 water Date Number Descrip Comment Date 13322 ALUDING FEMITS ACTIVIT Date Number Description 9147 Nation 1013/2006 3803-1 Resident C/0 Livis FOR SUPPORTIN 10718/2011 11303/2005 Sewer Electri C Livis FOR SUPPORTIN 10718/2011 Electri Electri C Livis FOR SUPPORTIN 10718/2011 Electri Electri C Resident C Sewer Electri Electri C Resident C Sewer 10718/2011 Electri Electri C Resident C Sever 1272/2005 Street Street C Resident C Sever 1272/2005 Electri Lopo Street C Resident C Sever Street Districtor Nation Nation Nation Nation Filtee Street Adprinting Nation Nation Sever	Amount	Com. Int	SASSO	24422/307	5/25/200		23,			AND A DESIGNARY OF A DESIGNARY AND A DESIGNARY		
BUILDING FERMITS ACTIVITY INFORMATION % Item Code Descrip Amount Col Last Visit Feat Pair Amount % Item Code Descrip Amount Col Last Visit Feat Pair Amount % Item Code Descrip Amount Col Last Visit Feat Pair Amount % Item Code Descrip Amount Col Last Visit Feat Pair Pair % Water Electin Descrip Rescription Bioin 2500 Last Visit Feat Pair Pair % Water Electin Distribution Electin 1322 ALUN PENHIT 1322 ALUN PENHIT 1332 ALUN PENHIT 1333 ALUN PENHIT 1333 ALUN PENHIT 1334 Tony D % Code Description Penhit Mair Mair 1332 ALUN PENHIT 1336 ALUN PENHIT 1334 Tony D <	BULDING PERMITS Comment Date Mumber Descrip Amount COMMEnt Descrip Amount Comment Date NMATION 11/30/0706 6466 5100 2500 List 252 Election 273 Period Bytholic Field	Mathematical and the secret of the secret			IUNKNOWN	21492/239	6/16/198		120					Katio:
Bulle Dire Discrete Amount Content Antifit Microsoft Date Water Dote Description 101/3201/14/2006 Amount 2501 Water Dote Description 101/3201/14/EXMATION 372 Swer Silen 7561 1332 AUM SIGN 101/3201/14/EXMATION Water Dote Description 101/3201/14/EXMATION 372 Swer Exercit Introving 128/2000/14/EXMATION 166 Sign Integration 128/2000/14/EXMATION 166 167 Sign Integration 128/2000/14/EXMATION 166 172/20/20/20/20/20/20/20/20/20/20/20/20/20	Build Dire Description Contract Feed code F. Description ACTIVITY INFORMATION Name Date Number 2500 Last Visit Feed code Exact 372 Periodic Name Date Number 2500 Last Visit Feed code 550 2500 1016.000 377 Periodic 372 Periodic 165 372 165	BUILDING FERMITS ACTIVIT % Hern Code F. Descrip Comment % Hern Code Exercise 13323 ALUM SIGN % Nater 625/1956 3229-1 Resident C Exercise 1031/2006 436 550/10 10/16/2017 Exercise 13323 ALUM SIGN 10/16/2017 10/16/2017 Exercise 13323 ALUM SIGN 10/16/2017 10/16/2017 Exercise Resident C Lunstance 10/16/2017 Exercise Nater C Lunstance 10/16/2017 Exercise S229-1 Resident C 12/12/201 Exercise S229-1 Resident Al 10/16/201 Exercise Unit Noter Al 12/16/202 Safeet Safeet Safeet Safeet Safeet Safeet Safeet Safeet Safee												
Time Code Lutes Numerity Lutes Numerity Lutes Numerity Lutes Numerity	M Item Code Lessop Amount Comment No Lesson Amount Lesson Partix N write 1103/2016 4036 5101 1322.4LW.Sometic 372 Partix 1756/20010 Partix 473 Partix 1756/20010 Partix 1756/20010 Partix Partix Partix Partix Partix Partix Partix	Amount Comment Comment <thcomment< th=""> <thcomment< th=""> <thco< td=""><td></td><td></td><td></td><td>RMITS</td><td></td><td>_ I</td><td></td><td></td><td></td><td>ORMATION</td><td></td><td></td></thco<></thcomment<></thcomment<>				RMITS		_ I				ORMATION		
% Item Code Description Instruction feature Server	% Item Code Description Intervention Town	% Item Code Description Matter Code Description Matter Mat	1		Date Nu	aper	Amount C/O	_ I	I Code F. Descr	10 0701		Result		_ I
Mill Unit Tree LULS FUK SOFT REBIOF TOWNTOWN FERMIN TOWN FERMIN <td>Volume Birling Unit Hattollo Hold Handles Hold Handles</td> <td>Mini- Unit Type Land Type Appraised Alt % Mini- Mini-</td> <td>1 tem</td> <td>Code Descripti</td> <td></td> <td></td> <td>100/</td> <td>CONTRACTOR IN CONTRACTOR IN CONTRACTOR IN CONTRACTOR INCOME.</td> <td>and the first of the second second</td> <td>13AZ ALUM SIL</td> <td></td> <td>NUKEU</td> <td></td> <td></td>	Volume Birling Unit Hattollo Hold Handles	Mini- Unit Type Land Type Appraised Alt % Mini-	1 tem	Code Descripti			100/	CONTRACTOR IN CONTRACTOR IN CONTRACTOR IN CONTRACTOR INCOME.	and the first of the second	13AZ ALUM SIL		NUKEU		
Mill Unit Type Land Type <thland th="" type<=""> Land Type Land Type<!--</td--><td>Mill District of the second outset Control Instruction (million of the second outset) Destruction (million of the second outset) Destruction (million of the second outset) Destruction outset Destruction outset<</td><td>Mill Distribution Distribution Distribution Distribution Distribution Initial Unit Type Land Type Land Type Land Type Adj Neigh Neigh Initial Sign: Initial SGFeet SIFE 1.0 0 16 5.00 CA Neigh Initial % Milla %</td><td>water</td><td></td><td>9/14/2006</td><td></td><td>2'200 C</td><td></td><td></td><td>LVLS FOR SUP</td><td></td><td>Mil</td><td></td><td></td></thland>	Mill District of the second outset Control Instruction (million of the second outset) Destruction (million of the second outset) Destruction (million of the second outset) Destruction outset Destruction outset<	Mill Distribution Distribution Distribution Distribution Distribution Initial Unit Type Land Type Land Type Land Type Adj Neigh Neigh Initial Sign: Initial SGFeet SIFE 1.0 0 16 5.00 CA Neigh Initial % Milla %	water		9/14/2006		2'200 C			LVLS FOR SUP		Mil		
Mill Unit Mill Mill Mill Mill Mill Mill Mill Sign: Land Lype Land Land Color Sign: Value Sign: Value Class Unit Mill Mill Mill Spec J Sign: 1.0 0 16 Soo(A Mill Mill Spec J Sign: 1.10 0 16 Soo(A Mill Spec J	¹¹²⁰ Mit Unit Type Land Type Land Type Value Value Value Sq Feet STE 1.0 0 (6 5.00 CA Mathematical Science Value Sq Feet STE 1.0 0 (6 5.00 CA Value Class Value Sq Feet STE 1.0 0 (6 5.00 CA Value Class Value Sq Feet STE 1.0 0 (6 5.00 CA Value Class Value Sq Feet STE 1.0 0 16 5.00 CA Value Class Value Sq Feet STE 1.0 0 16 5.00 CA Value Class Value Sq Feet STE 1.0 0 16 5.00 CA Value Class Value Sq Feet STE 1.0 0 16 5.00 CA Value Value	N/ Unit Type LT Base Unit Adj Neigh Influ Meigh Influ Sign: Sq Feet SITE 1.0 0 16. 5.00 CA Influ Meigh Influ Meigh Influ Meigh	Cowor		1		<u></u>			KOF KEKOUF	11/28/2000 MEP	N NNP		
N/L Unit Type Land Type Land Type Value Notes Sq Feet SITE 1.0 0 16 5.00 CA Motes A9,520 0 16 5.00 CA 49,520 0 49,500	¹ <td>Mill Unit Type LT Sqreet Street Sqreet Street Sqreet Street</td> <td>OCWEI</td> <td></td> <td></td> <td></td> <td></td> <td></td> <td></td> <td></td> <td>12/6/2001 Cha</td> <td>лде - Н</td> <td>٦Ļ</td> <td></td>	Mill Unit Type LT Sqreet Street Sqreet Street Sqreet Street	OCWEI								12/6/2001 Cha	лде - Н	٦Ļ	
M, Unit Type Land Type Land Type Value Unit Sign: Value Sign: Value Value Value Value Value Notes Sign: Value Value Value Value Value Value Sign: Value Value Value Value Value Value Sign: Value Value Value Value Value Value Sign: Value Value Code Factor Value Value Sign: Value Code Factor Value Value Value Sign: Value Code Factor Value Value Value Sign: Value Code Factor Value Value	M/ M/ M/ M/ M/ M/ Unit Type Land Type Land Land Value Safeet SITE 1.0 0 16 5.00 CA Safeet Safeet Safeet 49,520 0 19,520 Safeet Safeet Safeet 1.0 0 16 Safeet Safeet 1.0 0 16 5.00 CA Safeet Safeet Safeet 1.0 0 16 Safeet Safeet Safeet 1.0 1.0 1.0 Safeet Safeet Safeet 1.0 1.0 1.0 Safeet Safeet 1.0 1.0 1.0	Image: Note of the second s										*		
M ¹ Unit Type Land Type Land Type Land Type Land Code Fact Use Value Notes Sq Feet SITE 1.0 0 16 5.00 CA Infl % Infl % Spec J Fact Use Value Notes Sq Feet SITE 1.0 0 16 5.00 CA Infl % Infl % Infl 2 % Infl 3 % Appraised Alt % Spec J Fact Use Value Notes	N/ Unit Type LT Base Unit N/ Unit Type LT Base Unit N/ Unit Type LT Base Unit N/ Mile Appräsed Att Spec J Safeet Sign Value Code Fact Use Value Safeet Sife 1.0 0 16. 5.00/CA Appräsed Safeet Safeet Safeet 1.0 0 16. 5.00/CA Safeet Safeet Safeet Safeet 1.0 1.0 1.0 Safeet Safeet Safeet 1.0 1.0 1.0 1.0	Image: Note of the second s										*		
Ní Unit Type LT Base Unit Ní Unit Type Land Type Land Type Value So Feet STE 10 0 16. 5.00CA Nils Nils Nils Nils Nils So Feet STE 10 0 16. 5.00CA	M/ Unit Type Land Type Land Type Land Type Land Type Land Type Land Code Factor Value Value Value <td>M Unit Type LT Base Unit Adj Neigh Infl % Infl % Infl Sq Feet SIE 10 0 16 5.00 CA Mod Infl % Infl %</td> <td></td>	M Unit Type LT Base Unit Adj Neigh Infl % Infl % Infl Sq Feet SIE 10 0 16 5.00 CA Mod Infl % Infl %												
N/ Sign: Vertification of visit Not Value Init Unit Type Land Type Land Sign: Vertification of visit Not Value Notes Sign: Vertification of visit Notes J Sign: Vertification of visit Notes Vertification of visit Vertification of visit Notes Vertification of visit Vertification of visit Notes	M' Mit Unit Type Land Type Land Type Land Type Land Type Land Type Land Code Factor Value Code Factor Value Sq Feet STE 1.0 0 16 5.00 CA Mit Mit Value Code 49,500 Sq Feet STE 1.0 0 16 5.00 CA Mit Mid 49,520 0 49,520 0 St Feet St Feet St Feet 1.0 0 16 5.00 CA 49,520 0 49,500 St Feet St Feet St Feet 1.0 0 16 5.00 CA 49,500 1 St Feet St Feet St Feet 1.0 0 16 5.00 CA 49,500 St Feet St Feet 1.0 0 16 5.00 CA 1 49,500 St Feet St Feet St Feet St Feet 1.0 1 1.0 1	h / Unit Type LT Base Unit Mid Unit Type LT Base Unit Adj Neigh Infi 1 % Infi 2 % Infi 3 % Appraised Att 9 SqFeet SITE 1.0 0 16 5.00CA M 49,520												and a subscription of a subscription of the su
N/ Unit Type Land Type Land Type Land Type VERFICATION OF WEIT WOT EATA N/ Unit Type Land Type Land Type Vertification of Weigh Notes N/ Unit Type Land Type Land Cases Vertification of Weigh Notes SqFeet 10 0 16. 5.00CA Notes Value Cases Vertification of Weigh SqFeet 11.0 0 16. 5.00CA Notes Value Cases Vertification of Weigh SqFeet 11.0 0 16. 5.00CA Notes Vertification of Weigh Vertification of Weigh SqFeet 10. 0 16. 5.00CA Notes Vertification of Weigh Vertification of Weigh SqFeet 11.0 0 16. 10. 16. 10. 149,520 0 149,520 149,520 Vertification 10. 10. 10. 10. 10. 10. 10. 10. 10. 10. 10. 10. 10. 10. 10. 10. 10. 10. 10.	Mill Unit Type LT Base Unit Value Spec J hill Unit Type Land Type Land Type Spec J Ret/Car10N OF WRIT NOT Data hill Unit Type Land Type Land Type Factor Value Price J hill Noigh Influ Mod Influ Mod Influ Wold use Code Fact Use Value Sq Feet SITE 1.0 0 16 5.00 CA Influ Mod Influ 49,520 0 49,500 Sq Feet SITE 1.0 0 16 5.00 CA Influ Mod 49,520 0 49,500 Sh Feet SITE 1.0 0 16 5.00 CA Influ 49,500 0 10,550 Sh Feet SITE 1.0 0 16 5.00 CA Influ 49,500 Sh Feet SITE 1.0 0 16 5.00 CA Influ 49,500 Sh Feet SITE Parcel LICF Prime NB DescICOMM AVG Total-I 49,500	h / Unit Type Land Type La	Street			Taman be Mandah Andre Sandar Sandar Andreas Andreas Andreas Andreas Andreas Andreas Andreas Andreas Andreas And								<pre></pre>
h/ hlt Unit Type LT Base Unit Sq.Feet STE 1.0 0 16. 5.00CA Infl % Infl % Neigh Infl % Neigh Infl % Neigh Infl % Neigh Infl % Infl % Appraised Alt % Spec J Sq.Feet STE 1.0 0 16. 5.00CA Infl % Infl % Value Class % Land Code Fact Use Value Notes 49,520 0 49,520 0 49,500 10. 49,520 10. 49,520 10. 40,500 10.	h/ Unit Type LT Base Unit Type LT Base Unit Type Land Type <thland th="" type<=""> Land Type <</thland>	h / Unit Type Land Type Factor Value Price Add Neigh Infl % Infl % Infl % Infl % Infl % Yalue Class 49,520	Gas:									N TUPWI DE WOLT N	ADT PATA	
C No of Units Depth / Unit Type Land Type Land Type Land Type Land Type Land Type Value Class Value Class Value Notes 619 Sq Feet SITE 1.0 0 16 5.00 CA Mod Land Code Factor Value Class Value Class Value	7 No of Units Depth / Duit Type Land Type Land Type Land Type Land Code Factor J Factor Factor Value Code Fact Use Value 619 Sq Feet SITE 1.0 0 16. 5.00 CA Mod Infl 1 % Infl 2 % Infl 2 % Paraised Alt % % 99.520 0 49,500 49,500 49,500 49,500 10	No of Units Deptit / Deptit / PriceUnits Unit Type Land Type Land Type Land Type Land Type Appraised Alt % Spec 619 Sq Feet STE 1.0 0 16. 5.00 CA Mod Mif 1 % Infl 3 % Appraised Alt % Spec 619 Sq Feet STE 1.0 0 16. 5.00 CA 49,520 0 49,520 0 1 49,520 0 1 49,520 0 1	irst 7 lines only)				,						N N N N N N N N N N N N N N N N N N N	
	Intracting Fature Fraction value Fraction value		No of Units	Unit Type	57	ti ce	Neigh	Neigh Infl	8 Infl	Infl 3	Alt %	- 2	Use Value	Notes
	Sq Feet SITE 1.0 0 16 5.00 CA Total SSISM-l619 10 10 0 10 10	Sq Feet STE 10 0 16 5.00 CA 4 49.520			Factor	Price	····	DOM			Class	g		***************************************
	Total: 1 Tot		619				5.00 CA						49,500	
	Parcel I.I.C: 340 OFFICE Prime NB Desci COMM AVG													
	Parcel LIC: 340 OFFICE Trotal: Trotal: 49.5201 Shill Credit													
	Parcel LIC: 340 OFFICE Prime NB DescriptionMM AVG Total: 49.5201 Snl Credit 1 Total:													
	Parcei I I IC: 340 DFFICE Prime NB Desch COMM AVG Total: 49.520 Shi Credit Triai:													
	Parcel LIC-1340 DEFICE Prime NB DesciCOMM AVG Total: 49 5201 Snl Credit Total:		-				····							
Attachment: PH.C-21-10 (21-170 : Special Permit - 54 Yeamans Street)														J

			More N
Allach Barger Barger (1) Sciol (NOW 3) 355-000 A 6.013. Allach Barger Barger (1) Sciol (NOW 3) 355-000 A 6.013. Allach Barger Barger (1) Sciol (NOW 3) 355-000 A 6.013. Allach Barger Barger (1) Fill (1) Barger Barger (1) Fill (1) Allach Barger Barger (1) Fill (1) Fill (1) Fill (1) Fill (1) Night Barger Barger (1) Fill (1)	Juris.	D/S Dep LUC Fact NB Fai App	Size/Dim Qual Con Year
Conversion Allane Reduct Solution Allane Solution Allane Reduct Solution Allane Solution Allane Allane Solution Allane Solution Allane <			
A Baltin Balti	AssessPro Patriot Properties,	0 104600	Certural Vac: INC Depreciation: 27807 % Sprinkled Depreciated Total: 104607
A Bath Feature Reliable All Bath Good How V2-330-001 A 0.015. A A Bath Feature Reliable All Bath Feature Reliable Reliable All Bath Feature Reliable Reliable Reliable All Bath Feature Reliable R	Ad 480 Gross Area 480 FinArea		% AC: Adj Total: 132414
A Baltin Reading Genomic Fill	Net Sketched Area: 480 Total: 97	AvRate:	1 12 - FLOOR FURN NBHD Mod: 1 LUC Factor 1.00
A Baltit Finding Good Now 27:399-001 A B 0.015. Image: State of the			- GAS Gra
A. Baltin Rading 64-001 NOW 21-356-001 A & 0.018. 30% A. Baltin Rading Resting Resting 30% OTHER FEATURES Resting Resting Resting 30% Resting Resting Resting Resting <t< td=""><td></td><td></td><td>- TYPICAL OU</td></t<>			- TYPICAL OU
A Bath Rating Goott NOW 21335001A & 0 018. 11 3/4 Bath Rating Restore			3 - TYPICAL
A Bath Rating Boot NOW 21-555-001A & 0.018. A Bath Rating Rating A Bath Rating A Hath Rating Bath	FIRST FLOOR 460 202.210 97,0601 Area Usb Type	Parcel ID Typ Date	Size Adj.: 1.2500000 R
1 34 Bath Rating: 1 34 Bath Rating: 1 34 Bath Rating: 12 Bath Rating: Rating: 12 Bath Rating: Rating: 12 Bath Rating: Rating: 130% Otherke: Rating: 141 Bath Rating: Rating: 130% Otherke: Rating: 141 Bath Rating: Rating: 150% Otherke: Rating: 150% Rating: Is Res Grid 150% Rating: Is Res Grid 150% Rating: Is Res Grid 16 Proce Rating: 17 Rating: Is Res Grid 16 Proce Rating: 17 Rating: Is Res Grid 18 Res: Baths: 19% Overnite: Total 19% Overnite: 10% 19% Overnite: 10% 10% General: 10% 10% General: 10%	Bescription Area - SQ Rate - AV Undepr Value Sub % Descrip % Qu	COMPARABLE SALES	Basic \$ / SO: 79 00
1 348 Bath Rating: 1 12 Bath Rating: 1 12 Bath Rating: 1 12 Bath Rating: 01% OtherFix Rating: 01% Rating: Items ond Desc: 1 Rating: Rating: 1 Rating: Rating: 1 Ratin: Rating	AREA		
1 A Bath Rating 1 A Bath Rating 1 A Bath Rating 1 A Gath Rating 1 A Gath Rating 1 A Gath Rating 1 A Gath Rating 1 Bath Rating 1 Bath Rating 00% OthFire Rating 01% OthFire Rating 01% Kits Rating 01% Rating Reside Fr UR DR D K FR RR BR FB HE L O 0 OthFire Rating 1 DEPRECIATION Units 1 Total Units Interior 1 Total Units Interior 1 Total Units Res Grid Desc: 1 Res Grid Desc: Isf. Res Grid Desc: 1 Res Grid Desc: Isf. Res Grid Desc: 1 No Unit Res BREAKDOWN Economic No Unit No Unit 1 Baths HB/1 1 Mathem 1 Bath 1 Bath 1 Bath 1 Bath 1 Bath 1 <td></td> <td>Heating.</td> <td>- TYPICAL Override:</td>		Heating.	- TYPICAL Override:
Image: Substrate of the sector of the sec		· –	- PLASTER 50 % Special:
A Bath: Rating: 14 Bath: 134 Bath: 12 A Bath: 12 A 19th: 12 A 19th: 12 Rating: 12 A 19th: 12 Rating: 12 A 19th: 12 Rating: 12 Rating: 12 Rating: 12 Rating: 12 Rating: 130% Oth/Fix: Rating: Rating: 112 Rating: 113 Rating: 114 Rating: 110 Res Grid 110 Rating: 111 Rating: 111 Rating: 111 Rating: 111 Rating: 112 Rating: 113 Rating: 114 Rating: 114 Rating: 115 Rating: 116 Rate	16		DRYWALL Functional:
1 A Bath: Rating: 1 A Bath: Rating: 1 A Bath: Rating: 112 Bath: 112 Bath: Rating: 0 OthFix: Rating: 0 A HBth: Rating: 0 A HBth: Rating: 0 A HBth: Rating: 0 A HBth: Rating: 0 A Kits: Rating: 0 A Kits: Rating: 0 Rest Grid Desc: 1 A Kits: Rating: 0 Rating: A Level VISTue: Rating: A Level VISTue: Rating: Uppet 0 Other Uppet 0 M1 Other 0 Other Uppet 0 M1 Other 0 M1 Other 0 MS: BRs: 1 Total Units: REMODELING RES BREAKDOWN Exterior: Name: Interior: Noutit RMS: 1 Interior:		b	Phys Cond: VG - Very Good 21.
1 A Bath Rating 1 A Bath Rating 11 A Bath Rating 112 Bath: 112 Rating: Rating: 112 Bath: Rating: Rating: 0 OtheFix: Rating: 0 No. Rating: 112 Bath: Rating: Rating: 0 NERE Realing: Reside: 0 No. Reside: 112 Bath: Rating: Reside: 0 NERE Realing: Reside: 0 No. Reside: Reside: 1 A Kits: Rating: Reside: 1 Rating: Inst Res Grid Desc: 1 Reside: FR RB RF BH L O 0 No. Inst: Baths: HB1 1 Iodal: RNS: Baths: HB1 1 Iodal: RES BEAKDOWN			
1 A Bath Rating: 1 34 Bath Rating: 1 34 Bath Rating: 1 30% OthFix 12 A HBth Rating: 12 A Kits: Rating: 130% OthFix Rating: 0 Fipi: Rating: 130% Rating: It units 130% It units It units 1400% It		No Unit RMS ARS	st Mod:
A Bath: Rating: 1 34 Bath: Rating: 30% OthrFix: Rating: 30% OthrFix: Rating: 1/2 Bath: 1 Rating: 1/2 Bath: 1 Rating: 0 A JOBh Rating: 1/2 Bath: 1 Rating: 0 Norrest: Rating: 0 Norrest: Rating: 0 Norrest: Rating: 0 Resident L GRID NSFlue: Rating: NUSFlue: Rating: Nuccation: Upper Nuccation: Upper Now: Intel: Now: Intel:			Fart 4
A Bath: Rating: A Bath: Rating: Mark A Bath: A Bath: Rating: Stable Rating: A 30/b Rating: A Bath: Rating: A Bath: Rating: A HBth: Rating: A Kits: Rating: Kits: Rating: A Kits: Rating: A Kits: Rating: A Kits: Rating: A HBth: A Kits: Rating: A Upper VSFlue: Rating: A HBt: A HB A A Kits: Rating: A Kits: Rating: A HBt: A HB A A Kits: Rating: A HBt: A HB A A		RMs: BRs: Baths:	Eff Yr Blt:
1 A Bath: Rating: 1 A Bath: Rating: 12 A 3QBth Rating: 12 A 3QBth Rating: 12 A 3QBth Rating: 12 A 3QBth Rating: 12 Rating: Rating: 130% OthrFix: Rating: 0 OTHER FEATURES Ist Res Grid 15: Rating: Ist Res Grid 15: Rating: Level Frpit: Rating: Level VSFlue: Rating: Level FY LR DR D. K. FR RR BR FB HB L 0 Other Upper	FFL		
1 -1 STORY A Bath: Rating: 1 Total:1 3/4 Bath: Rating: 2 - CONC BLOCK A 30Bth Rating: 3 - CONCRETE 1/2 Bath: 1 7 - BRICK A 30Bth Rating: 6 - STUCCO 30 % OthrFix: 7 - BRICK A HBth: Rating: 6 - STUCCO 30 % OthrFix: 7 - BRICK A HBth: Rating: 4 - FLAT OthrFix: Rating: 4 - FLAT Kits: Rating: 4 - TAR+GRAVEL A Kits: Rating: 4 - TAR+GRAVEL A Kits: Rating: 4 - TAR+GRAVEL A Kits: Rating: 1 A Kits: Rating: Other	29		WSFlue:
- 1 STORY A Bath: Rating: I Total: 1 A Bath: Rating: - CONC BLOCK A 30Bth Rating: 59-001 NOW 21-359-001A & 0 01B. - CONC BLOCK A 30Bth Rating: 59-001 NOW 21-359-001A & 0 01B. - CONCRETE 1/2 Bath: 1 Rating: AVERAGE 59-001 NOW 21-359-001A & 0 01B. - CONCRETE 1/2 Bath: 1 Rating: AVERAGE 59-001 NOW 21-359-001A & 0 01B. - STUCCO 30% OthrFix: Rating: 59-001 NOW 21-359-001A & 0 01B. - FLAT 1/2 Bath: 1 Rating: Rating: 59-001 NOW 21-359-001A & 0 01B. - FLAT OthrFix: Rating: RESIDENTIAL GRID - FLAT OthrFix: Rating: 1st Res Grid Desc: - TAR+-GRAVEL Kits: Rating: Level FY LR DR D K FR RB R FB HB L 0			red A Kits:
- 1 STORY A Bath: Rating: I Total: 1 Rating: - CONC BLOCK A 3QBth Rating: - STUCCO 301% OthrFix: Rating: A HBth: Rating: - STUCCO 301% OthrFix: - FLAT OTHER FEATURES Ist Res Grid		FY LR DR D K FR RR BR FB HB L	- TAR+GRAVEL Kits:
-1 STORY A Bath: Rating: Total:11 3/4 Bath: Rating: - CONC BLOCK A 30Bth Rating: - CONC BLOCK A 30Bth Rating: - CONCRETE 1/2 Bath: 1 BRICK A HBth: Rating: - STUCCO 30%. OthrFix:			- FLAT
- 1 STORY A Bath: Rating: 1 Total:11 3/4 Bath: Rating: - CONC BLOCK A 30Bth Rating: - CONCRETE 1/2 Bath: 1 Rating: AVERAGE		RESIDENTIAL GRID	- STUCCO 30 %
Type. Type. Sty Ht 1 - 1 STORY A Bath: Rating: Units: 1 Total: 1 3/4 Bath: Rating: dation: 2 - CONC BLOCK A 3QBth Rating:	22		- CONCRETE 1/2 Bath: 1
Type. A Bath: Rating: Sty Ht 1 Total:1 3/4 Bath: Rating: Units: 1 Total:1 3/4 Bath: Rating:			- CONC BLOCK A 30Bth
			Sty HE 1 - T S I UKY A bath: Units: 1 Total: 1 3/4 Bath:

47 RESERVOIR AVE	21-356-10	43 RESERVOIR AVE	21-356-9	54 YEAMANS ST	21-359-1A
	LUC: 101		LUC: 104		LUC: 340
TRAN THE THI		FORTUNA ROBERT		ALARCO DANIEL LEMUS	
47 RESERVOIR AVE		FERRARA LISA A		686 WASHINGTON ST	
REVERE, MA 02151		43 RESERVOIR AVE		Revere, MA 02151	
		REVERE, MA 02151			
18 VANE ST	21-356-59	300 BROADWAY	21-358-1	11 VANE ST	21-359-1B
	LUC: 104		LUC: 343		LUC: 105
RAGO NICHOLAS		CAPITOL MANAGEMENT LLC		GARZA ARTURO A	
FLETCHER PAULA		DICESARE VINCENT A MANAGER		GUERRA DEGARZA NORA	
18 VANE ST		105 GREAT POND DR		11 VANE ST	
REVERE, MA 02151		BOXFORD, MA 01921		REVERE, MA 02151	
12 VANE ST	21-356-60	300 BROADWAY	21-358-1A	62 YEAMANS ST	21-359-54
LANDAVERDE WILLIAM A	LUC: 101	UNIT #2 POST OFFICE PROFESSION	LUC: 343	ESPINOZA JENNY	LUC: 101
LEMUS ANAL		SIMEONE MARIANNE E TRUSTEE		OVANDO MENDEZ WALTER NOE	
12 VANE ST		105 GREAT POND DR		68 YEAMANS ST	
REVERE, MA 02151		BOXFORD, MA 01921		Revere, MA 02151	
6 VANE ST	21-356-61 LUC: 101	300 BROADWAY	21-358-1B LUC: 343	_	
MANCUSO JOHN		CAPITOL MANAGEMENT LLC			
MANCUSO ANNA M		DICESARE VINCENT A MANAGER			
2318 FOREST DR		300 BROADWAY			
INVERNESS, FL 34453		Revere, MA 02151			
2 VANEST	21-356-62	300 BROADWAY	21-358-1C		
······································	LUC: 104		LUC: 343		
VIVAR BAMNER LOPEZ		SIMEONE MARIANNE E			
2 VANE ST		105 GREAT POND DR			
REVERE, MA 02151		BOXFORD, MA 01921			
30 YEAMANS ST	21-356-63 LUC: 111	300 BROADWAY	21-358-1D LUC: 343		
SMITH STEVEN	200. 111	CAPITOL MANAGEMENT LLC	200. 343		
53 CLARENCE ST		DICESARE VINCENT A MANAGER			
EVERETT, MA 02149		1605 NORTH SHORE RD		TIC IS A TRUE & ATTE	Contraction lasers and
		Revere, MA 02151		C JATTHE RECORDS	
				SOR'S OFFICE O	
26 YEAMANS ST	21-356-64	YEAMANS ST	21-358-2	- CITY OF REVER	1. (1999. / 1999. (1999. / 1999. / 1999. 1999. ^{- 19}
SMITH STEVEN	LUC: 111	CITY OF REVERE	LUC: 930	Kan	
53 CLARENCE ST		C/O SUPT OF SCHOOLS		DATE Allel	to an information of the second s
EVERETT, MA 02149		101 SCHOOL ST		- 219 % 8 8 me - voor ander hander die die Gebeure geheren kanteer in soonweere een	N 1997 The Content of Company of Company of Company
		REVERE, MA 02151			
24 YEAMANS ST	21-356-65	40 FOSTER ST	21-358-22 LUC: 101		
VAN VALKENBERG NANCY	LUC: 105	40 FOSTER STREET, LLC	200. 101		
24 YEAMANS ST		43 FOSTER ST			
REVERE, MA 02151		REVERE, MA 02151			
33 RESERVOIR AVE	21-356-7	310 BROADWAY	21-358-23A		
*******	21-356-7 LUC: 104		21-358-23A LUC: 340	_	
MONROY ERICK		M & R UNITED REALTY TRUST		_	
MONROY ERICK 93 FALCON ST		M & R UNITED REALTY TRUST RIZZO PAUL D TRUSTEE		_	
MONROY ERICK		M & R UNITED REALTY TRUST RIZZO PAUL D TRUSTEE 19 FELLSMERE AVE		_	
MONROY ERICK 93 FALCON ST		M & R UNITED REALTY TRUST RIZZO PAUL D TRUSTEE			
MONROY ERICK 93 FALCON ST	LUC: 104 21-356-8	M & R UNITED REALTY TRUST RIZZO PAUL D TRUSTEE 19 FELLSMERE AVE	LUC: 340 21-358-3	_	
MONROY ERICK 93 FALCON ST EAST BOSTON, MA 02128	LUC: 104 21-356-8 LUC: 104	M & R UNITED REALTY TRUST RIZZO PAUL D TRUSTEE 19 FELLSMERE AVE WAKEFIELD, MA 01880	LUC: 340	_	
MONROY ERICK 93 FALCON ST EAST BOSTON, MA 02128 37 RESERVOIR AVE	LUC: 104 21-356-8 LUC: 104	M & R UNITED REALTY TRUST RIZZO PAUL D TRUSTEE 19 FELLSMERE AVE WAKEFIELD, MA 01880 65 YEAMANS ST	LUC: 340 21-358-3		
MONROY ERICK 93 FALCON ST EAST BOSTON, MA 02128 37 RESERVOIR AVE FERNANDES FREDERICIO ANTONI	LUC: 104 21-356-8 LUC: 104	M & R UNITED REALTY TRUST RIZZO PAUL D TRUSTEE 19 FELLSMERE AVE WAKEFIELD, MA 01880 65 YEAMANS ST CITY OF REVERE	LUC: 340 21-358-3		

8.a

Ashley Melnik

From:	fstringi@revere.org
Sent:	Tuesday, December 29, 2020 2:29 PM
To:	rodshomeimprovement@yahoo.com; Ashley Melnik; Louis Cavagnaro; Paul Cheever
Subject:	Application Review Comments

CITY OF REVERE APPLICATION REVIEW

City of Revere Site Plan Review Review Comments

From:	Frank Stringi
Date:	December 29, 2020
Application #:	SPR20-000223
Address:	54 YEAMANS ST
Description:	convert office space to an ice cream and smoothie vendor
Review Status:	Denied

Thank you for your recent permit application for convert office space to an ice cream and smoothie vendor. I have completed my initial review and my comments are listed below, you can view marked up plans on our <u>online</u> <u>portal</u>. Please note that you may receive additional comments from other city departments as your application is reviewed. You can follow the progress of your application by clicking on the link to the online portal above and signing into your account.

Community Development: Frank Stringi

This plan has been denied for the following reasons: The property is zoned General Residence (RB) and in accordance with Section 17.16.040 of the Revised Revere Zoning Ordinance, general retail sales and restaurant use or fast food/take out is not allowed within the RB District. In accordance with Section 17.40.020 and Section 17.40.030 of the Revised Revere Zoning Ordinance, the change of one nonconforming use (office) and nonconforming structure to another nonconforming use (ice cream shop) may only be allowed by special permit of the City Council only if it is determined that such change shall not be substantially more detrimental than the existing nonconforming use and structure to the neighborhood.

NOTE: If your application is marked "Resubmittal Required", you do not need to submit a new application. Log back into your account and edit either your Registration or Permit as requested in the comments.

Please do not reply to this automated email. All resubmittals should be done using our online portal at <u>www.citizenserve.com/revere</u> re-review. Furnishing the above requested information will help expedite the approval of your application.

Packet Pg. 59

 From:
 fstringi@revere.org

 Sent:
 12/16/2020 - 10:38 AM

 To:
 rodshomeimprovement@yahoo.com,amelnik@revere.org,lcavagnaro@revere.org

 CC:
 Subject:

 Subject:
 Application Review Comments

CITY OF REVERE APPLICATION REVIEW

City of Revere Site Plan Review Review Comments

From:	Frank Stringi
Date:	December 16, 2020
Application #:	SPR20-000223
Address:	54 YEAMANS ST
Description:	convert office space to an ice cream and smoothie vendor
Review Status:	Denied

Thank you for your recent permit application for convert office space to an ice cream and smoothie vendor. I have completed my initial review and my comments are listed below, you can view marked up plans on our <u>online portal</u>. Please note that you may receive additional comments from other city departments as your application is reviewed. You can follow the progress of your application by clicking on the link to the online portal above and signing into your account.

Community Development: Frank Stringi


• This plan has been denied for the following reasons: The property is zoned General Residence (RB) and in accordance with Section 17.16.040 of the Revised Revere Zoning Ordinance, general retail sales and restaurant use or fast food/take out is not allowed within the RB District.

special promit non confirming USE


NOTE: If your application is marked "Resubmittal Required", you do not need to submit a new application. Log back into your account and edit either your Registration or Permit as requested in the comments.

Please do not reply to this automated email. All resubmittals should be done using our online portal at <u>www.citizenserve.com/revere</u> re-review. Furnishing the above requested information will help expedite the approval of your application.





Packet Pg. 61



Vane St

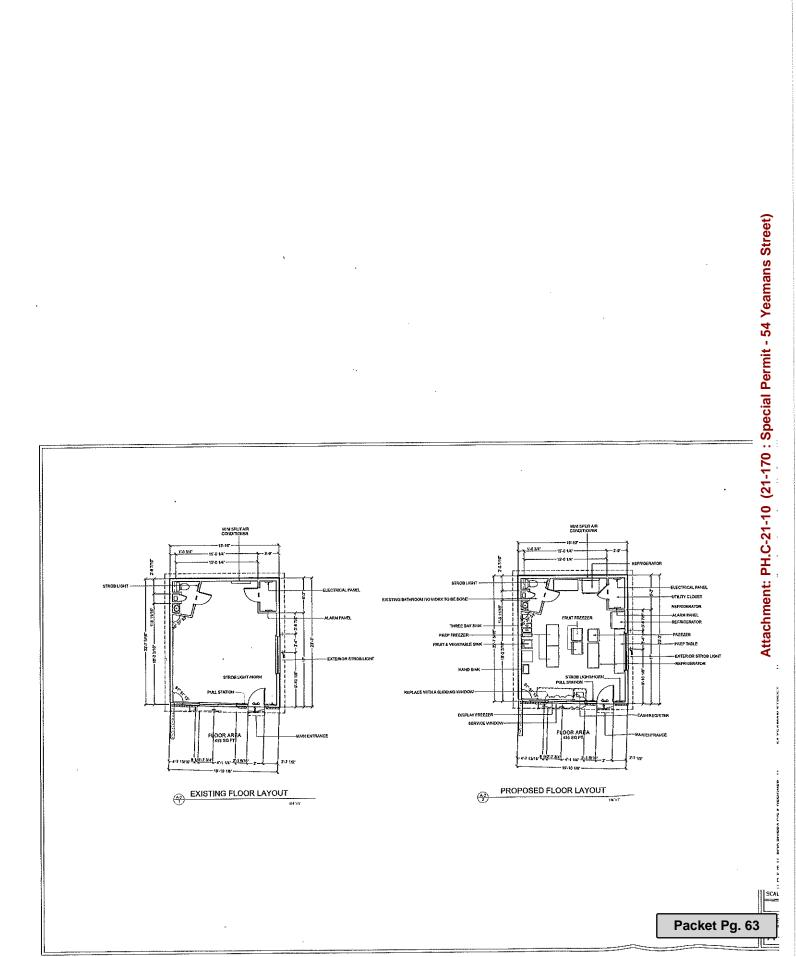
EXAMULATIES AND REFERENCEMENT INTE GREATER COMPARING TO SHILL FOLLY COMPANY WITH THE 2015 BC ALD ALL ACO TOY CORE RECONSTRUCTOR STORE AND ONE SHALL BE LEVEL TO SHIE CAN ON SHALE DATE OF LEVEL BECLAUXE STORMALES ON REPLACE SHIE SOLITY FOR ANY YORK AND WHAT RECLAUXE STORMALES ON REPLACE SHIE SOLITY FOR ANY YORK AND WHAT BECLAUXE STORMALES ON REPLACE SHIE SOLITY FOR ANY YORK AND WHAT BECLAUXE STORMALES ON REPLACE AND ON THE BECLAUXE STORMALES ON REPLACE AND ON THE BECLAUXE STORMALES ON REPLACE AND ON THE SHIELD AND SAVE SERVICE AND THE SHIELD AND SAVE SERVICE AND THE SHIELD AND SAVE SERVICE AND THE SERVICE AND THE SHIELD AND SAVE SERVICE AND THE SERVICE AND THE SHIELD AND THE SHIELD AND SAVE SERVICE AND THE SERVICE AND THE SERVICE AND THE SHIELD AND THE SERVICE AND VELY WITH THE 2015 IBC AND ALL ADD TROVAL 5 CONT THE C THE OF THE CO REAS INSTALL POCHSOCYAURATE FORM TYPE INSULATIONAT FLOOR AND PLATE UNES, OFSWINGS IN PLATES, CORNER STUD CAVITIES AND AROUND DOOR AND VANDO//ROWCH OPENING CAUTLES INSULATE WASTE UNES FOR SOLND CONTROL.

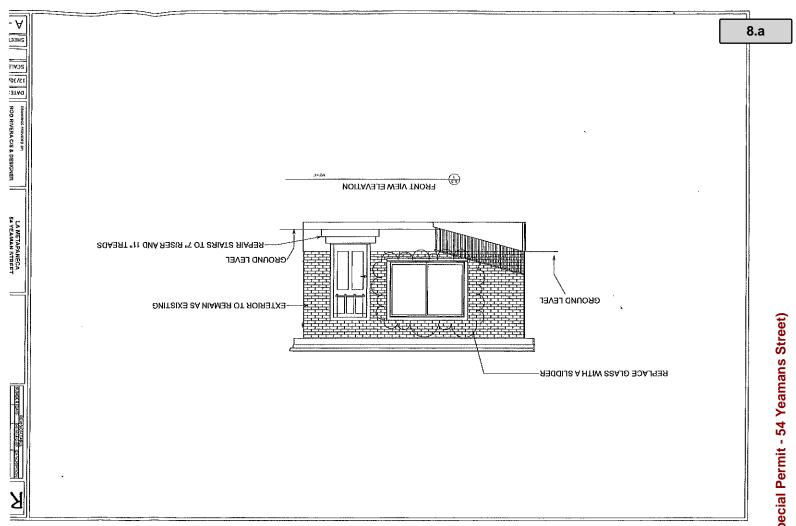
ALL RECESSED LIGHTS IN INSULATED CELLUIGS TO MAKE THE I C LAREL. ALL WORK FOR THIS RENOVATION MUST BE DONE ONCE ALL THE FERMITS HAS BEEN AFFRONED, ALL CONTRACTOR OF ALL TRADE MUST PULLALL PERMIT REQUIRED

GENERAL MOTES AND SPECIFICATIONS

Packet Pg. 62

SCAL





Attachment: PH.C-21-10 (21-170 : Special Permit - 54 Yeamans Street)

AN ORDINANCE FURTHER AMENDING THE REVISED ORDINANCES OF THE CITY OF REVERE RELATIVE TO TRANSIENT VENDOR LICENSES, DOOR-TO-SOLICITORS, AND CANVASSERS

<u>Section 1.</u> Chapter 5.12 Transient Vendors is hereby deleted in its entirety and inserted in place thereof the following new Chapter 5.13 Transient Vendors

Section 5.13.010 Definitions.

As used in this article, the following words and phrases shall have the meanings ascribed to them in this section:

- A. *Transient vendor* means any person who engages in a "temporary or transient business" selling goods, wares or merchandise, either in one locality or in traveling from place to place.
- B. *Temporary* or *transient business* means any exhibition and sale of goods, wares or merchandise which is carried on in any tent, booth, building or other structure, unless such place is open for business during usual business hours for a period of at least 12 consecutive months.

Section 5.13.020 Transient vendor licenses.

- A. Every transient vendor, before making any sale of goods, wares or merchandise in the city, shall apply to the city council for a license and shall accompany such application with a license fee of five hundred dollars as listed in Table I – Fee Schedule. Such application shall be filed with the city clerk.
- B. No license shall be granted under this section until the applicant has complied with the provisions of Chapter 101, Section 3 of the General Laws and has exhibited to the city clerk a license issued by the director of standards of the commonwealth.
- C. If, after review of said application, it appears that the applicant is a person of good repute as to morals and integrity and he or she is a person of responsibility and business acumen, the city council may authorize the city clerk to issue a city license to the applicant. Upon order of the city council and proof of payment of all license fees the city clerk shall issue the city license endorsed upon the state license "local license fees paid" and shall affix thereto his or her official signature and date of such endorsement.

Section 5.13.030 Expiration of license.

The city transient vendor license shall remain in force so long as the licensee shall continuously keep and expose for sale such stock of goods, wares and merchandise but not later than the first day of January following its date.

Section 5.13.040 Licenses for nonprofit organizations.

The city council may, under such conditions as they may deem proper, grant to any organization engaged in charitable work or to a post of any incorporated organization of veterans who served in the military or naval service of the United States in time of war or insurrection a special license authorizing it, for a particular time period to be stated in such license, and for a charitable purpose stated in such license, to conduct under their

control a temporary or transient business, provided that no person under 16 years of age shall be accredited as an agent of the license holder. The exercise of the license hereby provided for shall be subject to the provisions of all statutes, ordinances, rules and regulations not inconsistent herewith.

Section 5.13.050 Display of license.

Every transient vendor shall exhibit his or her state and city licenses when the same are demanded of him or her by a councillor or sealer or deputy sealer of weights and measures or member of the police department of the city.

Section 5.13.060 Additional city permits.

Should a license be issued pursuant to this article, the licensee shall be responsible for obtaining and maintaining any and all other relevant licenses, permits and seals, including, but not limited to, health department and fire department permits, and seals from the sealer of weights and measures.

Section 5.12.070 Revocation of license.

Any transient vendor license granted by the city council may be revoked by the city council for good cause after reasonable notice to the licensee and a hearing upon the grounds for revocation.

Section 5.13.070 Bond or insurance required.

No transient vendor shall sell goods, wares or merchandise in the city unless such transient vendor has posted a bond with, or has provided a certificate of liability insurance naming the city as an "additional insured" to, the city clerk in the amount of five thousand dollars, and has signed an agreement providing for indemnification of the city against any loss which may arise by way of any suit, action or proceeding against the city as a result of any act or failure to act on the part of such transient vendor while operating within the territorial limits of the city. This indemnification agreement shall be in a form approved by the city solicitor.

Section 5.13.080 Minimum age.

No person under 18 years of age shall receive a license as a transient vendor.

Section 5.13.090 Additional restrictions.

The terms of every transient vendor license issued pursuant to this article shall be subject to such further restrictions and regulations as the city council shall impose.

Section 5.13.100 Penalties.

Any transient vendor who violates any provision of this chapter shall be punishable in accordance with the provisions of Chapter 1.16 of the Revised Ordinances of the City of Revere by a fine of three hundred (\$300.00) dollars, or be subject to arrest as provided for by Chapter 101, Section 32 of the General Laws.

Section 5.13.110 Conflict with state license.

Nothing in this article shall be construed as conflicting with any license duly issued under the laws of the commonwealth.

<u>Section 2.</u> Title 5 of the Revised Ordinances of the City of Revere is hereby amended by inserting a new Chapter 5.12 Door-to-door Solicitors and Canvassers:

Chapter 5.12 Door-to-door solicitors and canvassers.

Section 5.12.010 Definitions.

The terms "soliciting" and "canvassing" means and includes any one or more of the following activities:

- A. Seeking to obtain the purchase, or the orders for the purchase, of goods, wares, merchandise, foodstuffs, services, of any kind of consideration whatever; or
- B. Seeking to obtain subscriptions to books, magazines, periodicals, newspapers, and every other type or kind of publication; or
- C. Seeking to obtain gifts or contributions of money, clothing or any other valuable thing for the support or benefit of, or seeking to gain membership in or volunteers for, any charitable or nonprofit association, organization, corporation or project.

The provisions of Sections <u>5.12.010</u> through <u>5.12.080</u> shall not apply to those who are operating validly as hawkers or peddlers or open air vendors, or to officers or employees of the city, county, state or federal government, or any subdivision thereof, when on official business, or to the city of Revere neighborhood youth and students who solicit for the shoveling of snow or cutting of lawns, or in connection with fundraising activities or city of Revere senior citizen fundraising activities, or to milkpersons, bakery persons, insurance agents, laundry persons, and ice, oil and coal dealers, nor shall it be construed to prevent route salespersons or other persons having established customers to whom they make periodic deliveries from calling upon such customers.

If any solicitor or canvasser is under the age of eighteen years and is selling goods or periodicals for a commercial purpose, the provisions of M.G.L. Chapter 101, Section 34 shall apply.

5.12.020 Registration required.

It is unlawful for any person to solicit or canvass, for him or herself or for another person, or organization, by foot, automobile or any other type of conveyance, from place to place, house to house or street to street, calling at residences without the previous consent of the occupant, without first having registered with the chief of police.

5.12.030 Application for certificate of registration.

- A. Application for a certificate of registration shall be made upon a form provided by the police department.
- B. An authorized representative of the sponsoring organization shall apply to the chief of police of his designee either personally, between the hours of nine a.m.

and two p.m. from Monday through Thursday excluding holidays, or by mail, and truthfully state in full the information requested on the application, to wit:

- 1. Name, address and telephone number of the sponsoring organization;
- 2. State and/or federal tax identification number or tax exempt number of the sponsoring organization;
- Name, residential address, telephone number, social security number and date of birth of each representative of sponsoring organization who will be soliciting or canvassing in the city;
- 4. Period of time for which the certificate is applied (i.e., the dates on which the soliciting or canvassing will take place);
- 5. Any convictions for a violation of a felony or crimes against the person under the laws of the commonwealth or any other state or federal law of the United States within five years of the application, by the sponsoring organization or any of its representatives who will be soliciting or canvassing in the city;
- 6. Signature of authorized representative of the sponsoring organization.
- C. A photograph or an acceptable copy of a photograph of each representative of the sponsoring organization who will be soliciting or canvassing in the city must be attached to the application.
- D. If the sponsoring organization is required by M.G.L.A. Chapter 68, Section 19, to register as a charitable organization with the commonwealth, a copy of said registration must be attached to the application.
- E. All statements made by the application upon the application or in connection therewith shall be under oath.
- F. No certificate of registration shall be issued to any person who has been convicted of the commission of a felony or crime against the person within five years of the date of the application; nor to any person whose certificate of registration issued hereunder has previously been revoked as provided herein.
- G. The chief of police shall cause to be kept in his office an accurate record of every application received and acted upon together with all other information and date pertaining thereto and all certificates of registration issued under the provisions of Sections <u>5.12.010</u> through <u>5.12.080</u>, and of denial of applications. Fully completed applications for certificates, shall be acted upon within three days of receipt. The original copy of the application shall be given to the applicant and a duplicate copy shall be retained on file in the office of the chief of police.
- H. When approved, each solicitor or canvasser shall be issued a certificate of registration and shall at all times while soliciting or canvassing in the city carry upon his/her person the registration certificate and the same shall be exhibited by such registrant whenever he or she is required to do so by any police officer or by any person solicited. The certificate of registration shall state the expiration date thereof.
- I. An administration fee of ten dollars shall be charged for each certificate of registration issued.

J. Soliciting and canvassing may be conducted Monday through Saturday between the hours of nine a.m. and eight p.m., and Sundays between the hours of twelve p.m. and six p.m., excluding major holidays on which retail stores and businesses (except for local convenience stores, restaurants and other food establishments) are closed.

5.12.040 Deceptive practices.

No solicitor or canvasser may use any plan, scheme or ruse which misrepresents the true status or mission of the person making the call in order to gain admission to a person's home, office or other establishment.

5.12.050 - Duty of solicitors and canvassers.

It shall be the duty of every solicitor and canvasser going onto any premises in the city to first examine whether there is a notice stating that no solicitors are welcome; if such notice is present then the solicitor or canvasser shall immediately and peacefully depart from the premises.

Any solicitor or canvasser who has gained entrance to any residence, whether invited or not, shall immediately and peacefully depart from the premises when requested to do so by the occupant.

5.12.060 - Revocation of certificate.

Any certificate of registration issued hereunder shall be revoked by the chief of police if the holder of the certificate is convicted of a violation of any of the provisions of Sections 5.12.010 through 5.12.080 or has made a false material statement in the application or otherwise becomes disqualified for the issuance of a certificate of registration under the terms of said sections. Immediately upon such revocation, written notice thereof shall be given by the chief of police to the holder of the certificate in person or by certified United States mail addressed to his or her residence or organization address set forth in the application.

Immediately upon the giving of such notice the certificate of registration shall become void.

5.12.070 - Solicitation of donations upon the public ways.*

No person, individually or on behalf of any organization, shall at any time, solicit donations of any kind from any operator or occupant of a motor vehicle upon the public way.

5.12.080 - Penalty for violations.

Any violation of the provisions of this title shall be punishable in accordance with the provisions of <u>Title 1</u>, <u>Chapter 1.16</u> of the Revised Ordinances of the city of Revere by a fine of three hundred dollars.

9.a

<u>Section 3.</u> Table I – Fee Schedule of the Revised Ordinances of the City of Revere is hereby amended deleting the words, "Section 5.12.020 of this revision, is two thousand dollars" and inserting in place thereof, "Chapter 5.13.020, is five hundred dollars".

Section 4. This ordinance shall take effect on January 1, 2021.

Public Notice City of Revere

Notice is hereby given that the Revere City Council will conduct a public hearing via remote participation on Monday evening, March 22, 2021 at 6:00 p.m. relative to the following proposed amendment to the Revised Ordinances of the City of Revere:

AN ORDINANCE FURTHER AMENDING THE REVISED ORDINANCES OF THE CITY OF REVERE RELATIVE TO RODENT CONTROL.

<u>Section 1.</u> Section 8.04.080 Rodent Control of the Revised Ordinances of the City of Revere is hereby amended by deleting Sub-Section C in its entirety and inserting in place thereof the following new Sub-Section C:

C. Any agreement made between the city of Revere and any contractor shall include provisions for baiting under the following schedule:

- i. Twenty-one days before the start of, through the duration of, and twenty-one days after the completion of, or at the discretion of the health agent, any construction, renovation, development, demolition or conversion projects of buildings. Failure to do so will be punishable by a fine of two hundred fifty dollars per day, per contractor.
- ii. Twenty-one days before the start of, through the duration of, and twenty-one days after the completion of, or at the discretion of the health agent, any project which requires the opening of public roadways by the City of Revere or its agents, including, but not limited to, public works projects, infrastructure projects and utility projects. Failure to do so will be punishable by a fine of two hundred fifty dollars per day, per contractor.
- iii. Bait traps shall be placed and spaced at an appropriate distance according to industry standards for all projects requiring them in accordance with this section.

In accordance with an Executive Order issued on March 12, 2020 by Governor Baker, the public hearing as advertised will be held remotely. Remote participation instructions will be published on the City Council agenda at least 48 hours in advance on <u>www.revere.org/calendar</u> in accordance with the Open Meeting Law. Alternatively, commentary on this public hearing may be submitted in writing to <u>amelnik@revere.org</u> or by mail to Office of the City Clerk, Revere City Hall, 281 Broadway, Revere, MA 02151.

Attest: Ashley E. Melnik City Clerk

Revere Advocate 03/12/2021 Send invoice to: amelnik@revere.org



City of Revere Chief Financial Officer/City Auditor 281 Broadway Revere, MA 02151 Tel: (781) 286-8131

Richard Viscay Chief Financial Officer/City Auditor

June 10, 2021

The Honorable Revere City Council Anthony Zambuto, City Council President Revere City Hall 281 Broadway Revere, MA 02151

RE: Capital Improvement Stabilization Fund Appropriation

Dear Council President Zambuto,

Now that budget season is upon us, the administration will be presenting to the City Council various requests for appropriations for FY2022. An important part of the budgetary process is the City's Capital Improvement Plan and FY2022 Capital Improvement Budget. Please find attached summary documents for the General Fund and Water/Sewer Enterprise Fund Capital Improvement Plans for FY2021-FY2025.

As part of this plan, the administration respectfully requests appropriations from the Capital Improvement Stabilization Fund to fund the following "pay-as-you-go" items as listed below:

- Mayor New Mobile City Hall Vehicle
- Police Vehicle:
- Police Equipment:
- Fire Vehicle:
- Fire Equipment
- Fire Maintenance
- DPW Vehicles
- DPW/Planning/Comm. Develop. Equipment
- DPW Equipment
- DPW Maintenance
- Parks/Recreation Maintenance

- \$ 55,000 (replacement of current van)
- \$ 65,000 (one police patrol vehicle)
- \$ 100,000 (replacement of outdated equipment)
- \$ 70,000 (replacement of admin. vehicle)
- \$ 200,000 (replacement of radios, firefighting gear and equipment)
- \$ 25,000 (maintenance of citywide fire alarms)
- \$ 50,000 (one DPW vehicle with plow)
- \$ 50,000 (park renovations/matching funds)
- \$ 50,000 (repairs/replacement of playground equipment Citywide)
- \$ 50,000 (maintenance/removal of trees Citywide)
- \$ 85,000 (maintenance/repairs @ St. Mary's fields 3 total)

These important capital expenditures represent items from the City's Capital Improvement Plan that can be addressed using available funds in the Capital Improvement Stabilization Fund. Please let me know if you have any questions on this request. I will be available to discuss this request and the City's Capital Improvement Plan at the June 21st meeting of the Committee of Ways and Means.

edards. Best a Richard Viscay Chief Finance Officer/City Auditor/Budget Director Cc: Brian Arrigo, Mayor

Brian Arrigo, Mayor Kim Hanton, Chief of Staff Assunta Newton, Assistant Budget Director



City of Revere Chief Financial Officer/City Auditor

281 Broadway Revere, MA 02151 Tel: (781) 286-8131

Richard Viscay CFO/City Auditor

		MEMORANDUM		
To: From: Cc:	Richard V Assunta N	Newton, Assistant Budget Director		
Date: RE:	June 10, 1			
KE:	verincan	on of Available Funds for Authorization and Transfer		
The att	ached requ	est asks that funds be transferred as follows:		
	FROM:	Capital Improvement Stabilization Fund (84111-596000) Available Balance: \$1,110,697	\$800,000	
	TO:	Mayor – New Mobile City Hall Vehicle (011218-580021) Original Certification: \$ 0.00	\$55,000	
		Police – Vehicle (012108-587100) Original Certification: \$ 0.00	\$65,000	
		Police - Equipment (012108-587100) Original Certification: \$ 0.00	\$100,000	
		Fire – Vehicle (012208-587100) Original Certification: \$ 0.00	\$70,000	
		Fire - Equipment (012208-587200) Original Certification: \$ 0.00	\$200,000	
		Fire – Maintenance Fire Alarms (012202-521000) Original Certification: \$ 25,000.00	\$25,000	
		DPW - Vehicles (014208-587100) Original Certification: \$ 0.00	\$50,000	
		DPW/Planning – Equipment (014238-587300) Original Certification: \$ 0.00	\$50,000	
		DPW – Equipment (014238-587300) Original Certification: \$ 25,000.00	\$50,000	
		DPW – Maintenance (41011-523800) Original Certification: \$ 0.00	\$50,000	
		Parks/ Recreation - Maintenance (016508-580021) Original Certification: \$ 0.00	\$85,000	

Based on the amount available as of June 10, 2021, there are sufficient funds to support such a transfer.
Account verified by
Reviewed by
For Audit Use Only:

CO#_____DATE___

12.a

	Five Year Capital Improvement Plan - General Fund	
	I F	
	nerë	
	Ger	
	1	-
-	lan	
ere	It F	
rev	nei	
10	vel	
Uity of Kevere	oro	
3	Iml	
	tal	
	api	
	rc	
	Yea	
	ve	
	Ĩ	

Fi	Fiscal Years 2021 - 2025	121 - 2025						
	Actual	PROPOSED FUNDING	Requested	Redu	Requested	Requested	Re	Requested
CAPITAL REQUEST	FY 2021	SOURCE	FY 2022	FY 2	FY 2023	FY 2024	-	FY 2025
Vehicle/Equipment Acquisition (Including I.T.)								
Mavor - New Mobile City Hall Vehicle	0	CIP Stab Fund	\$ 55.000					
I.T Replacement of Technology Systems (Citywide - non school)) \$ 75,000	ARPA Funds		-	75,000 \$	75,000	s	75,000
I.T Infrastructure		ARPA Funds	\$ 100,000	\$	100,000 \$	100,000	ф	100,000
Police · Equipment (cruisers)) \$ 50,000	CIP Stab Fund	\$ 65,000	\$	130,000 \$	135,000	s	140,000
Police - Equipment ~ Mobile Radio Replacement	it \$ 42,000	CIP Stab Fund	\$ 75,000	0 \$	75,000 \$		ю	75,000
Police - Equipment ~ Electric Control Devices (ECD's) & Firearms Replacement/Upgrades		CIP Stab Fund	\$ 25,000	\$	25,000 \$	25,000	ь	25,000
Fire - Equipment ~ Mobile Radio Replacement	tt \$ 58,000	Grant - UASI	\$ 50,000	\$	50,000 \$		ø	50,000
Fire - Equipment ~ All Band Portable Radio Replacement for Command Staff	ff	CIP Stab Fund	\$ 75,000	\$ 0	75,000 \$		-	75,000
Fire - Equipment ~ Apparatus Mobile Radio Replacement	ıt	CIP Stab Fund		в	25,000 \$	25,000	ь	25,000
Fire Department - Administrative Vehicles	S	CIP Stab Fund	\$ 70,000	0				
Fire Department - Operations Vehicle	0	CIP Stab Fund		в	50,000			
Fire - Equipment ~ Building Improvements/Door Access Control		Grant - UASI	\$ 50,000	0				
Fire Department - Equipment ~ Turnout Gear/Fire Protection Equipment	Ş	CIP Stab Fund		\$	_		_	75,000
Fire Department - Equipment ~ Hoses/Nozzles/Firefighting Equipment	tt \$ 50,000	CIP Stab Fund		-	50,000 \$	50,000	-	50,000
Fire Department - Equipment ~ Fire Alarm Repairs - Citywide	Ø	CIP Stab Fund		\$	25,000 \$		в	25,000
Fire Department - High Water Rescue Vehicle	ø	Grant - UASI	\$ 175,000	0				
Fire Department - Pumper ~ Engine 3 - replacement	tt \$ 750,000	Bonding						
Fire Department - Pumper ~ Engine 5 - replacement	tt \$ 750,000	Bonding						
Fire Department-Ladder 1 replacement	It	Bonding		\$	1,500,000			
Parking Department - Vehicles	s	CIP Stab Fund						
Parking Department - Vehicles	s \$ 30,000	Revolving Fund	\$ 35,000	\$ 0	35,000 \$	40,000	в	40,000
Parking Department - Expanded Parking Meter Program	E	Revolving Fund	\$ 50,000	0				
DPW/Parking - Equipment - Street Signage (Residential Parking/Street Sweeping)	150,000	CIP Stab Fund						
DPW - Equipment - Street Signage (ADA compliant street signs - citywide)	e) \$ 50,000	CIP Stab Fund						
DPW - Vehicles (4x4 Silverado with plow)	/) \$ 50,000	CIP Stab Fund	\$ 50,000	\$ 0	55,000 \$	55,000	ф	60,000
DPW - Vehicles (4x4 Silverado with compressor/generator)	r) \$ 85,000	Bonding						
DPW - International Dump Truck with Plow (4 wheel drive)	e) \$ 450,000	Bonding		Ś	450,000 \$	235,000	ь	235,000
DPW - Street Sweeper Replacement	nt \$ 280,000	Bonding			\$	300,000	_	
DPW - Backhoe Replacement	It	Bonding	\$ 125,000	0				
DPW - Loader Replacement	It	Bonding		s	225,000			
							_	
Subtotal: Equipment Acquisition \$	n \$ 3,020,000		\$ 1,225,000	s	3,020,000 \$	1,340,000	s	1,050,000

_
Z
Ĕ
I
R
000
PPROP
ΑP
Q
5
Ē
ō
ZATION F
N
BIL
<
ST
F
Ψ
Ē
8
IPR
ž
A
Ē
AP
0
90
Ŗ
6 (21-206 : CAPITAL IM
90
205
12
10_122(
ò
21
20
nt:
me
Ч
tta
∢

	riscal rears 2021 - 2023	CZU2 - 121				
CAPITAL REQUEST	Actual FY 2021	PROPOSED FUNDING SOURCE	Requested FY 2022	Requested FY 2023	Requested FY 2024	Requested FY 2025
Parks and Open Space						
Planning - Northern Strand (Revere - Lead Community) \$	13,800,000	Grant				
Schools/DPW/Parks & Recreation - High School Turf Field Replacement Schools/DPW/Parks & Recreation - High School Turf Field Lighting		TBD		\$ 400,000 \$ 250,000	0.0	
_		22.				
-	50,000	CIP Stab Fund		ŝ	ся I	<i>с</i> , е
DPW - Open Space - Tree Planting and Removal \$		CIP Stab Fund	\$ 50,000	ю е	-	_
		CIP Stap Fund		A 6	0 4	0 0
UPCU - POCKET PAIK RENOVATIONS		CUBG FUNAS		+	A	0
Parks & Recreation - Field Maintenance/Repairs @ St. Mary's Fields (3 total)		CIP Stab Fund	\$ 85,000			
Parks & Recreation - Ball Field Maintenance Equipment		Special Revenue Grant	\$ 40,000	6		
Parks & Recreation - Health and Welness Facility		TBD	\$ 350,000	0 \$ 450,000	00 \$ 450,000	
	1			4	ŧ	6
Subtotal: Parks and Open Space	13,900,000		\$ 100,000	1,325,000	0 \$ 0/9,000	000,622 ¢
Public Buildings and Facilities						
Folice - Building Maintenance/Upgrades/Repairs	000'09	CIP Stab Fund				
Palice - Building Maintenance/Upgraues/Repairs		Cir Stab Fulid Snarial Pay - Bldn Panaire	\$ 50 DDC	_	¥	¥
Fire - Building Maintenance/Dpgraces/Nepairs		Special Rev - Bldg Repairs	\$ 20,000 \$	÷ 4	-	\$ 50,000
Fire - Point of Pines Fire Station - Feasability Study		Bonding		•	•	
Fire - Point of Pines Fire Station \$	9,250,000	Bonding				
Schools - New Generators - High School. Beachmont & Lincoln Schools \$	285.000	School Dept				
-		School Dept				
-		Grant				
Schools - Lincoln Air Conditioning 5 School - New Hinh School / Feasshilltv/	2,000,000	Bonding				
	4,4	Rimion				
School/MSBA - Beachmont School Bollers (Uity Share @ 23% of \$1.5m estimate) \$ School/MSBA - Poochmont School Boilore (MSBA School @ 77% of \$4.5m octimate)	60,000	Bonding MCDA Crowt	\$ 350,000 \$			
School/MSRA - Lincoln School Windows (City Share @ 23% of \$3.0 m estimate)	60 000	Bonding				
-		MSBA Grant	2			
School - New Hinh School (Construction - City Share @ \$300m estimate)		Bondine/MCRA				\$ 75,000,000
School - New High School (Construction - City Share @ \$300m estimate)		MSBA Grant				\$ 225,000,000
School - New Vocational High School (Revere pro rata share)		Operating Budget (Assessment)		\$ 366,850	50 \$ 360,907	\$
Citv/School - Renovations - McKinley School		ESSER Grants	\$ 6 000 000			
City/School - Renovations - McKinley School		Renirnose of Ronds				
City/School - Renovations - McKinley School		Bonding (Auth/Unissued)	\$ 2,500,000	0		
	1 400 000	Bonding				
DCR - Facility \$		Bonding				
		Bonding				

	Five Year Capital Fise	City of Revere ital Improvement Plan - Fiscal Years 2021 - 2025	City of Revere Capital Improvement Plan - General Fund Fiscal Years 2021 - 2025	pun-				
CAPITAL REQUEST		Actual FY 2021	PROPOSED FUNDING SOURCE	Requested FY 2022	Requested FY 2023		Requested FY 2024	Requested FY 2025
		STATE AND AND AND						Street Street Street
Roadways and Sidewalks								
	Planning - Street Repairs (pavement management) \$	\$ 700,000	Free Cash					
DPW - Street and Sidewa	DPW - Street and Sidewalk Repairs (smaller 311/DPW repairs)	\$ 300,000	Free Cash					
	Complete Streets	\$ 100,000	CIP Stab Fund					
DPW - Street and Sidewalk Repairs (pavement management & 311/small repairs)	ment management & 311/small repairs)		Bonding	\$ 5,000,000				
DPW - Full Dep	DPW - Full Depth Repavement Program - Chapter 90	\$ 800,000	Special Rev - Chap 90	\$ 800,000	\$ 800,000	ь	800,000	\$ 800,000
Planning - Street Repairs (Trans	Planning - Street Repairs (Transportation Network Infrastructure Fund)	\$ 100,000	Special Rev - Trans Network	\$ 25,000	\$ 75,	75,000 \$	125,000	\$ 125,000
Planning - Roadway Improvement Advanced Planning Grant	t Advanced Planning Grant (Rt 1/Rt 99)	\$ 425,000	Grant					
Plannin	Planning - Street Light Replacement Program	\$	Grant					
Planning -	Planning - Roadways (Massworks - Ocean Ave)	\$ 2,000,000	Grant					
Planning - Tr	Planning - Traffic Lights Improvements - Broadway \$	\$ 1,700,000	Grant					
	Subtotal: Roadways and Sidewalks \$	\$ 6,425,000		\$ 5,825,000	\$ 875,000	\$ 000	925,000	\$ 925,000
Total - Gene	Total - General Fund Capital Expenditures \$ 72,855,000	\$ 72,855,000		\$ 22,150,000 \$ 5,686,850 \$ 3,400,907 \$ 303,389,032	\$ 5,686,8	50 \$ 3,4	706,00	\$ 303,389,03



City of Revere Chief Financial Officer/City Auditor 281 Broadway Revere, MA 02151 Tel: (781) 286-8131

Richard Viscay Chief Financial Officer/City Auditor

June 10, 2021

The Honorable Revere City Council Anthony Zambuto, City Council President Revere City Hall 281 Broadway Revere, MA 02151

RE: Water/Sewer Retained Earnings Appropriation

Dear Council President Zambuto,

Now that budget season is upon us, the administration will be presenting to the City Council various requests for appropriations for FY2022. An important part of the budgetary process is the City's Capital Improvement Plan and FY2022 Capital Improvement Budget. Please find attached summary documents for the General Fund and Water/Sewer Enterprise Fund Capital Improvement Plans for FY2021-FY2025.

As part of this plan, the administration respectfully requests appropriations from the certified Water/Sewer Retained Earnings to fund the following "pay-as-you-go" items as listed below:

- Water/Sewer Vehicle
- Water/Sewer Infrastructure:
- Water/Sewer Infrastructure:
- Water/Sewer Infrastructure:

- \$ 50,000 (new crew cab pickup)
- \$ 100,000 (program management infrastructure)
- \$ 115,000 (Point of Pines drain station pump #2)
- \$ 150,000 (drainage improvement)

These important capital expenditures represent items from the City's Water and Sewer Capital Improvement Plan that can be addressed using available certified retained earnings from the Water and Sewer Enterprise Fund. I will be available to discuss at the June 21st meeting of the Committee of Ways and Means.

Best regards,

Richard Viscay Chief Finance Officer/City Auditor/Budget Director

Cc: Brian Arrigo, Mayor Kim Hanton, Chief of Staff Don Ciaramella, Chief of Infrastructure/DPW Assunta Newton, Assistant Budget Director



City of Revere Chief Financial Officer/City Auditor

281 Broadway Revere, MA 02151 Tel: (781) 286-8131

Richard Viscay CFO/City Auditor

	MEMORANDUM		
To:	Mayor Brian Arrigo		
From:	Richard Viscay		
Cc:	Assunta Newton, Assistant Budget Director		
Date:	June 10, 2021		
RE:	Verification of Available Funds for Authorization and Transfer		
3			
The at	tached request asks that funds be transferred as follows:		
	FROM: Water/Sewer Enterprise Free Cash (604309-596000)	\$415,000	
	FROM: Water/Sewer Enterprise Free Cash $(004309-370000)$	\$ +13,000	

	Available Balance: \$557,001	
TO:	Water/ Sewer - Vehicle (604308-587100)	\$50,000
	Original Certification: \$ 0.00	
	Water/ Sewer - Infrastructure (604308-580000)	\$100,000
	Original Certification: \$ 0.00	
	Water/ Sewer - Infrastructure (604308-587300)	\$115,000
	Original Certification: \$ 0.00	
	Water/ Sewer - Infrastructure (604308-580000)	\$150,000
	Original Certification: \$ 0.00	

Based on the amount available as of June 10, 2021, there are sufficient funds to support such a transfer.

Account verified by Reviewed by_

For Audit Use Only:

CO#_____ DATE_____ ENTRIES MADE BY_____

13.a

Attachment: 20210610_121944 (21-207 : WATER/SEWER RETAINED EARNING APPROPRIATIO	(NC
0210610_121944(21-207:WATER/SEWER RETAINED EARNING APPROPF	4
0210610_121944 (21-207 : WATER/SEWER RETAINED EARNING A	ROPR
0210610_121944 (21-207 : WATER/SEWER RETAINED EARN	APPF
0210610_121944 (21-207 : WATER/SEWER RETAINED EARN	DNII
0210610_121944 (21-207 : WATER/SEWER RETAINED	ARN.
0210610_121944(21-207:WATER/SEW	_
0210610_121944(21-207:WATER/SEW	ETAI
0210610_121944(21-207:WATER/SEW	R R
0210610_121944 (21-207 : WA'	SEWE
0210610_121944 (21-207 : WA'	FER/S
021061	.WA
021061	21-207
021061	21944 (
02106	10_1
Attachment: 20	12106 ⁻
Attachme	ent: 20
	Attachm€

		Contraction of the second seco				ALL AND AL
CAPITAL REQUEST	FY2021	SOURCE	FY2022	FY2023	FY2024	FY2025
Water/Sewer Vehicle & Equipment Acquisition						
GapVax Excavator	\$ 550,000.00	Bonding - SRF Funds Pataland Earninge				
_		Retained Earnings	\$ 50,000.00	\$ 50,000.00	\$ 52,000.00	\$ 54,000.00
id-Steer Loader & Trailer	\$ 55,000.00	Retained Earnings				
Une I on Chevy Chassis - Sander & Water Meter Van S		Retained Farnings				\$ 40,000.00
_		Retained Earnings				
Hot Box		Retained Earnings				
Case Backhoe	2000000	Ketained Earnings				
Subtotal: Vehicle & Equipment Acquisition	\$ 1,205,000.00		\$ 50,000.00	\$ 630,000.00	\$ 52,000.00	\$ 94,000.00
Mator Infrastructure						
Hydrant and Gate Replacement Citywide	\$ 250,000.00	ARPA Funding	\$ 250,000.00	\$ 250,000.00	\$ 250,000.00	\$ 250,000.00
Ellerton/York/Beverly St.		MWRA LWSAP Program	\$ 1,110,000.00			
		Bonding		50	AG	
Vvater Main Replacement - LIVVsdP elicible projects		MWRA LWSAP Program		\$ 531,500.00	\$ 531,500.00	o vo
Subtotal: Water Infrastructure	\$ 828,500.00		\$ 5,360,000.00	\$ 4,781,500.00	\$ 4,281,500.00	\$ 4,281,500.00
Course Inferenceures & Starm Water Management				and the statement of		
Mahstar Street Outfall		Inflow/Infiltration Fund				
-		Inflow/Infiltration Fund				
		In House - WSD				
_	\$ 591,000.00	Inflow/Infiltration Fund				
-		Bonding - SKF Funds				
Phase 11 Construction - I/I, IDDE, Pump Station and Drainage 3		Bonding - SRF Funds				
-		Bonding - SRF Funds				
Phase 12 Construction - I/I, IDDE, Pump Station and Drainage		Bonding - SRF Funds	\$ 5,500,000.00			
Phase 13 Investigations - I/I, IDDE, Pump Station and Drainage		Bonding - SRF Funds				
Phase 13 Contstruction: - In, IDDE, Fultip Station and Drainage		Ronding - SRF Funds		S 1 000 000 00		
Phase 14 Construction - I/I. IDDE. Pump Station and Drainage		Bonding - SRF Funds			-	
Phase 15 Investigations - I/I, IDDE, Pump Station and Drainage		Bonding - SRF Funds			\$ 1,000,000.00	
Phase 15 Construction - I/I, IDDE, Pump Station and Drainage		Bonding - SRF Funds				\$ 3,000,000.00
Program Management - Sewer Infrastructure/Storm Water Mgmt		Detained Camine		200,000,000 S	 300,000.00 100,000,00 	
Trogram management - Jewei minastructure/Jewei mymm. MWRA: Inflow/Infiltration Program - Phase 8 & 9		MWRA I/I Program	\$ 2.175.000.00	>	,	
MWRA: Inflow/Infiltration Program - Phase 10		MWRA I/I Program		\$ 1,253,000.00		
MWRA: Inflow/Inflitration Program - Phase 11		MWRA I/I Program			\$ 1,670,000.00	
MWRA: Inflow/Inflitration Program - Phase 12		MWRA I/I Program				\$ 1'p/n/nnn
Saroent Street/Trifone Brook Infrastructure Improvements - Design		Bonding - SRF Funds	\$ 465.000.00			
Sargent Street/Trifone Brook Infrastructure Improvements - Construction		Bonding		\$ 5,000,000.00		
-	\$ 75,000.00	Inflow/Infiltration Fund				
Sherman St./Griswald Park Infrastructure Improvements - Construction		Bonding		\$ 950,000.00		
		Bonding - SRF Funds	22,000.00	\$ 350 000 00		
Hastinor St/Martin St Headwall & Drainane Immovements - Construction		Boliaing Retained Farnings	\$ 150 000 00			
Hastings StyMartin St Headwall & Drainage Improvement - Construction		Bonding		\$ 1,500,000.00		
Ward 1 & 5 Drainage Improvements - Design		Retained Earnings		\$ 500,000.00		
Ward 1 & 5 Drainage Improvements - Construction		Bonding			5,000,000.00 5,000,000.00	
Taft & Wilson Area Storm Ceptor Installation - Lesign Taft & Wilson Area Storm Centur Installation - Construction		Renained Earnings Ronding				\$ 500,000.00
		Retained Earnings			\$ 450,000.00	
Malden Street Draninage Infrastructure Improvements - Construction		Bonding				\$ 4,500,000.00
Subtotal: Sewer Infrastructure & Storm Water Management	\$ 10,452,000.00		\$ 10,540,000.00	\$ 14,153,000.00	\$ 11,770,000.00	\$ 10,270,000.00
					and the second se	
Crand Total: Mater/Course Canital Improvement Disn						



CITY OF REVERE

Brian M. Arrigo Mayor

June 10, 2021

The Honorable City Council Revere City Hall 281 Broadway Revere, MA 02151

Dear Members of the Honorable City Council,

I write in support of the attached amendment to the City's Short-Term Rental ordinance. These amendments were recommended by the City Council previously, and I believe they will offer the highest benefit to our residents, neighborhoods, and small businesses.

Regards,

Brian M. Arrigo Mayor

14.a

I. AN ORDINANCE FURTHER AMENDING TITLE 8 OF THE ORDINANCES OF THE CITY OF REVERE

SECTION 1. Tile 8, Chapter 8.06, Sections 010 - 080, "An Ordinance Establishing Regulations for Short-Term Rentals," is hereby repealed by inserting in place thereof the following new amended chapter and sections:

Title 8, Chapter 8.09 – Short-term rental

8.09.010 – Summary and purpose.

Short-term rental for rental parties of no more than six renters shall be permitted in the city of Revere at a residential property that is owned by and contains the Primary Residence of the Operator as defined herein, for up to six months in a calendar year, properly registered in accordance with the provisions herein. This Chapter provides the process for the regulation, legal operation, and registration of certain Short-term rentals in the city of Revere, to protect the safety of renters and residents, ensure that the primary use remains residential, and ensure that Short-term rentals will not be a detriment to the character and livability of the surrounding residential neighborhood.

8.09.015 Exclusions.

- A. The provisions of this ordinance do not apply to the accommodation, for a fee, of a bedroom or attached apartment contained within and accessible through the Operator's Primary Residence Unit and is not accessed exclusively through a separate entry.
- B. The provisions of this ordinance do not apply to any month-to-month tenancy atwill agreement between a landlord and a tenant.
- C. The provisions of this ordinance do not alter or nullify any municipal ordinance governing the construction, alteration, conversion, use, and regulation of a lodging house, rooming house, or boardinghouse.

8.09.020 – Definitions.

- A. Condominium Building: A building or structure containing individually owned units created and existing in compliance with M.G.L. ch. 183A.
- B. Dwelling: A building or place of residence, classified for residential use.
- C. Operator: The owner of the Residential Unit that the owner seeks to offer as a Short-term Rental. Only one owner may be registered as an Operator on the Short-term Rental Registry for a Residential Unit.
- D. Owner-adjacent Unit: In a residential dwelling containing four or fewer residential units, each of them owned or partially owned by the Operator, and one

of them being the Operator's primary residence, an Owner-adjacent unit is any residential unit in the dwelling other than the Operator's primary residence unit.

- E. Owner-adjacent condominium unit: In a condominium building or Association that includes the Operator's primary residence unit, any unit also owned in whole or in part by the Operator other than the Operator's primary residence unit.
- F. Primary Residence Unit: A Residential Unit that is the primary residence of the Operator, and is not located within a dwelling with other Residential Units, e.g. a single-family residential dwelling.
- G. Residential Unit: A dwelling unit within a dwelling that is classified as residential use and that contains at least one bedroom or sleeping area. For purposes of this Chapter, a Residential Unit shall not include any units in a hotel, motel, licensed rooming house or lodging house or licensed bed and breakfast.
- H. Short-term Rental: The rental for a fee of a Residential Unit, reserved in advance, for periodic residential occupancy for a single rental period of fewer than thirty (30) days and not exceeding in any case a cumulative total of six (6) months of rental within a calendar year.
- I. Short-term Rental Unit: A Residential Unit that is offered, advertised, or otherwise used for Short-term Rental.
- J. Short-term Rental Enforcement Office: The department designated by the Mayor authorized to implement, oversee, and enforce the provisions of this Chapter and any other statutes, regulations, and ordinances relating to premises within the city of Revere that are advertised, listed, or used as Short-term Rental.
- K. Short-term Rental Enforcement Officer: Any individual authorized by the Short-term Rental Enforcement Office to enforce the provisions of this Chapter.
- L. Short-term Rental Registry: A database maintained by the Short-term Rental Enforcement Office that shall record and preserve information about Operators who are permitted to offer Residential Units as Short-term Rental. The Shortterm Rental Registry shall be maintained by the Short-term Rental Enforcement Office. A property not listed in the Short-term Rental Registry is prohibited from being offered for Short-term Rental.

8.09.030 – Applicability and limitations.

- A. Short-term Rental shall be permitted as follows:
 - 1. An Owner-adjacent Unit in an owner-occupied Condominium building. In any case where an Operator uses more than one Owner-adjacent condominium unit for Short-term rental, each such Owner-adjacent

condominium unit shall be registered separately and charged a separate fee in accordance with this Chapter. An owner-adjacent condominium unit must be rented as an entire unit at any one time to one rental party of no more than six unrelated persons comprising Short-term renters exclusive of children under 12 years of age, and the division within the unit of separate bedrooms for separate rental parties is prohibited.

- 2. An Owner-adjacent Unit in an Owner-occupied dwelling containing four or fewer residential units. In any case where an Operator uses more than one such Owner-adjacent unit for Short-term rental, each such Owneradjacent unit shall be registered separately and charged a separate fee in accordance with this Chapter. An owner-adjacent unit must be rented as an entire unit at any one time to one rental party of no more than six unrelated persons comprising Short-term renters exclusive of children under 12 years of age, and the division within the unit of separate bedrooms for separate rental parties is prohibited.
- 3. A Primary Residence Unit. A Primary Residence Unit offered for Shortterm Rental must be rented as a whole unit at any one time to one party of no more than six unrelated persons comprising Short-term renters exclusive of children under 12 years of age, and the division within the unit of separate bedroom for separate rental parties is prohibited.
- B. Short-term Rental occupancy shall be limited to two persons per bedroom, excluding children under the age of 12 related to, or the legal ward of either bedroom occupant.
- C. The registration of a Short-term Rental unit shall expire in the event ownership of the unit or the property containing the unit is transferred. A new owner of such property shall be responsible to complete a new registration process as described in section 8.09.040.
- D. The number of individual bedrooms made available for Short-term Rental within an Owner-adjacent Unit and Primary Residence Unit shall not be greater than the number of lawful bedrooms in the dwelling unit.
- E. No Short-term Rental may be used for the purpose of a commercial meeting and commercial use of a Short-term Rental unit is prohibited.
- F. Sublet or sub-rental of a Short-term Rental Unit or a room or space therein is prohibited. The Renter of a Short-term Rental cannot sublet rooms or spaces in their units as Short-term Rentals or in any other manner.
- G. Hourly rentals are prohibited.

8.09.040 – Procedure to register short-term rentals.

Before any property is offered or advertised for Short-term Rental, the Operator shall:

- A. Register the property with the Short-term Rental Enforcement Office on a form provided by the Office. The application shall require:
 - 1. The Operator's full name and address, and a telephone number (land and/or mobile) that is available 24 hours per day to renters, the Short-term Rental Enforcement Office, and public safety authorities.
 - 2. The name, address, and telephone number (land and/or mobile) of an individual other than the Operator who shall be available in the event the Operator is unavailable, and who shall be capable to respond as soon as may be necessary to any issue or emergency that arises during a Short-term Rental.
 - 3. An accurate description of the area of the property that is available for Short-term Rental, e.g., one bedroom apartment on second floor, e.g., single family home at specified address).
 - 4. Documentation that the property in question is not the subject of any municipal liens and that all taxes and fees owed to the city of Revere and to the Commonwealth of Massachusetts relating to the property are paid up to date.
 - 5. M.G.L. ch. 62C, § 67 Certificate of Registration from the Commonwealth of Massachusetts' Department of Revenue for Short-term Rental as required per M.G.L. ch. 64G, § 6.
 - 6. Proof, in the form of a valid insurance binder, of liability insurance with liability limits in an amount no less than \$250,000 per incident and coverage for Short-term Rental use.

7. Provide the online/URL address listing(s) the Short-term Rental.

- B. Pay the annual fee of \$200.00 per Short-term Rental unit in addition to any fees as required in accordance with section 08.09.070 of this Chapter.
- C. Request the Short-term Rental Office to conduct an inspection, which shall be completed within 21 days of date the completed application is submitted and the associated fee is paid.

- 1. In the event a unit is approved for Short-term Rental after an inspection, the Short-term Rental Enforcement Office shall issue a Certificate of Inspection to the Applicant/Operator and the Unit shall be listed in the Registry for a period that shall expire on December 31 of the year the Certificate is issued.
- 2. In the event a Short-term Rental unit is not approved after inspection, the Applicant/Owner may cure any issue that prevented approval and request a re-inspection at no additional fee.
- 3. In the event any further inspection is necessary after an initial reinspection, a fee of \$50 shall be required for each further Inspection.
- D. No property shall be included in the Short-term Rental Registry until the requirements of subsections A C inclusive are completed and a Certificate of Inspection is issued.

8.09.050 – Requirements to operate a short-term rental.

- A. A Short-term Rental unit shall be registered in accordance with 8.09.040 of this Chapter to be lawful in the city of Revere.
- B. All online listings/postings shall contain/display the city of Revere's registration number for the Short-term Rental.
- C. Residential Owner-adjacent and Primary Residence Units offered for Short-term Rental shall comply with, and shall not be in violation of, all standards and regulations promulgated by the Short-term Rental Enforcement Office and the Revere Fire Department's Office of Fire Prevention, including but not limited to, all relevant, zoning, building, sanitary, fire, and health and safety laws, regulations, and ordinances.
- D. The Operator of a Short-term Rental shall keep and maintain for a period of three years an accurate record of the names and dates of rental for each Short-term Rental and make such record available upon request from a Short-term Rental Enforcement Officer.
- E. All Short-term Rentals shall be subject to annual inspections by the Short-term Rental Enforcement Office and the Revere Fire Department's Office of Fire Prevention.
- F. Every Operator of a Short-term Rental shall provide to every Short-term Rental party a document containing the following information:
 - 1. Instructions for disposal of waste that complies with the City's recycling and trash programs.
 - 2. An emergency exit diagram for all bedrooms.

- 3. Contact information for the Short-term Rental Operator, or when the Operator is not present, the contact information for a locally available contact designated to respond to all emergencies and problems that may arise during the rental period, whether from renters, neighbors, or municipal authorities.
- 4. A clear and direct instruction that Short-term renters shall not disturb the peace or cause to disturb the quite enjoyment in the neighborhood or in any way interfere with the quality of life of the community by noise or other disturbances in accordance with, but not limited to, R.R.O. 9.08.010 et seq.
- G. A poster measuring no less than 11" wide and 14" high containing the information described in Paragraph E, 1-4, above, shall be posted in a conspicuous place in every Short-term Rental Unit.
- H. A sign measuring no less than 8.5" wide and 11" high illustrating the emergency exit shall be posted in each bedroom.

8.09.060 – Ineligible residential units.

The following Residential Units are not eligible to be offered as Short-term Rentals:

- A. Residential Units that do not meet the definition of either an Owner-adjacent Unit, or a Primary Residence Unit.
- B. Residential Units designated as below market rate or income-restricted, that are subject to affordability covenants, or that are otherwise subject to housing or rental assistance under local, state, or federal law.
- C. Residential Units subject to any requirement of local, state, or federal law, or rule or regulation promulgated by a condominium association, or homeowner association, which prohibits the leasing or subleasing of the unit or use of the unit as a Short-term Rental.
- D. Residential Units that are the subject of three (3) or more findings of violations of this Chapter within a one-year period, or three (3) or more violations of any municipal ordinance or state law or code relating to health, safety, sanitary conditions, including, but not limited to, excessive noise, improper disposal of trash, disorderly conduct, or other similar conduct within a one-year period.
- E. Residential Units previously rented to a Section 8 Certificate holder or that were previously subject to any affordability covenants, unless one year has expired since the expiration of the Section 8 tenancy or affordability restriction.

F. Any Residential Unit for which the Operator is delinquent in the payment of any local taxes, fees, assessments, betterments, or municipal charges of any kind.

8.09.070 – Local excise tax and community impact fee.

A Residential Unit subject to the provisions of this Chapter shall pay all excise tax and community impact fees on Short-term Rentals as approved by the City Council pursuant to Sections 3A and 3D of Chapter 64G of the Massachusetts General Laws.

8.09.080 – Enforcement and penalties.

- A. Any person who (i) offers a unit as a Short-term Rental where such unit is not an eligible Residential Unit, (ii) offers an eligible Residential Unit as a Short-term Rental without registering such Short-term Rental Unit with the Short-term Rental Enforcement Office, or (iii) offers an eligible Residential Unit as a Short-term Rental while the unit's registration on the Short-term Rental Registry is suspended, shall be fined \$300.00 per violation per day. Each day's failure to comply with a notice of violation or any other Order shall constitute a separate violation. In addition to fines described in this section, the City may seek an injunction from a court of competent jurisdiction to enjoin the offering, advertising, or use of the unit as a Short-term Rental.
- B. The provisions of this Chapter shall be enforced in accordance with R.R.O. Chapter 1.12, Article II, or Article III, which includes the provisions of M.G.L. ch. 40U, or by seeking to restrain a violation by a court-ordered injunction.